Heritage at **Risk**



East of England Register 2022

Contents

The Register	
Criteria	III
Key statistics	VI
Key to the entries	VII
Entries on the Register by local planning authority	IX
Bedford (UA)	I
Cambridgeshire	2
Cambridge	2
East Cambridgeshire	2
Fenland	4 5
Huntingdonshire South Cambridgeshire	5
Central Bedfordshire (UA)	, 10
Essex	13
Braintree	13
Brentwood	13
Chelmsford	14
Colchester	15
Epping Forest	16
Harlow	18
Maldon Tan drine	18
Tendring Uttlesford	19 22
	24
Essex (off)	
Hertfordshire	24
Broxbourne	24
Dacorum East Hertfordshire	24 25
North Hertfordshire	25
St Albans	29
Stevenage	29
Three Rivers	29
Watford	29
Welwyn Hatfield	30
Luton (UA)	30
Norfolk	31
Breckland	31
Broadland	36
Great Yarmouth	37
King's Lynn and West Norfolk	40
Norfolk Broads (NP)	44
North Norfolk	45
Norwich South Norfolk	48 50

Peterborough, City of (UA)	53
Southend-on-Sea (UA)	57
Suffolk	57
Babergh	57
West Suffolk	58
Mid Suffolk	60
East Suffolk	64
Thurrock (UA)	69

THE REGISTER

The Heritage at Risk Register includes historic buildings and sites that are at risk of loss through neglect, decay or development, or are vulnerable to becoming so. It includes all types of designated heritage assets, including Conservation Areas, which are designated and assessed by Local Planning Authorities.

The aim of the Register is to focus attention on those places in greatest need. Historic England, in partnership with others, is able to help tackle heritage at risk. We work with owners, friends groups, developers and other stakeholders to find imaginative solutions for historic places and sites at risk across England.

More information about our role, the advice and funding available, and useful <u>publications</u> and <u>guidance</u> is available on our <u>website</u>.

Criteria for inclusion on the Register

RISK ASSESSMENTS

Heritage assets included on the Register are assessed according to the nature of the site. The risk assessment methodologies outlined below are based on factors which can threaten the different types of heritage assets and lead to them becoming at risk.

BUILDINGS AND STRUCTURES

To be considered for inclusion on the Register, buildings or structures must be listed on the National Heritage List for England; and in secular (non-worship) use. And either:

- a grade I or II* listed building, or
- a grade II listed building in London, or
- a structural scheduled monument with upstanding remains.

Buildings or structures are assessed on the basis of condition and, where applicable, occupancy (or use) reflecting the fact that a building which is occupied is generally less vulnerable than one that is not.

Occupancy (or use) is assessed as 'vacant', 'partoccupied', 'occupied', 'not applicable', or occasionally, 'unknown'. Many structures fall into the 'not applicable' category, for example: ruins, walls, gates, headstones or boundary stones.

Condition is assessed as 'very bad', 'poor', 'fair' or 'good'. The condition of buildings or structures on the Register is typically very bad or poor, but can be fair or, very occasionally, good. This reflects the fact that some buildings or structures are vulnerable because they are empty, underused or face redundancy without a new use to secure their future. A few buildings remain on the Register in good condition whilst solutions are being implemented as a reminder of the need for monitoring, and to ensure that repair and re-use are seen through to completion.

Buildings or structures are removed from the Register when they are fully repaired/consolidated, and their future secured either through occupation and use, or through the adoption of appropriate management.

PLACES OF WORSHIP

To be considered for inclusion on the Register, places of worship must be listed grade I, grade II* or grade II on the National Heritage List for England and be used as a public place of worship at least six times a year.

The method used to assess whether a place of worship is at risk is essentially the same as that used to assess other historic buildings or structures (as outlined above), with one important difference: the criterion as to whether a building is occupied is not used as by their nature, places of worship are in use. Places of worship will be assessed as at risk and added to the Register if their condition is assessed to be very bad or poor.

It is often the case that only part of a church building, e.g. the tower or one of the aisles, is in very bad or poor condition, and it then becomes a matter of professional judgement whether this puts the whole building at risk. Usually if a major or a very significant element of a church is considered to be at risk then the judgement is made that the whole building is at risk and it is included in the Register.

Once on the Register, places of worship can move through the condition categories (e.g. from very bad to poor, to fair, even to good) as repairs are implemented and the condition improves, until they are fully repaired and can be removed from the Register. This means that there are some places of worship in good condition on the Register but with outstanding issues still to be resolved at the time when they were assessed.

ARCHAEOLOGY

To be considered for inclusion on the Register, archaeological sites must be designated as scheduled monuments on the National Heritage List for England.

Archaeology assessments cover scheduled earthworks and buried archaeology.

The risk assessment is based on their condition and vulnerability, the trend in their condition, and their likely future vulnerability. A site's condition is expressed in terms of the scale and severity of adverse effects on it, ranging from 'extensive significant problems' to 'minor localised problems'. The trend will also be recorded as 'improving', 'stable', 'declining' or 'unknown'.

Archaeological entries are removed from the Register once sufficient progress has been made to address the identified issues, and a significant reduction in the level of risk has been demonstrated.

PARKS AND GARDENS

To be considered for inclusion on the Register, parks and gardens must be designated as grade I, grade II* or grade II on the National Heritage List for England. Parks and gardens are assessed in terms of their condition and vulnerability, the trend in their condition, and their likely future vulnerability. Steps being taken by owners to address problems are also taken into consideration.

Parks and gardens assessed as being at risk are typically affected by development and neglect. They have frequently been altered by development or are faced with major change. The original function of these landscapes has often changed and divided ownership leads to the loss of their cohesive historic design.

Park and garden entries are removed from the Register once steps have been taken to address issues and positive progress is being made.

BATTLEFIELDS

To be considered for inclusion on the Register, battlefields must be included on the National Heritage List for England. Battlefields deemed to be at risk of loss of cultural significance are included on the Register.

Each battlefield is assessed against four key criteria:

• Landscape readability – is it possible to understand the context of the battle?

- Landscape features are hedgerows, walls and trees which had a significant impact on the battle still in place?
- Archaeological integrity is the archaeology of the battle being disturbed?
- Ambiance are activities such as development having a negative impact on the setting of the site?

Current condition, future vulnerability and trend are all taken into account.

Battlefields are removed from the Register either when damaging activities cease/are managed, or when threats recede due to effective planning.

WRECK SITES

To be considered for inclusion on the Register, wrecks must be designated as protected wreck sites on the National Heritage List for England.

Wreck sites are assessed based on their condition and vulnerability, the trend in their condition, and their likely future vulnerability.

Wrecks are considered to be at risk if there is a significant likelihood of loss or further loss of historical, archaeological or artistic significance from it within the foreseeable future.

Wrecks are vulnerable to both environmental and human impacts. Risks that contribute to inclusion on the Register range from unauthorised access to erosion and fishing damage. The monitoring process ensures that the significance of the site is identified and maintained.

Wrecks are removed from the Register once an appropriate management and monitoring regime is operational.

CONSERVATION AREAS

Once a year Historic England asks every local authority in England to consider the state of its conservation areas and fill in (and update as appropriate) risk assessment questionnaires for those that cause concern or are believed to no longer be at risk.

Conservation areas that are deteriorating or are in very bad or poor condition and not expected to change significantly in the next three years are defined as being at risk.

Categories for condition, vulnerability and trend are included for each conservation area on the Heritage at Risk Register. The approach taken to assess conservation areas at risk has been refined since the first survey in 2008/2009. Conservation areas identified as at risk in 2009 but not reassessed since using the revised methodology are included on the Register but with limited information.

Conservation area entries are removed from the Register once issues have been identified, plans put in place to address them, and positive progress is being made.

THE EFFECT OF COVID-19 ON THE COLLECTION AND COLLATION OF THE STATISTICS USED FOR THE 2022 REGISTERS

Since early 2020, the Covid-19 pandemic has impacted on data collection and collation for both our staff and our local authority colleagues. As there was less disruption during the 2022 reporting year, we have been able to carry out more on-site checks of entries on, additions to and removals from the Register. Where this hasn't been possible deskbased assessments and updates have been carried out.

Key Heritage at Risk Statistics for the East of England 2022

BUILDINGS AND STRUCTURES

- Of the 22,516 grade I and II* listed buildings (excluding places of worship) in England, 756 (3.4%) are on the Register. Of the 3,430 listed secular buildings in the East of England 77 (2.2%) are on the Register.
- In addition to this, of the 1,763 scheduled monuments in the East of England, 39 (2.2%) are on the Register assessed as structural scheduled monuments (i.e. using the buildings or structures methodology).
- 7 building or structure entries (including structural scheduled monuments) have been removed from the previous East of England Register (2021) for positive reasons and 10 have been added.

PLACES OF WORSHIP

- Of the 14,792 listed places of worship in England, 919 (6.2%) are on the Register. Of the 2,337 listed places of worship in the East of England 110 (4.7%), are on the Register.
- 20 places of worship entries have been removed from the previous East of England Register (2021) for positive reasons and 7 have been added.

ARCHAEOLOGY

- Of the 19,933 scheduled monuments in England, 1,961 (9.8%) are on the Register assessed as archaeology. Of the 1,763 scheduled monuments in the East of England, 102 (5.8%) are on the Register assessed as archaeology.
- 12 archaeology entries have been removed from the previous East of England Register (2021) for positive reasons, and 3 have been added.

PARKS AND GARDENS

• Of the 1,699 registered parks and gardens in England 104 (6.1%) are on the Register. Of the 223 registered parks and gardens in the East of England, 10 (4.5%) are on the Register.

• No park and garden entries have been removed for positive reasons and none have been added to the previous East of England Register (2021).

BATTLEFIELDS

• Of the 47 registered battlefields in England, 3 (6.4%) are on the Register. The one registered battlefield in the East of England is not on the Register.

WRECK SITES

• Of the 54 protected wreck sites around England's coast, 4 (7.4%) are on the Register. Of the 4 on the Register, one is in the East of England region in the Thames Estuary.

CONSERVATION AREAS

- There are 490 conservation areas on the Register across England. Of these, 51 are in the East of England.
- No conservation areas have been removed for positive reasons and 2 have been added to the previous East of England Register (2021).

HISTORIC ENGLAND FUNDING

- £1.08 million in grant was spent on 28 entries (including conservation areas) on the East of England Register during 2021/22.
- In addition, £0.43 million of Covid-19 pandemic recovery funding was spent on 3 entries.

Risk assessments of heritage assets are based on the nature of the site. Buildings and structures include structural scheduled monuments and listed buildings (excluding listed places of worship); archaeology assessments include earthworks and buried archaeology. Please note that some sites may have more than one entry under different risk assessment methodologies, for example if a site has more than one listing for its different elements or if it consists of both buried and structural remains.

2022 HAR data as at 11am 11 July 2022 2021 HAR data as at 12am 19 July 2021

Key to the entries

The Register includes the following risk assessment types:

- Building or structure (for grade I and II* listed Buildings, grade II listed buildings in London and structural scheduled monuments)
- Place of worship (for grade I, II* and II listed buildings)
- Archaeology (for scheduled monuments earthworks and buried archaeology)
- Park and garden (for Registered parks and gardens)
- Battlefield (for Registered battlefields)
- Wreck site (for Protected wreck sites)
- Conservation area (for conservation areas)

(Please note not all assessment types appear in each of the regional registers.)

ORDER OF ENTRIES

Please refer to the 'Contents' page to see the order that the Planning Authorities are presented in.

Please note that Unitary Authorities are ordered under their own names and may not appear in the same section as the other planning authorities in their ceremonial (or former) county.

Sites that straddle more than one local planning authority are included under the lead authority.

Within each planning authority, entries are grouped by risk assessment type in the following order:

- Buildings or structures
- Places of worship
- Archaeology
- Parks and gardens
- Battlefields
- Wreck sites
- Conservation areas

Within each risk assessment type, entries are ordered alphabetically by parish, locality and street/site name (except for conservation areas and protected wreck sites which are ordered by site name only).

DESIGNATION/LISTING

The principal designation/listing type is noted for each entry:

- Listed Building (LB) grade I, II* or II
- Scheduled Monument (SM)
- Registered Park and Garden (RPG) grade I, II*
 or II
- Registered Battlefield (RB)
- Protected Wreck Site (PWS)
- Conservation Area (CA)

Any other listing types that also apply to the site are also noted (e.g. location within a World Heritage Site (WHS); where a LB or SM is sited within a CA or RPG; or where a CA contains many LBs or SMs).

If an entry is dual designated on the National Heritage List for England (i.e. it is both a listed building and a scheduled monument) the two designations will be joined with an 'and' (e.g. 'Scheduled Monument and Listed Building grade I').

The National Heritage List Entry Number is included for all entries (except conservation areas). If a site has dual list entries, all relevant List Entry Numbers are noted.

CONDITION

For buildings (including places of worship), condition is graded as: 'very bad', 'poor', 'fair' and 'good'.

For sites that cover areas (scheduled monuments – archaeology assessments, parks and gardens, battlefields and wreck sites) one overall condition category is recorded. The category may relate only to the part of the site or monument that is at risk and not the whole site:

- extensive significant problems
- generally unsatisfactory with major localised problems
- generally satisfactory but with significant localised problems
- generally satisfactory but with minor localised problems
- optimal
- unknown (noted for a number of scheduled monuments that are below-ground and where their condition cannot be established)

For conservation areas, condition is categorised as: 'very bad', 'poor', 'fair' and 'optimal'.

If a site has suffered from heritage crime it is noted in the summary. Heritage crime is defined as any offence which harms the heritage asset or its setting and includes arson, graffiti, lead theft and vandalism.

OCCUPANCY/USE

For buildings (excluding places of worship) that can be occupied or have a use, the main vulnerability is vacancy or under-use.

Occupancy (or use) is noted as follows:

- vacant (or not in use)
- part occupied (part in use)
- occupied (in use)
- unknown
- not applicable (for structural scheduled monuments)

VULNERABILITY

Principal vulnerability is noted for archaeology assessments and may relate only to the part of the site that is at risk:

- animal burrowing
- arable ploughing
- coastal erosion
- collapse
- deterioration in need of management
- scrub/tree growth
- visitor erosion

For parks and gardens, battlefields, wreck sites and conservation areas, vulnerability is noted as 'high', 'medium' or 'low'.

PRIORITY CATEGORY

Priority for action is assessed on a scale of A to F, where 'A' is the highest priority for a site which is deteriorating rapidly with no solution to secure its future, and 'F' is the lowest priority.

For buildings and structures and places of worship the following priority categories are used as an indication of trend and as a means of prioritising action:

- A Immediate risk of further rapid deterioration or loss of fabric; no solution agreed
- B Immediate risk of further rapid deterioration or loss of fabric; solution agreed but not yet implemented
- C Slow decay; no solution agreed
- D Slow decay; solution agreed but not yet implemented
- E Under repair or in fair to good repair, but no user identified; or under threat of vacancy with no obvious new user (applicable only to buildings capable of beneficial use)
- F Repair scheme in progress and (where applicable) end use or user identified; or functionally redundant buildings with new use agreed but not yet implemented

For battlefields and wreck sites the following priority categories are used as a means of prioritising action:

- A No action/strategy identified or agreed (where trend is declining or unknown)
- B Action/strategy agreed but not yet implemented (where trend is declining or unknown)
- C No action/strategy identified or agreed (where trend is stable or improving)
- D Action/strategy agreed but not yet implemented (where trend is stable or improving)
- E Monitoring as appropriate (any trend)
- F Action implemented/strategy underway/scheme in progress (any trend)

The priority category for the previous year for the entry is given in brackets, otherwise 'New entry' is noted.

'New entry – re-assessed' indicates an existing site on the Register that has been re-assessed using a different risk assessment methodology and is included on this year's Register under the new assessment type.

TREND

Trend for archaeology entries, parks and gardens, battlefields and wreck sites may relate only to the part of the site that is at risk and is categorised as:

- declining
- stable
- improving
- unknown

For conservation areas trend is categorised as:

- deteriorating
- deteriorating significantly
- no significant change
- improving
- improving significantly
- unknown

OWNERSHIP

A principal ownership category is given for each entry, and if sites are in divided ownership, a 'multiple' ownership category is noted.

CONTACT

This is the member of the Historic England local team who acts as a first point of contact for the case, and to whom enquiries should be addressed.

For conservation areas, the contact is the conservation/planning officer at the relevant local planning authority (indicated by 'LPA').

- CA Conservation Area
- HE Historic England
- NLHF National Lottery Heritage Fund
- LB Listed Building
- LPA Local Planning Authority
- NP National Park
- PWS Protected Wreck Site
- RB Registered Battlefield
- RPG Registered Park and Garden
- SM Scheduled Monument
- UA Unitary Authority
- WHS World Heritage Site

Entries on the Register by local planning authority

Local planning authority	Building and structure entries	Place of worship entries	Archaeology entries	Park and garden entries	Battlefield entries	Wreck site entries	Conservation area entries
BEDFORD (UA)		1	1	1	1		
Bedford (UA)	0	3	5	0	0	0	I
CAMBRIDGESHIRE							
Cambridge	I	I	0	0	0	0	0
East Cambridgeshire	0	I	6	0	0	0	1
Fenland	0	I	5	0	0	0	5
Huntingdonshire	1	8	0	0	0	0	0
South Cambridgeshire	I	4	13	0	0	0	5
CENTRAL BEDFORDSHIRE	(UA)			-			
Central Bedfordshire (UA)	1	7	3		0	0	0
ESSEX				-			
Braintree	1	0	1	0	0	0	2
Brentwood	2	I	0	I	0	0	0
Chelmsford	0	2	0		0	0	I
Colchester	4	1	3	0	0	0	I
Epping Forest	4	1	2	0	0	0	4
Harlow	0	0	I	0	0	0	0
Maldon	3	0	I	0	0	0	2
Rochford	0	0	0	0	0	0	0
Tendring	8	I	3	0	0	0	5
Uttlesford	3	2	2	I	0	0	0
ESSEX (OFF)		1		1			
Essex (off)	0	0	0	0	0	I	0
HERTFORDSHIRE		1	1	1			
Broxbourne	0	0	2	0	0	0	2
Dacorum	1	0	0			0	0
East Hertfordshire	3	0	3		0	0	0
East Hertfordshire / Epping Forest [†]	0		0		0	0	0
North Hertfordshire	5	4	2	0	0	0	0
St Albans	I	0	0	0	0	0	0
Stevenage	0	0	0	0	0	0	3
Three Rivers	1	0	0	0	0	0	0
Watford	I	0	0	0	0	0	0
Welwyn Hatfield	3	0	0	0	0	0	0
LUTON (UA)							
Luton (UA)	0	0	0	0	0	0	3
NORFOLK	·				·		
Breckland	11	13	3	0	0	0	2
Broadland	2		0	0	0	0	0
Great Yarmouth	4	7	I	0	0	0	3
King's Lynn and West Norfolk	5	16	3	0	0	0	I
Norfolk Broads (NP)	I	0	0	0	0	0	1
North Norfolk	5	6	3	I	0	0	2
Norwich	8	0	I	0	0	0	1
South Norfolk	2	9	5	0	0	0	0
PETERBOROUGH, CITY OF	(UA)			1			
Peterborough, City of (UA) LINCOLNSHIRE	4	6	15	0	0	0	0
Peterborough, City of (UA) / South Kesteven [†]	0	0	I	0	0	0	0
SOUTHEND-ON-SEA (UA)		·		·			
Southend-on-Sea (UA)	1	0	0	0	0	0	
SUFFOLK				1			
Babergh		0	3	0	0	0	0

Building and structure entries	Place of worship entries	Archaeology entries	Park and garden entries	Battlefield entries	Wreck site entries	Conservation area entries
4	2	6	0	0	0	3
0	0	0	0	0	0	C
11	5	1		0	0	C
11	7	7	I	0	0	I
2	0	I	I	0	0	I
116	110	102	10	0	I	51
	structure entries 4 0 11 11 11 2	structure entries worship entries 4 2 0 0 11 5 11 7	structure entriesworship entriesentries42600011511177201	structure entriesworship entriesentriesgarden entries4260000011511117712011	structure entriesworship entriesentriesgarden entriesentries426000000011511011771020110	structure entries worship entries entries garden entries entries entries 4 2 6 0 0 0 0 0 0 0 0 0 11 5 1 1 0 0 2 0 1 1 0 0

Sites that cross local planning authority boundaries

BEDFORD (UA)							
	SITE NAME:	Church of St Martin, Clapham Road, Bedford	style. A large urb	y JA Chatwin of Birmingham, in Gothic an church of yellow brick with red brick			
A AND IL	DESIGNATION:	Listed Place of Worship grade II, CA	arcades; shallow	ppings to gable. Four bay nave and transepts; Lady Chapel; polygonal apse ry. North vestry and ancillary rooms;			
A Doment	CONDITION:	Poor	church hall to so	uth. Crack stitch repairs for the North			
	PRIORITY CATEGORY:	С (В)	aisle, transepts, c February 2021. R	hancel and Lady Chapel completed in Repairs still required to the vestry.			
	OWNER TYPE:	Religious organisation	, , , , , , , , , , , , , , , , , , , ,				
	LIST ENTRY NUMBER:	1390539	Contact: Kate Ma	archant 01223 582773			
© Historic England							
	SITE NAME:	Church St Mary the Virgin, Church Road, Keysoe, Bolnhurst and Keysoe	aisle and south p and spire C15. St	of church dates from C12 with the north orch added in C14. North chapel, tower cone is falling from the tower, possible			
10	DESIGNATION:	Listed Place of Worship grade I		ity. Lengthy inspection and 'first aid' on n 2018 led to a substantial amount of			
E III mains	CONDITION:	Poor	loose render and	a dangerous gargoyle head was removed			
	PRIORITY CATEGORY:	B (B)	repairs carried or	rapet. Investigations and emergency ut to the tower and spire but some urgen			
	OWNER TYPE:	Religious organisation	work remains. Q reappraised.	IR due 2022. Condition and options to b			
	LIST ENTRY NUMBER:	1114778		archant 01223 582773			
© Historic England			Contact Rate in				
	SITE NAME:	Parish Church of St Denys, Church Road, Church End, Colmworth	Parish church early C15. Chancel of cobblestone but coursed freestone everywhere else. Chancel, north v nave, south porch and west tower with broach spire dominates the surrounding countryside. Nave roof covering failed comprehensively and to be replaced w temporary roof covering. Roof covering requires urge replacement to protect late medieval carvings which a				
	DESIGNATION:	Listed Place of Worship grade I					
	CONDITION:	Very bad					
	PRIORITY CATEGORY:	A (A)	part of mediaeval support structure. Parapets slend				
	OWNER TYPE:	Religious organisation	loose especially c elsewhere. Vestr	on north and east elevations but maybe y roof leaks. Parish reviewing funding			
	LIST ENTRY NUMBER:	4867	sources.	,			
© Historic England			Contact: Kate Ma	archant 01223 582773			
SITE NAME:	Manor Farm Iron	Age univallate hillfort and medieva	I moated enclosur	e, Bolnhurst and Keysoe			
DESIGNATION:	Scheduled Monur	nent, LB grade II	LIST ENTRY NUMBER:	1012066			
CONDITION:	Extensive significa	nt problems	TREND:	Declining			
PRINCIPAL VULNERABILITY:	Arable ploughing		NEW ENTRY?:	No			
OWNER TYPE:	Private		CONTACT:	David Kenny 01223 582760			
SITE NAME:	Settlement site n	orth of Chapel End Farm, Cardingt	on				
DESIGNATION:	Scheduled Monument		LIST ENTRY NUMBER:	1005390			
CONDITION:	Extensive significant problems		TREND:	Declining			
PRINCIPAL VULNERABILITY:	Arable ploughing		NEW ENTRY?:	No			
OWNER TYPE:	Private		CONTACT:	David Kenny 01223 582760			
SITE NAME:	Yarl's Wood her	mitage and moated site., Milton Err	nest				
		make and moated sites I litter LI					
DESIGNATION:	Scheduled Monur	-	LIST ENTRY NUMBER:	1012057			

DESIGNATION:	Scheduled Monument	LIST ENTRY NUMBER:	1012057
CONDITION:	Generally unsatisfactory with major localised problems	TREND:	Declining
PRINCIPAL VULNERABILITY:	Scrub/tree growth	NEW ENTRY?:	No
OWNER TYPE:	Private	CONTACT:	Slawek Utrata 01223 582725

PRIORITY CATEGORIES

Immediate risk of further rapid deterioration or loss of fabric; no А

- B Immediate risk of further rapid deterioration or loss of fabric; solution agreed.
 C Slow decay; no solution agreed.

 D Slow decay; solution agreed but F not yet implemented.
 E Under repair or in fair to good repair, but no user identified; or under threat of vacancy with no obvious new user (applicable only to buildings capable of beneficial use) use).

Repair scheme in progress and (where applicable) end use or user identified; or functionally redundant buildings with new use agreed but not yet implemented.

NOTE Last year's priority category is shown in brackets (otherwise, New Entry is noted).

- Conservation Area Listed Building Local Planning Authority National Park Registered Park and Garden Scheduled Monument
- CA Conservation Area LB Listed Building LPA Local Planning Authon NP National Park RPG Registered Park and 0 SM Scheduled Monumen UA Unitary Authority WHS World Heritage Site

HERITAGE AT RISK 2022 / EAST OF ENGLAND / BEDFORD (UA) / CAMBRIDGE / EAST CAMBRIDGESHIRE

SITE NAME:	Bury Hill Camp: a motte and bailey castle with th	ree fishponds, Thurle	eigh
DESIGNATION:	Scheduled Monument, LB grade II, part in CA	LIST ENTRY NUMBER:	1009155
CONDITION:	Extensive significant problems	TREND:	Declining
PRINCIPAL VULNERABILITY:	Arable ploughing	NEW ENTRY?:	No
OWNER TYPE:	Private	CONTACT:	David Kenny 01223 582760
SITE NAME:	Palaceyard Wood medieval moated enclosure an earthworks, Wyboston, Chawston and Colesden		res, woodland bank and cultivation
DESIGNATION:	Scheduled Monument	LIST ENTRY NUMBER:	1010948
CONDITION:	Generally unsatisfactory with major localised problems	TREND:	Declining
PRINCIPAL VULNERABILITY:	Scrub/tree growth	NEW ENTRY?:	No
OWNER TYPE:	Private	CONTACT:	David Kenny 01223 582760
site name:	Bedford		
DESIGNATION:	Conservation Area, 104 LBs, 2 RPGs, 4 SMs	NEW ENTRY?:	No
CONDITION:	Poor	TREND:	Deteriorating
VULNERABILITY:	High	CONTACT:	Jack Watkins (LPA) 01234 718563

CAMBRIDGESHIRE

CAMBRIDGE

	SITE NAME:	Old Cheddar's Lane pumping station	The pumping station was built in 1894 to house two Hathorn Davey steam engines and pumps to pump the
	DESIGNATION:	Scheduled Monument, 2 CAs	town's sewage to the treatment works two miles away. Household rubbish was burned as boiler fuel to raise the
	CONDITION:	Fair	steam to drive the engines. The site ran under steam, gas and electricity before closing in 1968. It is now the
	OCCUPANCY:	Occupied/in use	Cambridge Museum of Technology. In 2016 the National
	PRIORITY CATEGORY:	C (C)	Lottery Heritage Fund awarded a grant towards the further development of the Museum. Historic England grant aided
	OWNER TYPE:	Charity (heritage)	the first stage of internal repairs and funded a report to investigate the condition of further elements.
© Historic England	LIST ENTRY NUMBER:	1006896	Contact: Sarah Morrison 01223 582723

A.	SITE NAME:	Church of St Andrew the Less, Newmarket Road, Cambridge	Abbey church of early C13 date consisting of chancel and nave. Rubble with some dressed stone. Built by Barnwell
1 - M	DESIGNATION:	Listed Place of Worship grade II, 2 CAs	Priory on original Augustinian site. The church was restored 1854-6; the vestry and organ-chamber added in the late C19. Walls, roof and churchyard in very poor
CONDITION: PRIORITY CATEGORY:	Very bad	condition. Discussions taking place with Diocese about reuse of building by congregation associated with Christ	
	A (A)	Church. Project has been delayed. Additional funding to be	
	OWNER TYPE:	Religious organisation	sought for repairs.
	LIST ENTRY NUMBER:	1126143	Contact: Sarah Morrison 01223 582723

© Historic England

EAST CAMBRIDGESHIRE

	SITE NAME:	Church of St Andrew, High Street, Soham	nster church dating from 1180-90, of cruciform plan. tended in C15 by one bay to the west when the tall four-
DESIGNATION	DESIGNATION:	Listed Place of Worship grade I, CA	stage west tower was built. Constructed of limestone, rubble and pebble stone with flint. Clunch and limestone internally. Restoration in Ketton stone. C15 nave roof.
		Wall paintings. The tower has been cordoned off due to loose masonry. The church suffers extensively from damp.	
PRIORITY CATEGORY: A (A)	A (A)	National Lottery Heritage Fund grant awarded towards	
	OWNER TYPE:	Religious organisation	drainage work completed in 2019 as first stage of a larger repair project but a recent grant bid failed. Parish reviewing
	LIST ENTRY NUMBER:	1126450	work and grant sources.
			Contact: Sarah Morrison 01223 582723

© Historic England

PRIORITY CATEGORIES

- A Immediate risk of further rapid deterioration or loss of fabric; no
- solution agreed. Immediate risk of further rapid deterioration or loss of fabric; solution agreed but not yet В implemented.
- C Slow decay; no solution agreed.
- D Slow decay; solution agreed but F not yet implemented.
 E Under repair or in fair to good repair, but no user identified; or under threat of vacancy with no obvious new user (applicable only to buildings capable of beneficial use) use).

Repair scheme in progress and (where applicable) end use or user identified; or functionally redundant buildings with new use agreed but not yet implemented.

NOTE Last year's priority category is shown in brackets (otherwise, New Entry is noted).

ABBREVIATIONS

- CA LB LPA NP RPG SM
- Conservation Area Listed Building Local Planning Authority National Park Registered Park and Garden Scheduled Monument
- UA Unitary Authority WHS World Heritage Site

2

HERITAGE AT RISK 2022 / EAST OF ENGLAND / EAST CAMBRIDGESHIRE

SITE NAME:	All Saints' Church, remains of, Ashley		
DESIGNATION:	Scheduled Monument, LB grade II	LIST ENTRY NUMBER:	1006898
CONDITION:	Generally unsatisfactory with major localised problems	TREND:	Declining
PRINCIPAL VULNERABILITY:	Vandalism	NEW ENTRY?:	No
OWNER TYPE:	Mixed, multiple owners	CONTACT:	David Kenny 01223 582760
SITE NAME:	Long barrow at South Fen, 90m south west of th	e west end of Ryman	moor Long Turning, Sutton
DESIGNATION:	Scheduled Monument	LIST ENTRY NUMBER:	1019988
CONDITION:	Extensive significant problems	TREND:	Declining
PRINCIPAL VULNERABILITY:	Arable ploughing	NEW ENTRY ?:	No
OWNER TYPE:	Private	CONTACT:	David Kenny 01223 582760
SITE NAME:	Long barrow at South Fen, 180m south east of E	etween Ditches Drov	ve, Sutton
DESIGNATION:	Scheduled Monument	LIST ENTRY NUMBER:	1009994
CONDITION:	Extensive significant problems	TREND:	Declining
PRINCIPAL VULNERABILITY:	Arable ploughing	NEW ENTRY?:	No
OWNER TYPE:	Private	CONTACT:	David Kenny 01223 582760
SITE NAME:	Round barrow 690m SSW of Stocking Drove Fa	rm, Sutton	
DESIGNATION:	Scheduled Monument	LIST ENTRY NUMBER:	1019987
CONDITION:	Extensive significant problems	TREND:	Declining
PRINCIPAL VULNERABILITY:	Arable ploughing	NEW ENTRY?:	No
OWNER TYPE:	Commercial company	CONTACT:	David Kenny 01223 582760
SITE NAME:	Long barrow 650m NNW of Lythel's Farm, Swa	fham Bulbeck	
DESIGNATION:	Scheduled Monument	LIST ENTRY NUMBER:	1020843
CONDITION:	Extensive significant problems	TREND:	Declining
PRINCIPAL VULNERABILITY:	Arable ploughing	NEW ENTRY?:	No
OWNER TYPE:	Commercial company, multiple owners	CONTACT:	David Kenny 01223 582760
SITE NAME:	Long barrow 410m south east of Partridge Hall	Farm, Swaffham Prior	
DESIGNATION:	Scheduled Monument	LIST ENTRY NUMBER:	1020842
CONDITION:	Extensive significant problems	TREND:	Declining
PRINCIPAL VULNERABILITY:	Arable ploughing	NEW ENTRY?:	No
OWNER TYPE:	Commercial company, multiple owners	CONTACT:	David Kenny 01223 582760
SITE NAME:	Soham		
DESIGNATION:	Conservation Area, 38 LBs	NEW ENTRY?:	No
CONDITION:	Poor	TREND:	Deteriorating significantly

PRIORITY CATEGORIES

Immediate risk of further rapid deterioration or loss of fabric; no А

- Immediate risk of further rapid deterioration or loss of fabric; solution agreed but not yet В implemented. C Slow decay; no solution agreed.

 D Slow decay; solution agreed but F not yet implemented.
 E Under repair or in fair to good repair, but no user identified; or under threat of vacancy with no obvious new user (applicable only to buildings capable of beneficial use) use).

Repair scheme in progress and (where applicable) end use or user identified; or functionally redundant buildings with new use agreed but not yet implemented.

NOTE Last year's priority category is shown in brackets (otherwise, New Entry is noted).

- CA Conservation Area LB Listed Building LPA Local Planning Authon NP National Park RPG Registered Park and 0 SM Scheduled Monumen UA Unitary Authority WHS World Heritage Site
 - Conservation Area Listed Building Local Planning Authority National Park Registered Park and Garden Scheduled Monument

HERITAGE AT RISK 2022 / EAST OF ENGLAND / FENLAND

FENLAND



SITE NAME: Church of St James, Church Lane DESIGNATION: Listed Place of Worship grade II* CONDITION: Poor PRIORITY CATEGORY: C (C) OWNER TYPE: Religious organisation LIST ENTRY NUMBER: 1125956

Parish church with C13 nave arcade, but mainly C14 with CI5 and CI9 alterations. Rubblestone with brick repairs and plaster rendered. The internal building environment is extremely damp due to water penetration through the external envelop, impervious cementitious render, concrete floors and defective rainwater management system. Cracks to the tower staircase masonry and steps. The congregation are considering the next steps.

Contact: Sarah Morrison 01223 582723

© Historic England

SITE NAME:	Bowl barrow 250m south of Honey Farm, Manea	1	
DESIGNATION:	Scheduled Monument	LIST ENTRY NUMBER:	1020393
CONDITION:	Extensive significant problems	TREND:	Declining
PRINCIPAL VULNERABILITY:	Arable ploughing	NEW ENTRY ?:	No
OWNER TYPE:	Mixed, multiple owners	CONTACT:	David Kenny 01223 582760
site name:	Bowl barrow 580m east of Mount Pleasant Bridg	e, Manea	
DESIGNATION:	Scheduled Monument	LIST ENTRY NUMBER:	1020394
CONDITION:	Extensive significant problems	TREND:	Declining
PRINCIPAL VULNERABILITY:	Arable ploughing	NEW ENTRY ?:	No
OWNER TYPE:	Religious organisation	CONTACT:	David Kenny 01223 582760
SITE NAME:	Bowl barrow 600m west of Honey Hill Farm, Ma	inea	
DESIGNATION:	Scheduled Monument	LIST ENTRY NUMBER:	1011718
CONDITION:	Extensive significant problems	TREND:	Declining
PRINCIPAL VULNERABILITY:	Arable ploughing	NEW ENTRY?:	No
OWNER TYPE:	Religious organisation	CONTACT:	David Kenny 01223 582760
SITE NAME:	Neolithic enclosures at Grey's Farm, Horseley F	en, Manea	
DESIGNATION:	Scheduled Monument	LIST ENTRY NUMBER:	1009993
CONDITION:	Generally unsatisfactory with major localised problems	TREND:	Declining
PRINCIPAL VULNERABILITY:	Arable ploughing	NEW ENTRY?:	No
OWNER TYPE:	Mixed, multiple owners	CONTACT:	David Kenny 01223 582760
SITE NAME:	Bowl barrow 500m south of Bunting's Farm, Wh	ittlesey	
DESIGNATION:	Scheduled Monument	LIST ENTRY NUMBER:	1020847
CONDITION:	Extensive significant problems	TREND:	Declining
PRINCIPAL VULNERABILITY:	Arable ploughing	NEW ENTRY?:	No
OWNER TYPE:	Commercial company	CONTACT:	David Kenny 01223 582760
SITE NAME:	Bowthorpe, Wisbech		
		NEW ENTRY ?:	No
DESIGNATION:	Conservation Area, 5 LBs	INEVV EINTRT:	INO
DESIGNATION: CONDITION:	Conservation Area, 5 LBs Poor	TREND:	Deteriorating

PRIORITY CATEGORIES

Immediate risk of further rapid deterioration or loss of fabric; no А

D

Е

- solution agreed. Immediate risk of further rapid deterioration or loss of fabric; В solution agreed but not yet implemented.
- C Slow decay; no solution agreed.
- Slow decay; solution agreed but F not yet implemented.

Under repair or in fair to good repair, but no user identified; or under threat of vacancy with no obvious new user (applicable only to buildings capable of beneficial use).

Repair scheme in progress and (where applicable) end use or user identified; or functionally redundant buildings with new use agreed but not yet implemented.

NOTE Last year's priority category is shown in brackets (otherwise, New Entry is noted).

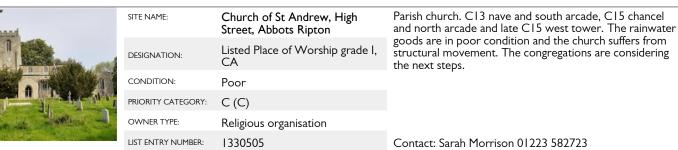
- Conservation Area Listed Building Local Planning Authority National Park CA
- LB LPA
- NP RPG Registered Park and Garden Scheduled Monument
- SM
- UA Unitary Authority WHS World Heritage Site

HERITAGE AT RISK 2022 / EAST OF ENGLAND / FENLAND / HUNTINGDONSHIRE

SITE NAME:	Chatteris		
DESIGNATION:	Conservation Area, 101 LBs	NEW ENTRY?:	No
CONDITION:	Very bad	TREND:	Improving
VULNERABILITY:	Low	CONTACT:	Katie McAndrew (LPA)
SITE NAME:	March		
DESIGNATION:	Conservation Area, 27 LBs	NEW ENTRY?:	No
CONDITION:	Poor	TREND:	Deteriorating
VULNERABILITY:	Low	CONTACT:	Katie McAndrew (LPA)
SITE NAME:	Whittlesey		
DESIGNATION:	Conservation Area, 67 LBs, SM	NEW ENTRY?:	No
CONDITION:	Poor	TREND:	No significant change
VULNERABILITY:	Low	CONTACT:	Katie McAndrew (LPA)
SITE NAME:	Wisbech		
DESIGNATION:	Conservation Area, 231 LBs, RPG grade I	NEW ENTRY?:	No
CONDITION:	Very bad	TREND:	Deteriorating
	very bad		Deteriorating
VULNERABILITY:	Low	CONTACT:	Katie McAndrew (LPA)

HUNTINGDONSHIRE

ic England	SITE NAME:	Great Gransden Windmill, Great Gransden	Constructed c1612, Great Gransden is one of the oldest surviving windmills in England. In 2017 the owner,
	DESIGNATION:	Scheduled Monument and Listed Building grade II*	Cambridgeshire County Council, completed major scheme of structural repairs to the buck and trestle with Historic England Repair Grants for Heritage at Risk. A second phase
	CONDITION:	Poor	of grant-aided work, to reinstate the stocks and sails, with much community involvement has been delayed by Covid
	OCCUPANCY:	Vacant/not in use	but may complete by the end of 2023.
	PRIORITY CATEGORY:	E (E)	
	OWNER TYPE:	Local authority	
	LIST ENTRY NUMBER:	1006820 and 1211279	Contact: Trudi Hughes 01223 582739



© Historic England

© Historic

1

CONDITION: PRIORITY CATE OWNER TYPE:	SITE NAME:	Church of St Mary, High Street, Huntingdon	Large parish church of C12 or earlier origin, with a well- documented rebuilding of the early C17. Late C14 west
	DESIGNATION:	Listed Place of Worship grade I, CA	tower, partly rebuilt on the north side after its partial collapse in 1607. Emergency repairs to the tower roof, funded by Historic England through a Repair for Heritage at
	CONDITION:	Poor	Risk grant were completed in 2020. Poor rainwater management system and water ingress through south aisle
	PRIORITY CATEGORY:	C (C)	roof is of concern. Congregation considering the next
	OWNER TYPE:	Religious organisation	steps.
	LIST ENTRY NUMBER:	1161910	Contact: Sarah Morrison 01223 582723

© Historic England

PRIORITY CATEGORIES

- Immediate risk of further rapid deterioration or loss of fabric; no А
- solution agreed. Immediate risk of further rapid deterioration or loss of fabric; В solution agreed but not yet implemented.
- C Slow decay; no solution agreed.
- Slow decay; solution agreed but F not yet implemented.

D

Е

- Under repair or in fair to good repair, but no user identified; or under threat of vacancy with no obvious new user (applicable only to buildings capable of beneficial use).
- Repair scheme in progress and (where applicable) end use or user identified; or functionally redundant buildings with new use agreed but not yet implemented.
- NOTE Last year's priority category is shown in brackets (otherwise, New Entry is noted).

- CA LB
- LPA
- Conservation Area Listed Building Local Planning Authority National Park NP RPG
- Registered Park and Garden Scheduled Monument
- SM
- UA Unitary Authority WHS World Heritage Site

HERITAGE AT RISK 2022 / EAST OF ENGLAND / HUNTINGDONSHIRE

SITE NAME: DESIGNATION: CONDITION: PRIORITY CATEGORY: OWNER TYPE:	SITE NAME:	Parish Church of All Saints, Morborne	Parish church featuring C12 chancel arch and nave, mid C13 chancel, north aisle c. 1240, south transept and south
	DESIGNATION:	Listed Place of Worship grade I	aisle c.1250-60. C16 west tower and north porch. Structural movement affecting the south transept, the
	CONDITION:	Very bad	tower and generally the whole church is a matter for concern. The roofs, except the Tower roof, are covered in
	B (B)	Collyweston slate and are in poor condition. The rainwater	
	OWNER TYPE:	Religious organisation	goods and drainage are in a poor state. The congregation are seeking funding for major repairs.
	LIST ENTRY NUMBER:	1222032	Contact: Sarah Morrison 01223 582723

© Historic England

© Historic Er

	SITE NAME:	Church of All Saints, High Street, Offord Cluny and Offord D'Arcy	Medieval church at centre of this large village, sited on the road between St Neots and Godmanchester. CI3 arcades and chancel arch; altered in CI5 and CI6. Chancel dated
	DESIGNATION:	Listed Place of Worship grade II*, CA	1726. C19 south porch. C15 century tower of Barnack with pebblestone, which can be seen on other parts of the church. The building has been the subject of heritage crime.
	CONDITION:	Poor	Drainage repairs have been competed in 2019. Addition funding to be sought for additional major repairs and
	PRIORITY CATEGORY:	B (B)	reordering.
	OWNER TYPE:	Religious organisation	
England	LIST ENTRY NUMBER:	1130281	Contact: Sarah Morrison 01223 582723

	SITE NAME:	Parish Church of St Swithin, Brington Road, Old Weston	North doorway c.1200, nave arcades late C13, chancel rebuilt c.1300, mid C14 north and south aisles, south porch
	DESIGNATION:	Listed Place of Worship grade II*	and clerestory added, late C14 west tower. East wall of chancel and western walls of north aisle rebuilt in C15.
	CONDITION:	Poor	Walls of coursed Weldon and Ketton rubble limestone and dressed stone with some brick repairs. Live structural
wv	PRIORITY CATEGORY:	A (B)	movement in window and buttress on north side of
	OWNER TYPE:	Religious organisation	chancel; structural movement in south aisle which contains wall paintings. Ongoing public consultations to discuss the
	LIST ENTRY NUMBER:	1130116	future of the building.
			Contact: Sarah Morrison 01223 582723

© Historic England

©

	SITE NAME:	Church of St Thomas, Herne Road, Ramsey	Known as Pondersbridge church. Parish church built in 1869 by subscription. Nave with polygonal east end, bell
	DESIGNATION:	Listed Place of Worship grade II	turret. Gault brick, slate roof, red brick detailing. Early English fenestration. High-level general mortar failure in
100 TERMINE ALL	CONDITION:	Poor	brickwork. Plant growth taking hold in porch and on rainwater goods. Internally, evidence of damp in patches
	PRIORITY CATEGORY:	C (C)	and cracking over arches and under cills and in floor,
NW S	OWNER TYPE:	Religious organisation	indicative of structural movement due to ground shrinka Investigation required to assess whether movement is ongoing or historic. The congregation to appoint conservation-accredited structural Engineer.
	LIST ENTRY NUMBER:	1330457	
) Historic England			Contact: Sarah Morrison 01223 582723
	SITE NAME:	Parish Church of St John the Baptist, Church Lane, Sibson- cum-Stibbington	Nave and chancel early to mid C12; extended by Teulon in 1848-49 at which time the north and south aisles were added along with the vestry, organ chamber, south porch
			and timber bellcote. West tower demolished. The church



and timber bellcote. West tower demolished. The church Listed Place of Worship grade is suffering from a complex range of issues with excess II*, CA rising and falling dampness; valley gutters and cast iron rainwater goods leaking; signs of salt migration on exterior Very bad stonework; fitted carpet on solid floors concealing salt PRIORITY CATEGORY: migration and dampness. Historic Places of Worship A(A)Diocesan Support Officer and Historic England advising. Religious organisation LIST ENTRY NUMBER: 1274862 Contact: Sarah Morrison 01223 582723

© Historic England

PRIORITY CATEGORIES

- Immediate risk of further rapid deterioration or loss of fabric; no А
- solution agreed. Immediate risk of further rapid deterioration or loss of fabric; В solution agreed but not yet implemented.
- C Slow decay; no solution agreed.
- Slow decay; solution agreed but F not yet implemented.

DESIGNATION:

CONDITION:

OWNER TYPE:

D

Е

Under repair or in fair to good repair, but no user identified; or under threat of vacancy with no obvious new user (applicable only to buildings capable of beneficial use).

Repair scheme in progress and (where applicable) end use or user identified; or functionally redundant buildings with new use agreed but not yet implemented.

NOTE Last year's priority category is shown in brackets (otherwise, New Entry is noted).

- CA
- LB LPA
- Conservation Area Listed Building Local Planning Authority National Park
- NP RPG
- Registered Park and Garden Scheduled Monument SM
- UA Unitary Authority WHS World Heritage Site

HERITAGE AT RISK 2022 / EAST OF ENGLAND / HUNTINGDONSHIRE / SOUTH CAMBRIDGESHIRE

	SITE NAME:	Parish Church of St Remigus, Old Great North Road, Water Newton	Situated on the bank of the river Nene and close to the Roman site of Durobrivae, the church comprises a C13 chancel, south aisle and lengthened nave. Early C14 century
	DESIGNATION:	Listed Place of Worship grade II*, CA	west tower and nave clerestory. Altered in late C14 and C15. Restored 1887. Felt on south aisle roof coming to the end if its service life. Maintenance required to Collyweston
	CONDITION:	Poor	slates on chancel. Roof repairs are underway with Historic England Covid 19 funding. Further repairs necessary after
IN CASE OF THE OWNER	PRIORITY CATEGORY:	F (F)	this phase of work.
States Party Provide	OWNER TYPE:	Religious organisation	
© Tony Capon (St Remigius Water Newton PCC)	LIST ENTRY NUMBER:	1237953	Contact: Sarah Morrison 01223 582723
Newton PCC)			

SOUTH CAMBRIDGESHIRE

		SITE NAME:	Bourn Mill, Caxton end, Bourn	Post Mill, early C17 restored in 1874, 1933, 1961 and 1984. Timber-framed and weatherboarded with gabled
	It	DESIGNATION:	Listed Building grade I, SM	roof. Opening up investigations carried out in early 2020
		CONDITION:	Poor	revealed a problem with the condition of the trestle. In August 2020 Historic England awarded a Repair Grant for
		OCCUPANCY:	Occupied/in use	Heritage at Risk for project development and emergency
		PRIORITY CATEGORY:	B (B)	propping.
		OWNER TYPE:	Charity (heritage)	
		LIST ENTRY NUMBER:	1162375	Contact: Sarah Morrison 01223 582723

© Historic England

「「「「「「」」」」

© N

	SITE NAME:	Church of All Saints, Church Lane, Croydon	C13 and C14 north and south aisles; C14-C15 west tower, Chancel 1687 remodelled in 1867. Built of fieldstone, brick,
	DESIGNATION:	Listed Place of Worship grade II*	clunch rubble and dressed clunch. Tiled roofs. Ongoing structural movement in almost all areas of the church
	CONDITION:	Very bad	including in relatively recent repair work. Tower buttresses are cracking; at least two C15 windows on the south side
	PRIORITY CATEGORY:	F (A)	of the church are at risk of collapse; recent structural
	OWNER TYPE:	Religious organisation	movement in the chancel floor. In 2020 Historic England awarded a Covid-19 Emergency Heritage at Risk grant for
	LIST ENTRY NUMBER:	1163333	small urgent repairs due to be completed in 2021.
			Contact: Sarah Morrison 01223 582723

© Historic England

Parish church. Nave parapet gutters unstable and in an SITE NAME: Parish Church of St Mary, advanced state of deterioration. Other structural defects. Church Street, Fen Drayton Above and below ground drainage around entire building is Listed Place of Worship grade defective. In 2020 Historic England awarded a Covid-19 DESIGNATION: II*, CA Emergency Heritage at Risk grant for internal repairs and project development work which have now been CONDITION: Very bad completed. PRIORITY CATEGORY: A (A) OWNER TYPE: Religious organisation LIST ENTRY NUMBER: 1127229 Contact: Sarah Morrison 01223 582723

© Historic England



SITE NAME:	Church of All Saints and St Andrew, Church Lane, Kingston	The church was substantially rebuilt in 1488 following a fire and the materials of C13 church reset or incorporated.
DESIGNATION:	Listed Place of Worship grade I, CA	Fieldstone and clunch rubble with limestone and clunch dressings. Tiled roofs. Much of the interior wall surface except in the tower retains painting of the C13-C16 or
CONDITION:	Fair	early C17. The south aisle roof is in poor condition. An area of the Nave lath and plaster celling failed in 2017. A
PRIORITY CATEGORY:	D (D)	temporary protective ceiling has been installed allowing
OWNER TYPE:	Religious organisation	continue use of the church whilst seeking funding for urgent repairs.
LIST ENTRY NUMBER:	1127592	Contact: Sarah Morrison 01223 582723

© Historic England

PRIORITY CATEGORIES

- Immediate risk of further rapid deterioration or loss of fabric; no А
- solution agreed. Immediate risk of further rapid deterioration or loss of fabric; в solution agreed but not yet implemented.
- C Slow decay; no solution agreed.
- Slow decay; solution agreed but F not yet implemented.

D

Е

Under repair or in fair to good repair, but no user identified; or under threat of vacancy with no obvious new user (applicable only to buildings capable of beneficial use).

Repair scheme in progress and (where applicable) end use or user identified; or functionally redundant buildings with new use agreed but not yet implemented.

NOTE Last year's priority category is shown in brackets (otherwise, New Entry is noted).

- CA LB
- LPA
- Conservation Area Listed Building Local Planning Authority National Park NP RPG
 - Registered Park and Garden Scheduled Monument
- SM
- UA Unitary Authority WHS World Heritage Site

HERITAGE AT RISK 2022 / EAST OF ENGLAND / SOUTH CAMBRIDGESHIRE

© Historic England

	SITE NAME:	Church of St Giles, Potton Road, Tadlow	Parish church. C13 nave and chancel; C14 west tower. Restored c1860 under supervision of W Butterfield.
	DESIGNATION:	Listed Place of Worship grade II*	Fieldstone, clunch rubble with limestone and clunch dressing. Plain tiled roof. West tower of three stages.
	CONDITION:	Poor	Crack to second stage of tower on east face. Some displacement and cracking to buttress on north wall
	PRIORITY CATEGORY:	B (B)	adjacent to infilled north door. Further crack to north side
	OWNER TYPE:	Religious organisation	of east gable. Extensive ivy growth. The church is now in the care of the Friends of Friendless Churches; extensive
	LIST ENTRY NUMBER:	1317879	repair works funded under the Culture Recovering Fund are taking place in 2022.
			aie taking place in 2022.

Contact: Domenico D'Alessandro 01223 582742

SITE NAME:	John O'Gaunt's House: a motte castle and moat Kneesworth	ed site 300m north ea	ist of Haygate Farm, Bassingbourn cum
DESIGNATION:	Scheduled Monument	LIST ENTRY NUMBER:	1010865
CONDITION:	Extensive significant problems	TREND:	Declining
PRINCIPAL VULNERABILITY:	Arable ploughing	NEW ENTRY?:	No
OWNER TYPE:	Commercial company	CONTACT:	David Kenny 01223 582760
SITE NAME:	Settlement site west of Town's End Farm, Com	perton / Barton	
DESIGNATION:	Scheduled Monument	LIST ENTRY NUMBER:	1006879
CONDITION:	Generally unsatisfactory with major localised problems	TREND:	Declining
PRINCIPAL VULNERABILITY:	Arable ploughing	NEW ENTRY ?:	No
OWNER TYPE:	Commercial company, multiple owners	CONTACT:	David Kenny 01223 582760
SITE NAME:	Henge 220m ESE of Herring's House, Great Wil	braham	
DESIGNATION:	Scheduled Monument	LIST ENTRY NUMBER:	1011716
CONDITION:	Extensive significant problems	TREND:	Declining
PRINCIPAL VULNERABILITY:	Arable ploughing	NEW ENTRY ?:	No
OWNER TYPE:	Commercial company, multiple owners	CONTACT:	David Kenny 01223 582760
SITE NAME:	Roman villa 1000yds (910m) north east of Ashw	ell village, Guilden Mc	orden
DESIGNATION:	Scheduled Monument	LIST ENTRY NUMBER:	1006876
CONDITION:	Extensive significant problems	TREND:	Declining
PRINCIPAL VULNERABILITY:	Arable ploughing	NEW ENTRY?:	No
OWNER TYPE:	Private, multiple owners	CONTACT:	David Kenny 01223 582760
SITE NAME:	Roman villa site south of Rose Villa, Ickleton		
DESIGNATION:	Scheduled Monument	LIST ENTRY NUMBER:	1006872
CONDITION:	Generally unsatisfactory with major localised problems	TREND:	Declining
PRINCIPAL VULNERABILITY:	Arable ploughing	NEW ENTRY ?:	No
OWNER TYPE:	Mixed, multiple owners	CONTACT:	David Kenny 01223 582760
site name:	Bowl barrow 205m SSE of Lodge Cottage, Melb	ourn	
DESIGNATION:	Scheduled Monument	LIST ENTRY NUMBER:	1011720
CONDITION:	Extensive significant problems	TREND:	Declining
PRINCIPAL VULNERABILITY:	Arable ploughing	NEW ENTRY?:	No
OWNER TYPE:	Private	CONTACT:	David Kenny 01223 582760

PRIORITY CATEGORIES

Immediate risk of further rapid deterioration or loss of fabric; no А

- Immediate risk of further rapid deterioration or loss of fabric; solution agreed but not yet В implemented.
- C Slow decay; no solution agreed.

 D Slow decay; solution agreed but F not yet implemented.
 E Under repair or in fair to good repair, but no user identified; or under threat of vacancy with no obvious new user (applicable only to buildings capable of beneficial use) use).

Repair scheme in progress and (where applicable) end use or user identified; or functionally redundant buildings with new use agreed but not yet implemented.

NOTE Last year's priority category is shown in brackets (otherwise, New Entry is noted).

- CA LB
- LPA NP RPG SM
- Conservation Area Listed Building Local Planning Authority National Park Registered Park and Garden Scheduled Monument
- UA Unitary Authority WHS World Heritage Site

HERITAGE AT RISK 2022 / EAST OF ENGLAND / SOUTH CAMBRIDGESHIRE

SITE NAME:	Bowl barrow, known as Grinnel Hill, 260m SSE of I	Lodge Cottage, Me	lbourn
DESIGNATION:	Scheduled Monument	LIST ENTRY NUMBER:	1011719
CONDITION:	Generally satisfactory but with significant localised problems	TREND:	Declining
PRINCIPAL VULNERABILITY:	Animal burrowing - extensive	NEW ENTRY?:	No
OWNER TYPE:	Private	CONTACT:	David Kenny 01223 582760
SITE NAME:	Five bowl barrows 790m north west of Chain Hou	se, part of the Ove	r round barrow cemetery, Over
DESIGNATION:	Scheduled Monument	LIST ENTRY NUMBER:	1019874
CONDITION:	Extensive significant problems	TREND:	Declining
PRINCIPAL VULNERABILITY:	Arable ploughing	NEW ENTRY?:	No
OWNER TYPE:	Commercial company, multiple owners	CONTACT:	David Kenny 01223 582760
SITE NAME:	Three bowl barrows 380m south of Brownshill Sta Over	unch House, part o	of the Over round barrow cemetery,
DESIGNATION:	Scheduled Monument	LIST ENTRY NUMBER:	1019130
CONDITION:	Extensive significant problems	TREND:	Declining
PRINCIPAL VULNERABILITY:	Arable ploughing	NEW ENTRY?:	No
OWNER TYPE:	Commercial company, multiple owners	CONTACT:	David Kenny 01223 582760
SITE NAME:	Borough Hill: a large multivallate hillfort, Sawston		
DESIGNATION:	Scheduled Monument	LIST ENTRY NUMBER:	1009396
CONDITION:	Extensive significant problems TREND:		Declining
PRINCIPAL VULNERABILITY:	Arable ploughing	NEW ENTRY?:	No
OWNER TYPE:	Commercial company, multiple owners	CONTACT:	David Kenny 01223 582760
SITE NAME:	Arrington Bridge Romano-British site, Shingay cum	Wendy / Whaddo	n
DESIGNATION:	Scheduled Monument	LIST ENTRY NUMBER:	1006874
CONDITION:	Generally unsatisfactory with major localised problems	TREND:	Declining
PRINCIPAL VULNERABILITY:	Arable ploughing	NEW ENTRY?:	No
OWNER TYPE:	Mixed, multiple owners	CONTACT:	David Kenny 01223 582760
SITE NAME:	Wandlebury Camp: a multivallate hillfort, earlier ur formal garden remains, Stapleford	nivallate hillfort, Iro	n Age cemetery and 17th century
DESIGNATION:	Scheduled Monument, 3 LBs	LIST ENTRY NUMBER:	1009395
CONDITION:	Generally satisfactory but with significant localised problems	TREND:	Declining
PRINCIPAL VULNERABILITY:	Scrub/tree growth	NEW ENTRY?:	No
OWNER TYPE:	Mixed, multiple owners	CONTACT:	David Kenny 01223 582760
SITE NAME:	Roman settlement south of Chronicle Hills, Whittle	esford	
DESIGNATION:	Scheduled Monument	LIST ENTRY NUMBER:	1006794
CONDITION:	Generally satisfactory but with significant localised problems	TREND:	Declining
PRINCIPAL VULNERABILITY:	Arable ploughing	NEW ENTRY?:	No
OWNER TYPE:	Commercial company	CONTACT:	David Kenny 01223 582760

PRIORITY CATEGORIES

Immediate risk of further rapid deterioration or loss of fabric; no А

- B Immediate risk of further rapid deterioration or loss of fabric; solution agreed.
 C Slow decay; no solution agreed.

 D Slow decay; solution agreed but F not yet implemented.
 E Under repair or in fair to good repair, but no user identified; or under threat of vacancy with no obvious new user (applicable only to buildings capable of beneficial use) use).

Repair scheme in progress and (where applicable) end use or user identified; or functionally redundant buildings with new use agreed but not yet implemented.

NOTE Last year's priority category is shown in brackets (otherwise, New Entry is noted).

- CA Conservation Area LB Listed Building LPA Local Planning Authon NP National Park RPG Registered Park and 0 SM Scheduled Monumen UA Unitary Authority WHS World Heritage Site
 - Conservation Area Listed Building Local Planning Authority National Park Registered Park and Garden Scheduled Monument

HERITAGE AT RISK 2022 / EAST OF ENGLAND / SOUTH CAMBRIDGESHIRE / CENTRAL BEDFORDSHIRE (UA)

	EAST OF ENGLAND / SOUTH CAMBRIDGESHIKE / CENTRAL BEDFOR		
SITE NAME:	Duxford Airfield, Duxford/Whittlesford		
DESIGNATION:	Conservation Area, 35 LBs	NEW ENTRY?:	No
CONDITION:	Very bad	TREND:	Improving
VULNERABILITY:	Medium	CONTACT:	Susan Smith (LPA) 01954 713315
SITE NAME:	Fulbourn Hospital		
DESIGNATION:	Conservation Area	NEW ENTRY?:	No
CONDITION:	Fair	TREND:	Deteriorating
VULNERABILITY:	Medium	CONTACT:	Susan Smith (LPA) 01954 713315
SITE NAME:	Papworth Everard		
DESIGNATION:	Conservation Area, 6 LBs, SM	NEW ENTRY?:	No
CONDITION:	Poor	TREND:	Deteriorating
VULNERABILITY:	Medium	CONTACT:	Susan Smith (LPA) 01954 713315
SITE NAME:	Sawston		
DESIGNATION:	Conservation Area, 36 LBs, part in RPG grade II	NEW ENTRY?:	No
CONDITION:	Very bad	TREND:	Deteriorating
VULNERABILITY:	Low	CONTACT:	Susan Smith (LPA) 01954 713315
SITE NAME:	Waterbeach		
DESIGNATION:	Conservation Area, 14 LBs, part in SM	NEW ENTRY?:	No
CONDITION:	Fair	TREND:	Deteriorating
VULNERABILITY:	Medium	CONTACT:	Susan Smith (LPA) 01954 713315

CENTRAL BEDFORDSHIRE (UA)

	RE (UA)		
	SITE NAME:	Priory House (Council Offices), High Street south, Dunstable	Two storeys plus cellars and attics. C18 elevations super imposed on to possible remains of Priory guesthouse with
	DESIGNATION:	Listed Building grade II*, CA	CI3 medieval undercroft and some pre-Georgian cellars. The undercroft, built in Totternhoe stone, is subject to
	CONDITION:	Very bad	complex structural movement and dampness issues. Excess surface water remains a significant agent of decay
	OCCUPANCY:	Occupied/in use	undermining the Totternhoe stone foundations and front
	PRIORITY CATEGORY:	B (B)	wall causing instability. Part of the Dunstable Historic England High Street Heritage Action Zone scheme. Repair
	OWNER TYPE:	Local authority	work likely to commence autumn 2022; completion end 2023.
ic England	LIST ENTRY NUMBER:	1114593	Contact: Trudi Hughes 01223 582739
Di co pr	SITE NAME:	Church of St Peter and All Saints, Battlesden	Medieval church of C13 origin with later additions and alterations. Rubble walls with later brick to both C18
	DESIGNATION:	Listed Place of Worship grade I, RPG grade II	tower and modern parapets. Internal damp; black mould on walls which were only re-limewashed some four years ago. Various possible causes of damp can be identified. The
	CONDITION:	Very bad	tower has received quite a lot of cementitious patch repairs, which is not a good combination with the soft
	PRIORITY CATEGORY:	C (C)	clunch stone used for construction. The church does suffer
	OWNER TYPE:	Religious organisation	from widespread damp and potential solutions and grants need to be explored.

© Historic England

© Historic

PRIORITY CATEGORIES

Immediate risk of further rapid deterioration or loss of fabric; no А

- Immediate risk of further rapid deterioration or loss of fabric; solution agreed but not yet В
- implemented.
- C Slow decay; no solution agreed.

1311979

LIST ENTRY NUMBER:

 D Slow decay; solution agreed but F not yet implemented.
 E Under repair or in fair to good repair, but no user identified; or under threat of vacancy with no obvious new user (applicable only to buildings capable of beneficial use) use).

Repair scheme in progress and (where applicable) end use or user identified; or functionally redundant buildings with new use agreed but not yet implemented.

NOTE Last year's priority category is shown in brackets (otherwise, New Entry is noted).

Contact: Kate Marchant 01223 582773

- CA LB LPA NP RPG SM
- Conservation Area Listed Building Local Planning Authority National Park Registered Park and Garden Scheduled Monument
- UA Unitary Authority WHS World Heritage Site

HERITAGE AT RISK 2022 / EAST OF ENGLAND / CENTRAL BEDFORDSHIRE (UA)

the second	SITE NAME:	Parish Church of St Edmund or St James, Park Lane, Blunham	Parish Church. CI2 to CI6, with CI9 work. Coursed rubble with ashlar dressings, mainly ironstone with some
	DESIGNATION:	Listed Place of Worship grade I, CA	limestone. Chancel rebuilt C13, Coursed rubble with ashlar dressings. Mainly ironstone and some limestone. John Donne, preacher and metaphysical poet was the Rector of
	CONDITION:	Very bad	Blunham 1621-31. High level masonry in poor conditio South porch roof repaired through an Historic England
	PRIORITY CATEGORY:	A (A)	Covid 19 emergency grant. Replacing South aisle roof and
	OWNER TYPE:	Religious organisation	related masonry work to the clerestory parapets are most urgent.
	LIST ENTRY NUMBER:	1321759	Contact: Kate Marchant 01223 582773
ngland			

© Historic Eng

	SITE NAME: Church of All Saints, Grove, Houghton Co		Parish church, C14 with some late C19 restoration, particularly to chancel, by Sir GG Scott. Coursed ironstor
	DESIGNATION:	Listed Place of Worship grade I	rubble with ashlar dressings, mostly of Totternhoe stone. The building has been the subject of heritage crime. New
Manna T	CONDITION:	Very bad	three-ply felt roofing installed as short to medium term expedient repair. Significant repairs still needed to masonry
H, H	PRIORITY CATEGORY:	C (C)	on south side of church.
And I have a	OWNER TYPE:	Religious organisation	
	LIST ENTRY NUMBER:	39 9	Contact: Kate Marchant 01223 582773

© Historic England

	SITE NAME:	Church of St Mary the Virgin, Church Road, Meppershall	Parish church dating to C12 and half rebuilt 1875-6 by Sir Arthur Blomfield. Stonework of coursed ironstone with
	DESIGNATION:	Listed Place of Worship grade II*, CA	ashlar dressings and clay tile roofs. The clunch corner stones are decaying as well as the tracery to the south aisle chapel and vestry, render panels failing. High-level masonry
	CONDITION:	Very bad	problems and tower in need of repointing. The churchyard walls have been repaired. Interim protective works the
	PRIORITY CATEGORY:	F (B)	tower, transept and porch roofs, rainwater goods and
	OWNER TYPE:	Religious organisation	elsewhere were carried out from October 2019. Major repairs to the tower and transept intended to start spring
	LIST ENTRY NUMBER:	1312589	2022.
			Contact: Kate Marchant 01223 582773

© Historic England



AME:	Parish Church of St Leonard, Church End, Old Warden	Parish church, originally part of the endowment of Warden Abbey. C12 origins, predominantly C13, with C14, C15
NATION:	Listed Place of Worship grade I, CA	and C16 details, reworked mid and late C19. Mainly of brown cobblestones with limestone dressings, later work in red brick and coursed limestone. Interior: C16, C17 and
ITION:	Very bad	C18 carved woodwork, mainly Flemish and English, collected by Robert Henley 3rd Lord Ongley, installed
TY CATEGORY:	A (A)	1841. All the roofs except the Chancel roof covering, are in
ER TYPE:	Religious organisation	a poor state. A merlon on the south side of the Tower collapsed. Dampness putting the interior fittings at risk.
ITRY NUMBER:	1274774	Repairs proposed and funding being sought
		Contact: Kate Marchant 01223 582773

© Historic England



		Contact: Kate Marchant 01223 582773
SITE NAME:	Parish Church of St Margaret, Higham Gobion, Shillington	Parish church. C14 and C15 details, but extensively reworked 1879-80 by Burton and Wood. Coursed
DESIGNATION:	Listed Place of Worship grade II*	ironstone and cobblestones, with ashlar dressings. Gabled clay tile roofs. Chancel, nave, narrow north aisle, west
CONDITION:	Very bad	tower. The chancel has two-stage buttresses to angles and to north and south walls. Comprehensive cracking in nave
PRIORITY CATEGORY:	A (A)	and chancel internally; evidence of past structural repairs
OWNER TYPE:	Religious organisation	externally. Awaiting Engineer's report to inform future discussions. Revised plan of action to be agreed following
LIST ENTRY NUMBER:	1113758	receipt of new quinquennial inspection report.

© Historic England

Contact: Kate Marchant 01223 582773

PRIORITY CATEGORIES

- Immediate risk of further rapid deterioration or loss of fabric; no А
- Immediate risk of further rapid deterioration or loss of fabric; solution agreed but not yet В implemented.
- C Slow decay; no solution agreed.
- Slow decay; solution agreed but F not yet implemented.

D

Е

Under repair or in fair to good repair, but no user identified; or under threat of vacancy with no obvious new user (applicable only to buildings capable of beneficial use).

Repair scheme in progress and (where applicable) end use or user identified; or functionally redundant buildings with new use agreed but not yet implemented.

NOTE Last year's priority category is shown in brackets (otherwise, New Entry is noted).

- CA
- LB LPA
- Conservation Area Listed Building Local Planning Authority National Park
- NP RPG Registered Park and Garden Scheduled Monument
- SM
- UA Unitary Authority WHS World Heritage Site
- П

HERITAGE AT RISK 2022 / EAST OF ENGLAND / CENTRAL BEDFORDSHIRE (UA)

		()	
© Historic England	SITE NAME:	Church of St Peter, Church Lane, Wrestlingworth, Wrestlingworth and Cockayne Hatley	Parish church. CI2 origins, with additions and alteration of CI3, CI4, CI5 and CI9. Rubble walls, mixture of cobbles and ironstone with some fragments of CI2 masonry. Ashlar dressings, mostly of clunch. Slate roofs. Chancel,
	DESIGNATION:	Listed Place of Worship grade I, CA	nave, north and south aisles, south porch, west tower. Vertical cracking to tower turret stair found not to be an issue. Nave and south aisle roof coverings were replaced in
	CONDITION:	Poor	2019. South aisle damaged by leaks when temporary refit firestorm. Repairs started in May 2021. Repairs to the
	PRIORITY CATEGORY:	F (F)	turret will begin summer 2022. Loose glass in some
	OWNER TYPE:	Religious organisation	decaying Clunch windows.
	LIST ENTRY NUMBER:	1321637	Contact: Kate Marchant 01223 582773

SITE NAME:	A ringwork and	bailey castle, ring ditch and enclosu	ures east of Brookl	and Farm, Biggleswade
DESIGNATION:	Scheduled Monu	iment	LIST ENTRY NUMBER:	1010115
CONDITION:	Generally unsatis problems	Generally unsatisfactory with major localised problems		Declining
PRINCIPAL VULNERABILITY:	Metal detecting -	- unlicensed	NEW ENTRY?:	No
OWNER TYPE:	Commercial con	npany	CONTACT:	David Kenny 01223 582760
SITE NAME:	Ringwork at The	e Round House, Brogborough Park	Farm, Brogboroug	h
DESIGNATION:	Scheduled Monu	iment	LIST ENTRY NUMBER:	1013016
CONDITION:	Generally unsatis problems	sfactory with major localised	TREND:	Declining
PRINCIPAL VULNERABILITY:	Visitor erosion -	limited/localised	NEW ENTRY?:	No
OWNER TYPE:	Private		CONTACT:	Will Fletcher 01223 582710
SITE NAME:	Totternhoe Castle: a motte and bailey castle, medi		eval quarries and c	ultivation terraces, Totternhoe
DESIGNATION:	Scheduled Monument		LIST ENTRY NUMBER:	1020772
CONDITION:	Generally satisfactory but with significant localised problems		TREND:	Declining
PRINCIPAL VULNERABILITY:	Visitor erosion -	extensive	NEW ENTRY?:	No
OWNER TYPE:	Local authority		CONTACT:	David Kenny 01223 582760
N AN	SITE NAME:	lckwell Bury, Northill / Old Warden	late CI8/early C	comprising late C17 walled gardens and 19 pleasure grounds, parkland and
ALL STR.	DESIGNATION:	Registered Park and Garden grade II, 9 LBs, SM, 3 CAs	destroyed in 193 C17 stable block	unding the former Ickwell Bury Manor, 7 and subsequently rebuilt attached to th 4. The site was divided across multiple
en and	CONDITION:	Generally unsatisfactory with major localised problems	resulting differen	wing sale of the estate in 1924. The tial management affects legibility of the design and condition of individual
	VULNERABILITY:	Medium	landscape feature	es, such as the 2-kilometre-long vista
	TREND:	Declining		west from the house. The site requires a and more coordinated management.
© Historic England	NEW ENTRY?:	No		5
	OWNER TYPE:	Mixed, multiple owners		

Contact: Christopher Laine 020 7973 3473

PRIORITY CATEGORIES

- Immediate risk of further rapid deterioration or loss of fabric; no А
- Immediate risk of further rapid deterioration or loss of fabric; solution agreed but not yet В
- implemented. C Slow decay; no solution agreed.

LIST ENTRY NUMBER:

1000577

 D Slow decay; solution agreed but F not yet implemented.
 E Under repair or in fair to good repair, but no user identified; or under threat of vacancy with no obvious new user (applicable only to buildings capable of beneficial use) use).

Repair scheme in progress and (where applicable) end use or user identified; or functionally redundant buildings with new use agreed but not yet implemented.

NOTE Last year's priority category is shown in brackets (otherwise, New Entry is noted).

- CA LB LPA NP RPG SM
- Conservation Area Listed Building Local Planning Authority National Park Registered Park and Garden Scheduled Monument
- UA Unitary Authority WHS World Heritage Site

ESSEX

BRAINTREE

YII

SITE NAME:	Codham Mill and Mill House, Codham's Lane, Wethersfield	A timber-framed water mill with an int thought to date to the mid-late C18. T
DESIGNATION:	Listed Building grade II*	little altered, and retains its water whe secondary gearing and the great major
CONDITION:	Poor	machinery. The water management sys also unaltered making this ensemble of
OCCUPANCY:	Vacant/not in use	and watercourses an extremely rare su
PRIORITY CATEGORY:	C (C)	concern over condition of mill. Local A
OWNER TYPE:	Private	
LIST ENTRY NUMBER:	1123325	Contact: Sheila Stones 01223 582716

A timber-framed water mill with an integral dwelling thought to date to the mid-late C18. The mill building is little altered, and retains its water wheel, primary and secondary gearing and the great majority of its milling machinery. The water management system on the site is also unaltered making this ensemble of buildings, machinery and watercourses an extremely rare survival. Continuing concern over condition of mill. Local Authority monitoring.

© Historic England

SITE NAME:	Circular cropmark at Ferriers Farm, 190m	n south west of Hill Farm, Bu	ıres Hamlet
DESIGNATION:	Scheduled Monument	LIST ENTRY NUMBER:	1010501
CONDITION:	Extensive significant problems	TREND:	Declining
PRINCIPAL VULNERABILITY:	Arable ploughing	NEW ENTRY?:	No
OWNER TYPE:	Private, multiple owners	CONTACT:	David Kenny 01223 582760
SITE NAME:	Sible Hedingham South (Swan Street), Sibl	le Hedingham	
DESIGNATION:	Conservation Area, 46 LBs	NEW ENTRY?:	No
CONDITION:	Poor	TREND:	No significant change
VULNERABILITY:	High	CONTACT:	Emma Goodings (LPA) 01376 552525
SITE NAME:	Silver End		
DESIGNATION:	Conservation Area, 22 LBs	NEW ENTRY?:	No
CONDITION:	Poor	TREND:	No significant change
VULNERABILITY:	High	CONTACT:	Emma Goodings (LPA) 01376 552525

BRENTWOOD

	SITE NAME:	Chantry Chapel and Mausoleum, Thorndon Park	Mid C19 private Roman Catholic chapel and mausoleum of the Petre family with a polychrome Gothic Revival interior.
	DESIGNATION:	Listed Building grade II*, RPG grade II*, CA	Designed by William Wardell and located south west of Thorndon Hall (now flats). Historic England Repair Grants for Heritage at Risk grants were offered towards three
	CONDITION:	Poor	phases of external repairs to the masonry and roofs, but an extensive programme of window repair and internal
	OCCUPANCY:	Vacant/not in use	conservation is still needed. The Historic Chapels Trust
	PRIORITY CATEGORY:	C (C)	now own the building and plan to return it to use in connection with the opening of the adjoining burial ground.
	OWNER TYPE:	Private	
	LIST ENTRY NUMBER:	1293260	Contact: Trudi Hughes 01223 582739

© Historic England



SITE NAME:	Thoby Priory ruins, Thoby Lane, Mountnessing	Ruined remains of Augustinian priory, founded c1150, comprising south wall of presbytery and south nave arcade.
DESIGNATION:	Scheduled Monument and Listed Building grade II	The buried archaeological remains secured as part of a housing scheme. Opportunities for improved monument management. No progress on repair of wall.
CONDITION:	Poor	
OCCUPANCY:	Part occupied/part in use	
PRIORITY CATEGORY:	A (A)	
OWNER TYPE:	Private	
LIST ENTRY NUMBER:	1005560 and 1293183	Contact: Jess Tipper 01223 582769

PRIORITY CATEGORIES

© Historic England

Immediate risk of further rapid deterioration or loss of fabric; no А

- Immediate risk of further rapid deterioration or loss of fabric; solution agreed but not yet В implemented.
- C Slow decay; no solution agreed.
- Slow decay; solution agreed but F not yet implemented.

D

Е

Under repair or in fair to good repair, but no user identified; or under threat of vacancy with no obvious new user (applicable only to buildings capable of beneficial use).

Repair scheme in progress and (where applicable) end use or user identified; or functionally redundant buildings with new use agreed but not yet implemented.

NOTE Last year's priority category is shown in brackets (otherwise, New Entry is noted).

- CA
- LB LPA
- Conservation Area Listed Building Local Planning Authority National Park NP RPG
 - Registered Park and Garden Scheduled Monument
- SM
- UA Unitary Authority WHS World Heritage Site

HERITAGE AT RISK 2022 / EAST OF ENGLAND / BRENTWOOD / CHELMSFORD

1	SITE NAME:	Church of St Paul, Mores Lane, Brentwood	Parish church 1878, by EC Lee. Flint walls with stone dressings. Leaking iron gutters on stone stringcourses
1	DESIGNATION:	Listed Place of Worship grade II	starting to cause failure in stone. Evidence of active leakage. Much Bath stone in evidence, some of which appears to be
	CONDITION:	Poor	of poor quality and particularly susceptible to decay due to excess moisture. In 2016 the Parish succeeded in obtaining
	PRIORITY CATEGORY:	C (C)	a Listed Places of Worship Roof Repairs Grant for re-
	OWNER TYPE:	Religious organisation	roofing but much decaying stonework remains. Parish considering potential sources for future grants.
	LIST ENTRY NUMBER:	1207545	Contact: Trudi Hughes 01223 582739

© Historic England

	SITE NAME:	Warley Place	The evocative remains of the significant wild and natural
	DESIGNATION:	Registered Park and Garden grade II, LB grade II, 2 CAs	garden created between 1875 and 1934 by the famed horticulturalist Ellen Willmott. Following Willmott's death, the house was demolished and the gardens fell into
	CONDITION:	Extensive significant problems	dereliction. The site remains in single private ownership with the core leased since 1977 by the Essex Wildlife Trust
	VULNERABILITY:	High	and managed as a nature reserve with the help of a
MAL .	TREND:	Declining	dedicated group of volunteers. A Conservation Management Plan is informing restoration, but numerous
-	NEW ENTRY?:	No	ruinous structures surviving from Willmott's garden still require urgent repairs to save them being lost.
	OWNER TYPE:	Private	
	LIST ENTRY NUMBER:	1000746	Contact: Christopher Laine 020 7973 3473

CHELMSFORD

© Historic England

man	SITE NAME:	Church of St Andrew, Church Road, Boreham	Late CII or early CI2 tower, CI4 clerestory and south aisle; CI5 north aisle. South chancel chapel rebuilt in CI9.
1	DESIGNATION:	Listed Place of Worship grade I, CA	Restored by Chancellor, 1868-1912; further work by Nutt 1924. Inspection November 2020 revealed loss of bearings and rots in C15 N aisle roof and detachment of parts of
	CONDITION:	Very bad	lath and plaster ceiling. Access to north aisle prohibited for safety; scaffolding installed. National Lottery Heritage Fund
CTA CAN	PRIORITY CATEGORY:	B (A)	expression of interest supported; project in development.
	OWNER TYPE:	Religious organisation	
	LIST ENTRY NUMBER:	1122215	Contact: Trudi Hughes 01223 582739
email reply from A Wood			

© Agreed in email reply from A Wood dated 19-01-2021

SITE NAME:	Church of St Michael, The Street, Roxwell	St Michael's Roxwell is a medieval church of probable C14 date but much restored in C19. Flint rubble with stone
DESIGNATION:	Listed Place of Worship grade II*, CA	dressings, tiled roofs, timber porch and bell turret, shingled spire. The roof tiling has loosened and tiles are slipping. Evidence of continuing internal leakage. Roofs investigated
CONDITION:	Very bad	nd priority areas established. South nave roof recovered. grant from the National Lottery Heritage Fund of
PRIORITY CATEGORY:	B (A)	£250,000 has been awarded towards the next phase of
OWNER TYPE:	Religious organisation	roof repairs. Work to start on site in July 2022.
LIST ENTRY NUMBER:	1235784	Contact: Trudi Hughes 01223 582739

© Historic England



© Historic England

SITE NAME:	Danbury Park, Danbury / Sandon	Mid C19 gardens created for the Bishops of Rochester, focussed on the early C19 Danbury Palace and set with a
DESIGNATION:	Registered Park and Garden grade II, 2 LBs, SM, part in CA	C16-C18 landscape park developed by the Mildmay, Fytche and Round families from an earlier medieval deer park. The site is divided between multiple owners, resulting
CONDITION:	Generally unsatisfactory with major localised problems	in differential management, obstructed views and fragmentation of the designed landscape. Numerous features, such as the icehouse, ha-ha, lakes, and Lime
VULNERABILITY:	High	Avenue are deteriorating. An updated Conservation
TREND:	Declining	Management Plan will be informing improvements for parts of the site, but more coordinated management is required.
NEW ENTRY ?:	No	,
OWNER TYPE:	Mixed, multiple owners	
LIST ENTRY NUMBER:	1000739	Contact: Christopher Laine 020 7973 3473

PRIORITY CATEGORIES

- Immediate risk of further rapid deterioration or loss of fabric; no А
- Immediate risk of further rapid deterioration or loss of fabric; solution agreed but not yet В implemented.
- C Slow decay; no solution agreed.
- D Slow decay; solution agreed but F not yet implemented.
 E Under repair or in fair to good repair, but no user identified; or under threat of vacancy with no obvious new user (applicable only to buildings capable of beneficial use)

use).

Repair scheme in progress and (where applicable) end use or user identified; or functionally redundant buildings with new use agreed but not yet implemented.

NOTE Last year's priority category is shown in brackets (otherwise, New Entry is noted).

- CA LB LPA NP RPG SM
- Conservation Area Listed Building Local Planning Authority National Park Registered Park and Garden Scheduled Monument
- UA Unitary Authority WHS World Heritage Site

HERITAGE AT RISK 2022 / EAST OF ENGLAND / CHELMSFORD / COLCHESTER

SITE NAME:	West End		
DESIGNATION:	Conservation Area, 3 LBs	NEW ENTRY?:	No
CONDITION:	Very bad	TREND:	No significant change
VULNERABILITY:	Low	CONTACT:	Michael Hurst (LPA) 01245 606739

COLCHESTER

	SITE NAME:	Former Church of Holy Trinity, Trinity Street	C14 and C15 church with C11 West tower built largely in Roman brick. Much restored in 1886 when a North aisle
	DESIGNATION:	Listed Building grade I, CA	was also added. The church is located in the centre of Colchester, with a small churchyard bounded by tall iron
	CONDITION:	Poor	railings and surrounded by pedestrian streets. Owned by the Council, it has been vacant for 4 or 5 years.
	OCCUPANCY:	Vacant/not in use	Community 360 group wish to lease the premises and
	PRIORITY CATEGORY:	C (New entry)	development plans include new facilities. Rainwater goods and drainage requires overhaul, roof structure requires
	OWNER TYPE:	Local authority	investigation and internal plaster appears cementitious; all of which are contributing to excessive damp.
oric England	LIST ENTRY NUMBER:	1169575	Contact: Sarah Morrison 01223 582723

© Historic ng

			110/0/0	Contact: Sarah Morrison 01223 582/23
	SITE NAME:	Ruins of Church of St Mary, North of Birch Hall, Birch	Small Norman church dated to C12. No longer used for worship. Now a roofless ruin with some structural	
		DESIGNATION:	Scheduled Monument and Listed Building grade II*	problems. Principally, the unconsolidated flint rubble walling is at risk. There is currently no public access to the site. A Conservation Management Plan has been
	A HE AL	CONDITION:	Very bad	completed, but no repair scheme has been agreed.
	A HALASS	OCCUPANCY:	N/A	
	Marken Marken	PRIORITY CATEGORY:	C (C)	
		OWNER TYPE:	Private	
	© Historic England	LIST ENTRY NUMBER:	1002144 and 1110898	Contact: David Kenny 01223 582760
		SITE NAME:	Municipal Water Tower "Jumbo", Balkerne Passage, Colchester	Monumental water tower, C19, decommissioned in the 1980s. Redundant building and local landmark. A feasibility study has been undertaken by the Colchester and North
	Santatatatat	DESIGNATION:	Listed Building grade II*, CA	East Essex Building Preservation Trust, and they have developed a project with the aim of securing repair and
		CONDITION:	Very bad	future publicly beneficial use. A condition survey and
		OCCUPANCY:	Vacant/not in use	temporary holding repairs have been completed in 2021 with Historic England Repair Grants for Heritage at Risk.
		PRIORITY CATEGORY:	C (C)	
		OWNER TYPE:	Commercial company	
	© Essex County Council	LIST ENTRY NUMBER:	1123669	Contact: Domenico D'Alessandro 01223 582742
	SITE NAME:	Barn south of Marks Tey Hall, Hall Chase, Barn south of Marks Tey Hall, A12, Marks Tey	A timber-framed barn of three bays with brick nogging infill and a clay tiled roof. Internally a crown post roof is in complete condition and two shuttered windows survive	
		DESIGNATION:	Listed Building grade II*	with the sliders in situ. The original purpose of the building is uncertain but the first floor was fitted out and used as a
	A DELLE	CONDITION:	Poor	granary at an early date. The building is now in a poor state of repair. Rotten timbers, missing tiles, concrete rendering
	Martin Contraction	OCCUPANCY:	Vacant/not in use	and lack of rainwater goods contribute to its condition.
		PRIORITY CATEGORY:	C (C)	The building has been sheeted, propped and mothballed. Discussions with owner and the Local Authority are
	OWNER TYPE:	Private	ongoing.	
	© Historic England			

© Historic England

Immediate risk of further rapid deterioration or loss of fabric; no

Immediate risk of further rapid deterioration or loss of fabric; solution agreed but not yet В implemented.

PRIORITY CATEGORIES

А

- C Slow decay; no solution agreed.

1224577

LIST ENTRY NUMBER:

 D Slow decay; solution agreed but F not yet implemented.
 E Under repair or in fair to good repair, but no user identified; or under threat of vacancy with no obvious new user (applicable only to buildings capable of beneficial use) use).

Repair scheme in progress and (where applicable) end use or user identified; or functionally redundant buildings with new use agreed but not yet implemented.

NOTE Last year's priority category is shown in brackets (otherwise, New Entry is noted).

Contact: Sheila Stones 01223 582716

- CA LB
- Conservation Area Listed Building Local Planning Authority National Park Registered Park and Garden Scheduled Monument LB Listed Building LPA Local Planning Autho NP National Park RPG Registered Park and 0 SM Scheduled Monumen UA Unitary Authority WHS World Heritage Site

HERITAGE AT RISK 2022 / EAST OF ENGLAND / COLCHESTER / EPPING FOREST



SITE NAME: Church of St Peter, North Hill, Colchester Listed Place of Worship grade DESIGNATION: II*, CA CONDITION: Very bad PRIORITY CATEGORY: B (B) OWNER TYPE: Religious organisation LIST ENTRY NUMBER: 1123570

C15 church, re-modelled C17 and with C19 alterations. Stone rubble with brick west tower of 1758, the upper two stages of which have rusticated quoins. The high-level stonework is in fair condition. Perimeter gutters are undersized and below ground drainage is inadequate. Movement in north porch. Plaster fall internally due to damp ingress. Nave and chancel roofs in need of very urgent repair. The congregation launched a major regeneration project in 2019 to address repairs and greater use. Working on reprioritising scheme.

Contact: Trudi Hughes 01223 582739

© Historic England

SITE NAME:	Tudor blockhouse 300m south of Mersea Stone,	East Mersea	
DESIGNATION:	Scheduled Monument	LIST ENTRY NUMBER:	1013832
CONDITION:	Extensive significant problems	TREND:	Declining
PRINCIPAL VULNERABILITY:	Coastal erosion	NEW ENTRY?:	No
OWNER TYPE:	Local authority	CONTACT:	Jess Tipper 01223 582769
SITE NAME:	Roman villa 450m south of Warren's Farm, Grea	it Tey	
DESIGNATION:	Scheduled Monument	LIST ENTRY NUMBER:	1013516
CONDITION:	Extensive significant problems	TREND:	Declining
PRINCIPAL VULNERABILITY:	Arable ploughing	NEW ENTRY?:	No
OWNER TYPE:	Commercial company	CONTACT:	David Kenny 01223 582760
SITE NAME:	Remains of St Mary the Virgin's Church, Virley		
DESIGNATION:	Scheduled Monument, LB grade II	LIST ENTRY NUMBER:	1019880
CONDITION:	Generally unsatisfactory with major localised problems	TREND:	Declining
PRINCIPAL VULNERABILITY:	Deterioration - in need of management	NEW ENTRY?:	No
OWNER TYPE:	Religious organisation	CONTACT:	David Kenny 01223 582760
SITE NAME:	Birch		
DESIGNATION:	Conservation Area, 6 LBs	NEW ENTRY?:	No
CONDITION:	Very bad	TREND:	Deteriorating
VULNERABILITY:	High	CONTACT:	Simon Cairns (LPA) 01206 508650

EPPING FOREST



© Historic England

	SITE NAME:	Essex Redoubt at Ongar Radio Station, North Weald Bassett / Bobbingworth	Late C19 redoubt consisting of early concrete structures and associated earthworks. Buildings at risk from failure of concrete and vandalism. Discussions with the owners and
	DESIGNATION:	Scheduled Monument	Local Planning Authority have centred on proposals to commission a Conservation Management Plan for beneficial
	CONDITION:	Poor	re-use of the site as an outdoor activity centre in the context of local development proposals. These discussions
	OCCUPANCY:	Vacant/not in use	have stalled and there has been no further progress.
	PRIORITY CATEGORY:	C (C)	
	OWNER TYPE:	Commercial company	
	LIST ENTRY NUMBER:	1018456	Contact: Jess Tipper 01223 582769

PRIORITY CATEGORIES

Immediate risk of further rapid deterioration or loss of fabric; no А

D

Е

- solution agreed. Immediate risk of further rapid deterioration or loss of fabric; В solution agreed but not yet implemented.
- C Slow decay; no solution agreed.
- Slow decay; solution agreed but F not yet implemented.

Under repair or in fair to good repair, but no user identified; or under threat of vacancy with no obvious new user (applicable only to buildings capable of beneficial use).

Repair scheme in progress and (where applicable) end use or user identified; or functionally redundant buildings with new use agreed but not yet implemented.

NOTE Last year's priority category is shown in brackets (otherwise, New Entry is noted).

- CA
- LB LPA
- Conservation Area Listed Building Local Planning Authority National Park
- NP RPG
- Registered Park and Garden Scheduled Monument SM
- UA Unitary Authority WHS World Heritage Site

HERITAGE AT RISK 2022 / EAST OF ENGLAND / EPPING FOREST

	SITE NAME:	Littlebury Farmhouse, Romford Road, Stanford Rivers	Timber-framed house of c1540 and earlier. A lean-to roof is not watertight and is in poor condition. The timber frame
	DESIGNATION:	Listed Building grade II*	is protected by ply sheeting. The building remains unoccupied and although gutters have been cleared and
	CONDITION:	Poor	vegetation cut back its condition continues to deteriorate. Discussions with owner and the Local Planning Authority
	OCCUPANCY:	Vacant/not in use	are ongoing.
	PRIORITY CATEGORY:	C (C)	
	OWNER TYPE:	Private	
rict Council	LIST ENTRY NUMBER:	1306771	Contact: Sheila Stones 01223 582716



LIST ENTRY NUMBER:

LIST ENTRY NUMBER:

1016618

1337250

C19 rectangular, barrel-vaulted brick structure with a smaller barrel-vaulted west 'transept'. Masonry has collapsed and there is extensive vegetation growth. Cracking is evident throughout the structure, with flattening to the head of the vault and extensive moisture ingress. A programme of tree clearance around the structure has been completed and repair proposals should be addressed once the future management of the site is clarified.

Contact: David Kenny 01223 582760

© Historic England

© Epping Forest Distric



© Historic England



	SITE NAME:	Quinan Stove, Waltham Abbey Royal Gunpowder Mills, Waltham Abbey	A technologically innovative building of 1935. Eighteen bays in length with steel hooped frames and longitudinal purlins. There is extensive evidence of steelwork corrosion and the
	DESIGNATION:	Scheduled Monument, 2 LBs, part in CA	roof and windows are deteriorating. Historic England Heritage at Risk Grant accepted in July 2018 and a project development phase to identify a suitable conservation
	CONDITION:	Very bad	strategy was successfully completed in 2019.Trials for repairs completed. Further more detailed evaluation
R	OCCUPANCY:	Vacant/not in use	required to establish most appropriate and viable
-	PRIORITY CATEGORY:	B (B)	conservation option.
	OWNER TYPE:	Charity (heritage)	
	LIST ENTRY NUMBER:	1016618	Contact: David Kenny 01223 582760
1	SITE NAME:	Church of St Nicholas, Willingale Road, Fyfield	Parish church dated to CI2. Central tower incorporating re-used Roman materials, but displaying problems with
-	DESIGNATION:	Listed Place of Worship grade II*	eroded quoins and open joints.
	CONDITION:	Poor	
- The	PRIORITY CATEGORY:	A (A)	
	OWNER TYPE:	Religious organisation	

© Historic England

SITE NAME:	A London mobilisation centre known as the North	Weald Redoubt, N	North Weald Bassett / Bobbingworth
DESIGNATION:	Scheduled Monument	LIST ENTRY NUMBER:	1018456
CONDITION:	Extensive significant problems	TREND:	Declining
PRINCIPAL VULNERABILITY:	Vandalism	NEW ENTRY ?:	No
OWNER TYPE:	Commercial company, multiple owners	CONTACT:	Jess Tipper 01223 582769

PRIORITY CATEGORIES

Immediate risk of further rapid deterioration or loss of fabric; no А

- solution agreed. Immediate risk of further rapid deterioration or loss of fabric; в solution agreed but not yet implemented.
- C Slow decay; no solution agreed.

Slow decay; solution agreed but F not yet implemented.

D

Е

Under repair or in fair to good repair, but no user identified; or under threat of vacancy with no obvious new user (applicable only to buildings capable of beneficial use).

Repair scheme in progress and (where applicable) end use or user identified; or functionally redundant buildings with new use agreed but not yet implemented.

NOTE Last year's priority category is shown in brackets (otherwise, New Entry is noted).

Contact: Trudi Hughes 01223 582739

ABBREVIATIONS

- CA
- LB LPA
- Conservation Area Listed Building Local Planning Authority National Park NP RPG
- Registered Park and Garden Scheduled Monument SM
- UA WHS

Unitary Authority World Heritage Site

HERITAGE AT RISK 2022 / EAST OF ENGLAND / EPPING FOREST / HARLOW / MALDON

	TOTEINGE INE / EITING TONEST / HAREOW / HAEDON		
SITE NAME:	Waltham Abbey Royal Gunpowder Factory, Walth	am Abbey	
DESIGNATION:	Scheduled Monument, 2 LBs, part in CA	LIST ENTRY NUMBER:	1016618
CONDITION:	Generally satisfactory but with significant localised problems	TREND:	Declining
PRINCIPAL VULNERABILITY:	Development requiring planning permission	NEW ENTRY ?:	No
OWNER TYPE:	Other not for profit group	CONTACT:	David Kenny 01223 582760
SITE NAME:	Lower Sheering, Sheering		
DESIGNATION:	Conservation Area, 4 LBs	NEW ENTRY?:	No
CONDITION:	Very bad	TREND:	Deteriorating
VULNERABILITY:	High	CONTACT:	Maria Kitts (LPA) 01992 564358
SITE NAME:	Nazeing and South Roydon, Nazeing / Roydon		
DESIGNATION:	Conservation Area, 49 LBs, SM	NEW ENTRY?:	No
CONDITION:	Optimal	TREND:	Deteriorating
VULNERABILITY:	High	CONTACT:	Maria Kitts (LPA) 01992 564358
SITE NAME:	Royal Gunpowder Factory, Waltham Abbey, Walth	ham Abbey	
DESIGNATION:	Conservation Area, 21 LBs, part in SM	NEW ENTRY?:	No
CONDITION:	Poor	TREND:	Deteriorating
VULNERABILITY:	Medium	CONTACT:	Maria Kitts (LPA) 01992 564358
SITE NAME:	Waltham Abbey		
DESIGNATION:	Conservation Area, 49 LBs, SM	NEW ENTRY?:	No
CONDITION:	Very bad	TREND:	No significant change
VULNERABILITY:	Medium	CONTACT:	Maria Kitts (LPA) 01992 564358
HARLOW			
SITE NAME:	Roman villa 500m north east of Harlowbury		
DESIGNATION:	Scheduled Monument	LIST ENTRY NUMBER:	1014738
CONDITION:	Extensive significant problems	TREND:	Declining
PRINCIPAL VULNERABILITY:	Arable ploughing	NEW ENTRY ?:	No
OWNER TYPE:	Mixed, multiple owners	CONTACT:	David Kenny 01223 582760

MALDON

	SITE NAME:	Creeksea Place, Ferry Road, Creeksea, Burnham-on-Crouch	Former Elizabethan courtyard house completed 1569, South range demolished 1740; east range rebuilt in C19.
	DESIGNATION:	Listed Building grade II*	Fine original garden walls and gateways. The house suffered from major structural problems and was extensively
	CONDITION:	Poor	propped. Historic England Repair Grant for Heritage at Risk awarded 2019. Final phase of urgent repairs and
	OCCUPANCY:	Part occupied/part in use	conservation work completed to CI6 range, now
	PRIORITY CATEGORY:	F (F)	complete. Condition of adjoining structures needs a careful review as roofs are in a poor condition.
	OWNER TYPE:	Private	
Historic England	LIST ENTRY NUMBER:	1123776	Contact: Trudi Hughes 01223 582739

©٢

- А
- Immediate risk of further rapid deterioration or loss of fabric; no solution agreed. Immediate risk of further rapid deterioration or loss of fabric; solution agreed but not yet implemented В
- implemented. C Slow decay; no solution agreed.

 D Slow decay; solution agreed but F not yet implemented.
 E Under repair or in fair to good repair, but no user identified; or under threat of vacancy with no obvious new user (applicable only to buildings capable of beneficial use) use).

Repair scheme in progress and (where applicable) end use or user identified; or functionally redundant buildings with new use agreed but not yet implemented.

NOTE Last year's priority category is shown in brackets (otherwise, New Entry is noted).

- CA Conservation Area LB Listed Building LPA Local Planning Authon NP National Park RPG Registered Park and 0 SM Scheduled Monumen UA Unitary Authority WHS World Heritage Site

- Conservation Area Listed Building Local Planning Authority National Park Registered Park and Garden Scheduled Monument

HERITAGE AT RISK 2022 / EAST OF ENGLAND / MALDON / TENDRING



© Historic England

© Histor

	SITE NAME:	Former Stow Maries Airfield, Flambirds Farm, Stow Maries, Cold Norton	Twenty-four surviving buildings of a World War I Royal Flying Corps airfield; the largest known surviving group of this kind, now owned by a Trust, who maintain a collection
ST.	DESIGNATION:	Listed Building grade II*, CA	of flying (replica) WWI aircraft and operate the site as a museum, visitor attraction, and operational private
	CONDITION:	Very bad	aerodrome. Urgent repairs are in progress or have been completed to some of the buildings, mainly with grants
	OCCUPANCY:	Part occupied/part in use	from Historic England, but a long term plan is needed for
	PRIORITY CATEGORY:	B (B)	the funding of future repairs and the use of all the buildings.
	OWNER TYPE:	Charity (heritage)	
	LIST ENTRY NUMBER:	1406155	Contact: Domenico D'Alessandro 01223 582742

	SITE NAME:	Wickham Bishops timber trestle railway viaduct, Wickham Bishops	The last surviving timber trestle railway bridge in England. It comprises two adjoining viaducts, one crossing the River Blackwater, the second the Wickham Mill leat. The
	DESIGNATION:	Scheduled Monument	structures were part of the Braintree to Maldon branch line, built to carry freight and passengers inland from the
	CONDITION:	Very bad	port at Maldon. The line was operational between 1848 and 1966 although it closed to passenger traffic in 1964.
and the could	OCCUPANCY:	Vacant/not in use	Although there were extensive repairs in the 1990's, many
	PRIORITY CATEGORY:	C (C)	timbers are suffering from rot and decay caused by damp, lack of maintenance and heavy tree growth across, and
er - suspr	OWNER TYPE:	Local authority	through, much of the monument.
oric England	LIST ENTRY NUMBER:	1002126	Contact: David Kenny 01223 582760

SITE NAME:	Woodham Walter Hall: an early C16 house and	its associated garden	earthworks, Woodham Walter
DESIGNATION:	Scheduled Monument, LB grade II	LIST ENTRY NUMBER:	1021442
CONDITION:	Generally unsatisfactory with major localised problems	TREND:	Declining
PRINCIPAL VULNERABILITY:	Scrub/tree growth	NEW ENTRY?:	No
OWNER TYPE:	Mixed, multiple owners	CONTACT:	David Kenny 01223 582760
SITE NAME:	Stow Maries World War One Aerodrome, Off Purleigh	Hackmans Lane to rea	ar of Flambirds Farm, Cold Norton /
DESIGNATION:	Conservation Area, LB grade II*	NEW ENTRY?:	No
CONDITION:	Very bad	TREND:	Improving
VULNERABILITY:	Low	CONTACT:	Tim Howson (LPA) 01621 875725
SITE NAME:	Woodfield Cottages Conservation Area, Heybri	dge, Maldon	
DESIGNATION:	Conservation Area	NEW ENTRY?:	Yes
CONDITION:	Poor	TREND:	Deteriorating
VULNERABILITY:	Medium	CONTACT:	Tim Howson (LPA) 01621 875725

TENDRING



D

Е

SITE NAME:	Martello Tower "D", 450 metres SSW of Clubhouse, Clacton Golf Course, Clacton on Sea	
DESIGNATION:	Scheduled Monument and Listed Building grade II	for ne the
CONDITION:	Poor	rer to
OCCUPANCY:	Vacant/not in use	rep
PRIORITY CATEGORY:	C (C)	
OWNER TYPE:	Private	
LIST ENTRY NUMBER:	1016553 and 1111524	Сс

One of 29 Martello towers originally built along the east past 1808-12, against the threat of French invasion. wned by Tendring District Council, but access is difficult ecause site sits partly within a private golf course. The prward battery was lost in the 1980s during construction of s. No internal access currently possible but uffers from water ingress and loss of England funded a feasibility study in 2015-6 District Council identify beneficial use and options are being reviewed.

© Historic England

	Scheduled Monument and Listed Building grade II	forward battery v new sea defences the monument su		
	Poor	render. Historic E to help Tendring I		
	Vacant/not in use	repair costs, and o		
GORY:	C (C)			
	Private			

Contact: Jess Tipper 01223 582769

PRIORITY CATEGORIES

Immediate risk of further rapid deterioration or loss of fabric; no А

- solution agreed. Immediate risk of further rapid deterioration or loss of fabric; В solution agreed but not yet implemented.
- C Slow decay; no solution agreed.
- Slow decay; solution agreed but F not yet implemented.
- Under repair or in fair to good repair, but no user identified; or under threat of vacancy with no obvious new user (applicable only to buildings capable of beneficial use).
- Repair scheme in progress and (where applicable) end use or user identified; or functionally redundant buildings with new use agreed but not yet implemented.

NOTE Last year's priority category is shown in brackets (otherwise, New Entry is noted).

- CA LB
- LPA
- Conservation Area Listed Building Local Planning Authority National Park NP RPG
 - Registered Park and Garden Scheduled Monument
- SM
- UA Unitary Authority WHS World Heritage Site

-CATINY	SITE NAME:	Martello Tower "E", 300 metres south west of junction of Marine Parade West and Wash Lane, Clacton on Sea	One of 29 Martello towers originally built along the east coast 1808-12, against the threat of French invasion. The forward battery was destroyed in1819. The tower contains a large water tank, inserted after 1935 when the tower
	DESIGNATION:	Scheduled Monument and Listed Building grade II	became incorporated into a holiday camp. Suffers from water ingress and loss of render. In March 2020, Tendring District Council received Historic England Repair Grants
	CONDITION:	Poor	for Heritage at Risk for urgent repairs to make the building safe and water-tight. Options for reuse are currently being
	OCCUPANCY:	Vacant/not in use	reviewed.
	PRIORITY CATEGORY:	C (C)	
© Historic England	OWNER TYPE:	Local authority	
	LIST ENTRY NUMBER:	1016554 and 1337150	Contact: Jess Tipper 01223 582769
	SITE NAME:	Spring Valley Mill, Spring Valley Lane, Ardleigh	C18 watermill, white weatherboarding over painted brick base. Beam engine of c1873 now gone but mill machinery
	DESIGNATION:	Listed Building grade II*	intact. Mill disused since1930s. Roofs leaking and building splitting apart. Front wall bulging and some of the
	CONDITION:	Very bad	weatherboarding is missing. These defects put the structure
	OCCUPANCY:	Vacant/not in use	and the machinery inside at serious risk. Investigation and urgent works to 'mothball' the building, with Historic
	PRIORITY CATEGORY:	B (B)	England Repair Grants for Heritage at Risk, have been
	OWNER TYPE:	Private	carried out. Final report to be reviewed with owner, his advisers and the Local Planning Authority as appropriate to
Al literative Forders d	LIST ENTRY NUMBER:	1112053	determine a viable way forward.
∋ Historic England		1112000	Contact: Domenico D'Alessandro 01223 582742
	SITE NAME:	Martello Tower "K", Kirby Road, Walton on the Naze, Frinton and Walton	One of 29 Martello towers originally built along the east coast 1808-12, against the threat of French invasion. Some internal alteration and problems arising from water ingress.
	DESIGNATION: CONDITION:	Scheduled Monument and Listed Building grade II	Pre-application discussions for domestic conversion commenced May 2014. Structural investigations have been undertaken and the principles of proposed domestic
		Poor	conversion have been agreed with Historic England. A scheme for domestic conversion has been discussed with
	OCCUPANCY:	Vacant/not in use	Historic England but has yet to be agreed and
	PRIORITY CATEGORY:	C (C)	implemented.
© Historic England	OWNER TYPE:	Private	
	LIST ENTRY NUMBER:	1016787 and 1111504	Contact: Jess Tipper 01223 582769
	SITE NAME:	Redoubt, Main Road, Harwich	Redoubt. 1808-1810. Brick and granite. Circular plan form
	DESIGNATION:	Listed Building grade II*, SM	with internal courtyard and brick vaulted chambers. Designed as bomb-proof fortification with effective artillery
	CONDITION:	Poor	power to withstand lengthy siege. Upper level contains batteries for ten 24-pounder guns. Dry moat revetment in
- Aller	OCCUPANCY:	Part occupied/part in use	brick. Suffering effects of excess water ingress, significant
1000	PRIORITY CATEGORY:	B (B)	loss of pointing to inner and outer moat walls; tar/cement render causing loss of brick facings. Some casemates
	OWNER TYPE:	Charity (heritage)	excessively damp in areas putting at risk collections. Harwich Society investigating and working up a repair and
	LIST ENTRY NUMBER:	1187916	conservation strategy.
© Copyright of HE			Contact: Trudi Hughes 01223 582739
	SITE NAME:	Beacon Hill Fort, Harwich	Ruined coastal artillery fortification of late C19; refortified
	DESIGNATION:	Scheduled Monument, part in CA	during the two World Wars. Fabric at risk from failure of concrete, water ingress and vandalism. Monument is in split ownership. Historic England continues to liaise with
- Velan	CONDITION:	Poor	Tendring District Council, private owners and interested
The second se			third parties over potential new uses. New private owner
the same	OCCUPANCY:	N/A	third parties over potential new uses. New private owner in 2018 and vegetation clearance begun.

© Historic England

PRIORITY CATEGORIES

- Immediate risk of further rapid deterioration or loss of fabric; no А
- Immediate risk of further rapid deterioration or loss of fabric; solution agreed but not yet В implemented.
- C Slow decay; no solution agreed.

PRIORITY CATEGORY:

LIST ENTRY NUMBER:

OWNER TYPE:

D

Е

Slow decay: solution agreed but F not yet implemented. Under repair or in fair to good repair, but no user identified; or under threat of vacancy with no obvious new user (applicable only to buildings capable of beneficial use) use).

C (C)

1018958

Mixed, multiple owners

- Repair scheme in progress and (where applicable) end use or user identified; or functionally redundant buildings with new use agreed but not yet implemented.
- NOTE Last year's priority category is shown in brackets (otherwise, New Entry is noted).

Contact: Jess Tipper 01223 582769

- CA Conservation Area LB Listed Building LPA Local Planning Authon NP National Park RPG Registered Park and 0 SM Scheduled Monumen UA Unitary Authority WHS World Heritage Site Conservation Area Listed Building Local Planning Authority National Park Registered Park and Garden Scheduled Monument

HERITAGE AT RISK 2022 / EAST OF ENGLAND / TENDRING

	SITE NAME:	St Osyth's Priory, St. Osyth	Remains of an Augustinian priory founded before I			
	designation:	Scheduled Monument and Listed Buildings - 3 grade I; 3 grade II*; 6 grade II, 6 LBs, part in RPG grade II, CA	post-Dissolution mansion incorporating monastic rem The 'ruined range' was repaired with Historic England in 2013-15. Repairs to the Baliff's Cottage and adjoining range were completed in 2017. In 2016 planning permission was approved for conversion to a wedding	e' was repaired with Historic England gran irs to the Baliff's Cottage and adjoining bleted in 2017. In 2016 planning		
Part Contractory of the	CONDITION:	Poor	venue and reside	ntial enabling development within the Darcy House are currently underway in		
	OCCUPANCY:	Part occupied/part in use	relation to the w	edding venue and comprehensive repairs		
	PRIORITY CATEGORY:	IORITY CATEGORY: F (F)		to the Gatehouse are in progress, together with its conversion to provide wedding guest accommodation.		
© Historic England	OWNER TYPE:	Private				
	LIST ENTRY NUMBER:	1002193 and 1337158; 1337159; 1111495; 1308972; 1337160; 1166310; 1111468; 1111496; 1111460; 1111462; 1111466; 1111467	Contact: Sheila S	tones 01223 582716		
	SITE NAME:	Thorrington Tide Mill and attached Dam Wall to north West, Mill Lane, Thorrington	marshes betweer pond, now filled	Mill stands sentinel in the Essex salt n the end of Alresford Creek and the Mills by the Tenpenny brook. There has been a		
	DESIGNATION:	Listed Building grade II*	mill on this site for dates from 1831.	or many centuries, the current structure It formerly worked in conjunction with a		
, TI	CONDITION:	Poor	companion wind	mill which blew down in 1869. In 1974 the I by Essex County Council from the then		
	OCCUPANCY:	Vacant/not in use	owner. The Cou	nty Council restored the mill to working		
	PRIORITY CATEGORY:	C (C)	order in 1990, and opened it to the public in 1993. evidence of rot in the wheel pit and leakage of wate			
	OWNER TYPE:	Private, multiple owners	by.			
© Historic England	LIST ENTRY NUMBER:	1265152	Contact: Sarah №	1orrison 01223 582723		
	SITE NAME:	Church of St Michael, The Street, Frinton and Walton	A substantial late medieval church of flint and stone rub much restored in the C19. The building suffers from subsidence at the east end of the chancel, resulting in substantial cracks in the walls and at the junction of the chancel roof and the east gable. Structural movement continues, with previously repaired areas cracking again Monitoring, soil investigation and analysis have been car			
PIA	DESIGNATION:	Listed Place of Worship grade II*, CA				
	CONDITION:	Poor				
	PRIORITY CATEGORY:	A (A)	out for repair op	tions to be considered by the PCC.		
	OWNER TYPE:	Religious organisation				
© Historic England	LIST ENTRY NUMBER:	500	Contact: Trudi H	lughes 01223 582739		
SITE NAME:	Crop mark site so	outh of Ardleigh, Ardleigh				
DESIGNATION:	Scheduled Monun	nent	LIST ENTRY NUMBER:	1002146		
CONDITION:	Generally unsatisf problems	actory with major localised	TREND:	Declining		
PRINCIPAL VULNERABILITY:	Arable ploughing		NEW ENTRY?:	No		
OWNER TYPE:	Mixed, multiple owners		CONTACT:	David Kenny 01223 582760		
SITE NAME:	The Dovercourt	lighthouses and causeway, Harwich				
DESIGNATION:	Scheduled Monun	nent	LIST ENTRY NUMBER:	1017200		
CONDITION:	Generally unsatisf problems	actory with major localised	TREND:	Declining		
PRINCIPAL VULNERABILITY:	Other		NEW ENTRY?:	No		
			CONTACT:	Jess Tipper 01223 582769		

PRIORITY CATEGORIES

Immediate risk of further rapid deterioration or loss of fabric; no А

- B Immediate risk of further rapid deterioration or loss of fabric; solution agreed.
 C Slow decay; no solution agreed.

 D Slow decay; solution agreed but F not yet implemented.
 E Under repair or in fair to good repair, but no user identified; or under threat of vacancy with no obvious new user (applicable only to buildings capable of beneficial use) use).

Repair scheme in progress and (where applicable) end use or user identified; or functionally redundant buildings with new use agreed but not yet implemented.

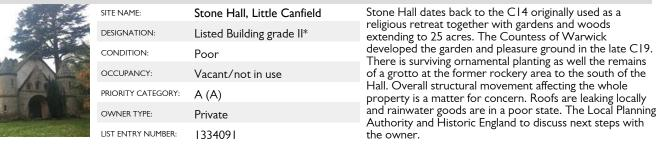
NOTE Last year's priority category is shown in brackets (otherwise, New Entry is noted).

- CA Conservation Area LB Listed Building LPA Local Planning Authon NP National Park RPG Registered Park and 0 SM Scheduled Monumen UA Unitary Authority WHS World Heritage Site Conservation Area Listed Building Local Planning Authority National Park Registered Park and Garden Scheduled Monument

HERITAGE AT RISK 2022 / EAST OF ENGLAND / TENDRING / UTTLESFORD

TIERTAGE AT RISK 2022 / EAS			
SITE NAME:	Beacon Hill Fort: a late 19th and 20th century coast	al artillery fortifica	ation, Harwich
DESIGNATION:	Scheduled Monument, part in CA	LIST ENTRY NUMBER:	1018958
CONDITION:	Extensive significant problems	TREND:	Declining
PRINCIPAL VULNERABILITY:	Deterioration - in need of management	NEW ENTRY?:	No
OWNER TYPE:	Mixed, multiple owners	CONTACT:	Jess Tipper 01223 582769
SITE NAME:	Clacton Seafront, Clacton-on-Sea		
DESIGNATION:	Conservation Area, 6 LBs, RPG grade II, SM	NEW ENTRY?:	No
CONDITION:	Very bad	TREND:	Improving
VULNERABILITY:	Medium	CONTACT:	William Fuller (LPA) 01255 686188
SITE NAME:	Dovercourt, Harwich		
DESIGNATION:	Conservation Area, 6 LBs, part in SM	NEW ENTRY?:	No
CONDITION:	Very bad	TREND:	Deteriorating significantly
VULNERABILITY:	Medium	CONTACT:	William Fuller (LPA) 01255 686188
SITE NAME:	St Osyth, St. Osyth		
DESIGNATION:	Conservation Area, 59 LBs, part in RPG grade II, SM	NEW ENTRY?:	No
CONDITION:	Poor	TREND:	Deteriorating
VULNERABILITY:	Medium	CONTACT:	William Fuller (LPA) 01255 686188
SITE NAME:	Thorpe-le-Soken		
DESIGNATION:	Conservation Area, 24 LBs, part in RPG grade II	NEW ENTRY?:	No
CONDITION:	Fair	TREND:	Deteriorating
VULNERABILITY:	High	CONTACT:	William Fuller (LPA) 01255 686188
SITE NAME:	Thorpe-le-Soken Station and Maltings, Thorpe-le-So	ken	
DESIGNATION:	Conservation Area, LB grade II	NEW ENTRY?:	No
CONDITION:	Very bad	TREND:	Deteriorating significantly
VULNERABILITY:	High	CONTACT:	Derek Walker (LPA) 01255 686146

UTTLESFORD



© Historic England



© Historic England

PRIORITY CATEGORIES

- Immediate risk of further rapid deterioration or loss of fabric; no
- solution agreed. Immediate risk of further rapid В deterioration or loss of fabric; solution agreed but not yet implemented.
- C Slow decay; no solution agreed.
- Slow decay; solution agreed but F not yet implemented.

SITE NAME:

DESIGNATION:

CONDITION:

OCCUPANCY:

OWNER TYPE:

D

Е

PRIORITY CATEGORY:

LIST ENTRY NUMBER:

Windmill, Thaxted

Vacant/not in use

Charity (heritage)

Very bad

1112153

B (B)

Listed Building grade II*, CA

- Under repair or in fair to good repair, but no user identified; or under threat of vacancy with no obvious new user (applicable only to buildings capable of beneficial use)
- Repair scheme in progress and (where applicable) end use or user identified; or functionally redundant buildings with new use agreed but not yet implemented.
- NOTE Last year's priority category is shown in brackets (otherwise. New Entry is noted).

Contact: Trudi Hughes 01223 582739

development work proceeding.

Contact: Domenico D'Alessandro 01223 582742

carried out. Extensive damp internally from eroded brickwork, open joints, causing widespread mould on

Red brick tower windmill built in 1804 for John Webb. A

full survey with budget costs for repairs has recently been

internal walls, deflection in one of the main floor beams

with decaying ends housed in the brickwork. The Trust have installed temporary propping and are working to raise funds for an urgent first phase of work to restore structural

integrity and excess moisture leakage through the walls.

Successful Expression of Interest and Heritage Fund

- Conservation Area Listed Building CA LB
- I PA
- Local Planning Authority National Park NP
- RPG
- Registered Park and Garden Scheduled Monument SM
- ΪA Unitary Authority World Heritage Site WHS

HERITAGE AT RISK 2022 / EAST OF ENGLAND / UTTLESFORD

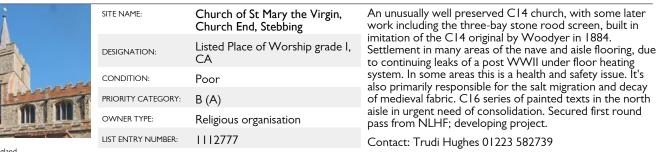
	SITE NAME:	Tilty Mill, Tilty	Watermill, early C18. Milling machinery intact. Evidence of
	DESIGNATION:	Listed Building grade II*	major structural failure which is endangering interior features. The Local Authority served an Urgent Works
	CONDITION:	Very bad	Notice in 2018 to make the building wind and watertight. This has now been complied with, however a
	OCCUPANCY:	Vacant/not in use	comprehensive programme of repairs is needed.
	PRIORITY CATEGORY:	A (A)	Discussions continue between Historic England and the Local Authority in relation to the preparation of a full
	OWNER TYPE:	Private	schedule of repairs and service of a Repairs Notice.
	LIST ENTRY NUMBER:	222	Contact: Will Fletcher 01223 582710

© Historic England



	SITE NAME:	The Street, Manuden rebuilt in	Church with probable C12 origins. Largely demolished and rebuilt in the 1860s. Constructed from flint rubble with
	DESIGNATION:	Listed Place of Worship grade II*, CA	stone dressings and a tile roof. Shingled spire showing signs of loss and curling of shingles; north transept (vestry) roof tiles are slipping. The latter are over a C15 roof structure
	CONDITION:	Poor	with plastered ceiling and there is mould growth on the western part of the ceiling, which is indicative of a leaking
	PRIORITY CATEGORY:	A (A)	roof. Patch repairs secured. Tiles slipping elsewhere. The
	OWNER TYPE:	Religious organisation	parish are reconsidering priorities and how to progress the project.
	LIST ENTRY NUMBER:	1233999	Contact: Trudi Hughes 01223 582739

© Historic England



© Historic England

SITE NAME:	Romano-Celtic temple 400m south of Dell's Farm, Great Chesterford		
DESIGNATION:	Scheduled Monument	LIST ENTRY NUMBER:	1017453
CONDITION:	Generally satisfactory but with significant localised problems	TREND:	Declining
PRINCIPAL VULNERABILITY:	Arable ploughing	NEW ENTRY?:	No
OWNER TYPE:	Commercial company	CONTACT:	David Kenny 01223 582760
SITE NAME:	Site of Waltham Hall, Takeley		
DESIGNATION:	Scheduled Monument	LIST ENTRY NUMBER:	1002161
CONDITION:	Extensive significant problems	TREND:	Declining
PRINCIPAL VULNERABILITY:	Arable ploughing	NEW ENTRY?:	No
OWNER TYPE:	Commercial company	CONTACT:	David Kenny 01223 582760
-	SITE NAME: Easton Lodgo Little Easton	Edwardian garde	ns designed by Harold Peto c1902



SITE NAME: Easton Lodge, Little Easton Edwardian gardens designed by Harold Peto c1902, incorporating a late CI7/early CI8 grove. The fire damaged house was demolished in 1950. Converted Registered Park and Garden DESIGNATION: grade II, 3 LBs service buildings and infill development remain. Built structures within the garden have deteriorated. Ownership Generally satisfactory but with CONDITION: is split between private owners of houses and an significant localised problems investment company. Under a lease, the Gardens of Easton VUI NERABII ITY-High Lodge Preservation Trust maintains parts of the gardens, continuing incremental restoration and opening to the TREND: Stable public in a limited manner. No Conservation Management Plan exists and there is uncertainty about the gardens' NEW ENTRY ?: No future. OWNER TYPE: Private, multiple owners LIST ENTRY NUMBER: 1001484 Contact: Christopher Laine 020 7973 3473

PRIORITY CATEGORIES

© Historic England

- Immediate risk of further rapid deterioration or loss of fabric; no
- solution agreed. Immediate risk of further rapid В deterioration or loss of fabric; solution agreed but not yet implemented.
- C Slow decay; no solution agreed.
- Slow decay; solution agreed but F not yet implemented.

D

Е

- Under repair or in fair to good repair, but no user identified; or under threat of vacancy with no obvious new user (applicable only to buildings capable of beneficial use)
- Repair scheme in progress and (where applicable) end use or user identified; or functionally redundant buildings with new use agreed but not yet implemented.

NOTE
Last year's priority category is
shown in brackets (otherwise,
New Entry is noted).

- Conservation Area Listed Building CA LB
- I PA
- Local Planning Authority National Park NP
- RPG
- Registered Park and Garden Scheduled Monument SM
- UÁ Unitary Authority World Heritage Site WHS

ESSEX (OFF)

SITE NAME:	London, The Nore
DESIGNATION:	Protected Wreck Site
CONDITION:	Extensive significant problems
VULNERABILITY:	High
TREND:	Declining
PRIORITY CATEGORY:	E (E)
OWNER TYPE:	Government or agency
LIST ENTRY NUMBER:	1000088

The London was a Second Rate 'Large Ship' built in Chatham in 1654 during the Interregnum, participated in the First Dutch War (1652-4) and later formed part of an English Squadron sent to collect Charles II from the Netherlands and restore him to the throne. The London blew-up on passage from Chatham in March 1665. The site is regularly visited and it has been noted that sediment continues to erode away, exposing new structures and artefacts. A diver tracked survey project, funded by Historic England, was conducted in 2021 to enable an enhanced site plan to be produced.

Contact: Hefin Meara 07879 113318

© Historic England

HERTFORDSHIRE

BROXBOURNE

SITE NAME:	Hell Wood moated site and enclosure		
DESIGNATION:	Scheduled Monument	LIST ENTRY NUMBER:	1010746
CONDITION:	Generally satisfactory but with significant localised problems	TREND:	Declining
PRINCIPAL VULNERABILITY:	Animal burrowing - moderate	NEW ENTRY?:	Yes
OWNER TYPE:	Private	CONTACT:	Jess Tipper 01223 582769
SITE NAME:	Perrior's Manor moated site and fishpond		
DESIGNATION:	Scheduled Monument	LIST ENTRY NUMBER:	1010747
CONDITION:	Generally unsatisfactory with major localised problems	TREND:	Declining
PRINCIPAL VULNERABILITY:	Scrub/tree growth	NEW ENTRY?:	Yes
OWNER TYPE:	Private	CONTACT:	Jess Tipper 01223 582769
SITE NAME:	Churchgate		
DESIGNATION:	Conservation Area, 23 LBs	NEW ENTRY?:	No
CONDITION:	Poor	TREND:	No significant change
VULNERABILITY:	High	CONTACT:	Colin Haigh (LPA) 01992 785555 ext: 5951
SITE NAME:	Wormley		
DESIGNATION:	Conservation Area, 12 LBs	NEW ENTRY?:	No
CONDITION:	Very bad	TREND:	No significant change
VULNERABILITY:	High	CONTACT:	Colin Haigh (LPA) 01992 785555 ext: 5951

DACORUM

	SITE NAME:	The Grotto, the Tomb, and the Tunnel at Ashridge Management College (100 metres to south of the Chapel), Little Gaddesden	A garden feature, known also as "The Souterrain", executed 1813-1821 by Wyatville to a design by Repton (who laid out the garden). The "tomb" is of the Duke of Bridgewater's favourite horse, and adjoins the Tunnel,
	DESIGNATION:	Listed Building grade II*, RPG grade II*	which is lined with flint on a structural iron grid. The latter is corroding, causing the flints to fall out, and making the tunnel unsafe, and forcing its closure. In 2022, Historic
	CONDITION:	Poor	England is working with the owner of the structure to develop a scheme for its repair and eventual re-opening to
	OCCUPANCY:	N/A	the public.
	PRIORITY CATEGORY:	A (A)	
	OWNER TYPE:	Educational (independent)	
	LIST ENTRY NUMBER:	1174274	Contact: Lynette Fawkes 01223 582751

© Historic England

- PRIORITY CATEGORIES
- Immediate risk of further rapid deterioration or loss of fabric; no А
- solution agreed. Immediate risk of further rapid deterioration or loss of fabric; В solution agreed but not yet implemented.
- C Slow decay; no solution agreed.
- D Slow decay; solution agreed but F not yet implemented. Under repair or in fair to good repair, but no user identified; or under threat of vacancy with no Е

obvious new user (applicable only to buildings capable of beneficial use).

Repair scheme in progress and (where applicable) end use or user identified; or functionally redundant buildings with new use agreed but not yet implemented.

NOTE Last year's priority category is shown in brackets (otherwise, New Entry is noted).

- CA LB
- LPA
- Conservation Area Listed Building Local Planning Authority National Park NP RPG
- Registered Park and Garden Scheduled Monument
- SM
- UA Unitary Authority WHS World Heritage Site

EAST HERTFORDSHIRE

EAST HERTFORDSHIRE			
© East Hertfordshire District Council	SITE NAME:	Johnston Monument at Gilston Parish Church at south west Corner of Churchyard, Gilston Lane, Gilston	Monument. 1923, Carved stone crucifixion group. Christ carved in relief on tapering cross with slightly tapered arms. In fine letter cutting on cubic base-block an inscription in memory of Geoffrey Stewart Johnston killed in Flanders
	DESIGNATION:	Listed Building grade I	1915. An outstanding monumental group with distinctive relief figure-carving and fine letter cutting. Part of a group
	CONDITION:	Poor	with the medieval parish church. The top of the cross has separated from the base and is currently lying separately
	OCCUPANCY:	N/A	within the graveyard. Parish considering sources of fund
	PRIORITY CATEGORY:	C (C)	raising.
	OWNER TYPE:	Religious organisation	
	LIST ENTRY NUMBER:	1101277	Contact: Lynette Fawkes 01223 582751
	SITE NAME:	Remains of old church tower of St Mary and All Saints Church, Thundridge	Ruinous C15 west tower belonging to the C11 to C12 church of St Mary and All Saints. Flint rubble with some dressings; a Romanesque doorway has been reset within
and the second s	DESIGNATION:	Listed Building grade II*, SM	the blocking of the chancel arch. The church was demolished in I 853; only the tower remains substantially
	CONDITION:	Poor	above ground. The site suffers from decay, vandalism and anti-social behaviour but blocking of the tower has reduced
	OCCUPANCY:	N/A	incidence of vandalism. In redundancy process. Discussions
	PRIORITY CATEGORY:	C (C)	have commenced to establish a trust to manage the site locally.
Q Mintonio Fachard	OWNER TYPE:	Religious organisation	
© Historic England	LIST ENTRY NUMBER:	1077953	Contact: David Kenny 01223 582760
	SITE NAME:	Remains of St Mary and All Saints, Old Church Lane, Thundridge	The church was demolished in 1853; only the separately listed three-stage tower (see separate entry for remains of old church tower) remains substantially above ground
	DESIGNATION:	Scheduled Monument, LB grade II*, part in RPG grade II*	within the scheduled churchyard and adjacent manorial moated site. The rest of the church (demolished to foundation level) and the churchyard wall are scheduled,
	CONDITION:	Very bad	with much of the churchyard wall now lost. Buried archaeological remains are also considered to be at risk
	OCCUPANCY:	N/A	from vandalism and anti-social behaviour. Discussions
	PRIORITY CATEGORY:	C (C)	regarding local management commenced spring 2019.
© Historic England	OWNER TYPE:	Religious organisation	
	LIST ENTRY NUMBER:	1012268	Contact: David Kenny 01223 582760

SITE NAME:	Roman site near railway station, Braughing / Stando	n	
DESIGNATION:	Scheduled Monument, part in CA	LIST ENTRY NUMBER:	1005249
CONDITION:	Extensive significant problems	TREND:	Declining
PRINCIPAL VULNERABILITY:	Natural erosion - extensive	NEW ENTRY?:	No
OWNER TYPE:	Mixed, multiple owners	CONTACT:	David Kenny 01223 582760
SITE NAME:			
SITE NAME:	Baroque garden in Grotto Wood, Hertingfordbury		
DESIGNATION:	Scheduled Monument	LIST ENTRY NUMBER:	1020293
		LIST ENTRY NUMBER:	1020293 Declining
DESIGNATION:	Scheduled Monument Generally satisfactory but with significant localised		

PRIORITY CATEGORIES

- implemented. C Slow decay; no solution agreed.

 A Immediate risk of further rapid deterioration or loss of fabric; no solution agreed.
 B Immediate risk of further rapid deterioration or loss of fabric; solution agreed but not yet implemented.
 C Slow decay: no solution agreed. use).

Repair scheme in progress and (where applicable) end use or user identified; or functionally redundant buildings with new use agreed but not yet implemented.

NOTE Last year's priority category is shown in brackets (otherwise, New Entry is noted).

- CA Conservation Area LB Listed Building LPA Local Planning Authon NP National Park RPG Registered Park and 0 SM Scheduled Monumen UA Unitary Authority WHS World Heritage Site
- Conservation Area Listed Building Local Planning Authority National Park Registered Park and Garden Scheduled Monument

HERITAGE AT RISK 2022 / EAST OF ENGLAND / EAST HERTFORDSHIRE / NORTH HERTFORDSHIRE

SITE NAME:	Thundridgebury moated enclosure and associated remains of Thundridgebury House, St Mary and All Saints' Church and graveyard, Thundridge					
DESIGNATION:	Scheduled Monu grade II*	Scheduled Monument, LB grade II*, part in RPG grade II*		1012268		
CONDITION:	Generally satisfactory but with significant localised problems		TREND:	Declining		
PRINCIPAL VULNERABILITY:	Deterioration - ir	Deterioration - in need of management		No		
OWNER TYPE:	Mixed, multiple c	Mixed, multiple owners		David Kenny 01223 582760		
	SITE NAME:	Panshanger, Hertingfordbury / Hertford	for early C19 co	C18-early C19 landscape park laid out by Humphry Rept for early C19 country house (demolished mid C20),		
	DESIGNATION:	Registered Park and Garden grade II*, 6 LBs	utilising the Mimram valley and earlier C18 landscape by Lancelot 'Capability' Brown at Cole Green. Phased mine extraction since the 1990s has impacted landscape			
	CONDITION:	Generally satisfactory but with significant localised problems	character, key vi features including	character, key views and the condition of landscape features including gardens, water bodies and woodland. A new Parkland Management Plan will identify priorities for		
	VULNERABILITY:	High	restoration and inform sympathetic development and stewardship of the site as a country park and nature reserve. Most of the site is now open to the public.			
	TREND:	Improving				
© Historic England	NEW ENTRY?:	No				
	OWNER TYPE:	Mixed, multiple owners				
	LIST ENTRY NUMBER:	1000916	Contact: Christo	Contact: Christopher Laine 020 7973 3473		

HERTFORDSHIRE / ESSEX

EAST HERTFORDSHIRE / EPPING FOREST

© Historic England	SITE NAME:	Briggens, Hunsdon / Roydon / Stanstead Abbots	Early C18 landscape park retaining features designed by Charles Bridgeman c1720, and focussed on a C18 and later
	DESIGNATION:	Registered Park and Garden grade II, 7 LBs	country house set within early C20 Edwardian pleasure grounds designed by Lord Hunsdon. The site is in divided ownership with the majority of the parkland in use as a golf
	CONDITION:	Extensive significant problems	course until recently. Built structures are unoccupied and multiple key features are in very poor condition, including
	VULNERABILITY:	High	Bridgeman's formal water bodies, the arboretum, pleasure
	TREND:	Declining	ground shrubberies, the C18 walled garden, the avenue along the C19 Roydon drive, and the C19 and early C20
	NEW ENTRY?:	No	entrance lodges.
	OWNER TYPE:	Mixed, multiple owners	
	LIST ENTRY NUMBER:	1001705	Contact: Christopher Laine 020 7973 3473

HERTFORDSHIRE

NORTH HERTFORDSHIRE



© Historic England

	SITE NAME:	North Hertfordshire Masonic Lodge (the Cloisters), Barrington Road	Built i psych WH (
	DESIGNATION:	Listed Building grade II*, CA	idiosy to ma	
	CONDITION:	Very bad	but no Hertf buildi deter are cu	
	OCCUPANCY:	Occupied/in use		
	PRIORITY CATEGORY:	A (A)		
	OWNER TYPE:	Private		
	LIST ENTRY NUMBER:	1102019	Conta	

in 1906-7 as a residential school of ethics and hology based on Arts and Crafts principles. Architect Cowlishaw, a follower of William Morris. Highly yncratic design incorporating a philosophical approach aterials with both traditional and progressive themes, now costly to maintain. Currently the North fordshire Masonic Lodge, but with much of the ling unused. Problems of internal and external rioration due to rainwater penetration. The owners currently exploring sources of funding for repairs.

Contact: Domenico D'Alessandro 01223 582742

PRIORITY CATEGORIES

- Immediate risk of further rapid deterioration or loss of fabric; no А
- solution agreed. Immediate risk of further rapid deterioration or loss of fabric; в solution agreed but not yet implemented.
- C Slow decay; no solution agreed.
- D Slow decay; solution agreed but F not yet implemented.

Е

Under repair or in fair to good repair, but no user identified; or under threat of vacancy with no obvious new user (applicable only to buildings capable of beneficial use).

Repair scheme in progress and (where applicable) end use or user identified; or functionally redundant buildings with new use agreed but not yet implemented.

NOTE Last year's priority category is shown in brackets (otherwise, New Entry is noted).

- CA
- LB LPA
- Conservation Area Listed Building Local Planning Authority National Park NP RPG
 - Registered Park and Garden Scheduled Monument
- SM
- UA Unitary Authority WHS World Heritage Site
- 26

HERITAGE AT RISK 2022 / EAST OF ENGLAND / NORTH HERTFORDSHIRE



-	SITE NAME:	Ruins of Church of St Etheldreda, Chesfield, Graveley	Former C14 church of St Etheldreda, part demolished in 1750. Now a roofless ruin in a private garden.
	DESIGNATION:	Scheduled Monument and Listed Building grade II*	Unconsolidated flint rubble. Wall facing is being lost. A building survey was undertaken in 2017, fabric subject to slow deterioration.
ちょうに	CONDITION:	Poor	
	OCCUPANCY:	N/A	
	PRIORITY CATEGORY:	C (C)	
	OWNER TYPE:	Private	
	LIST ENTRY NUMBER:	1003542 and 1102564	Contact: Jess Tipper 01223 582769

© Historic England



SITE NAME:	Knebworth House, Knebworth	Knebworth House comprises the remains of a C16
DESIGNATION:	Listed Building grade II*, RPG grade II*, CA	courtyard house with a C19 Gothic style remodelling in cement render, now extensively deteriorated. Despite a continuing campaign of repairs with grants from Historic
CONDITION:	Poor	England, much work remains to be done. The most recent projects were the 'Watchman's Tower' range completed in
OCCUPANCY:	Occupied/in use	2019 and the north-west turret completed in 2021.
PRIORITY CATEGORY:	A (A)	
OWNER TYPE:	Charity (heritage)	
LIST ENTRY NUMBER:	1102767	Contact: Domenico D'Alessandro 01223 582742

© Historic England





SITE NAME:	Minsden Chapel, Whitwell Road, Langley	Ruined remains of a small C14 two-cell church with bellcote. Built of flint rubble with stone dressings, plastered
DESIGNATION:	Scheduled Monument and Listed Building grade II	externally. Probably a ruin by end of C17. Church was dedicated to St Nicholas. Inspection showed loss of voussoirs from openings and general erosion of fabric
CONDITION:	Poor	which requires consolidation. The church has now been declared redundant and is in private hands. A condition
OCCUPANCY:	N/A	survey was completed in 2021 and a major repair grant
PRIORITY CATEGORY:	F (D)	awarded by Natural England in 2021. The repair scheme is in progress, to be completed by late 2022.
OWNER TYPE:	Private	
LIST ENTRY NUMBER:	1003543 and 1347462	Contact: Jess Tipper 01223 582769

SITE NAME:
DESIGNATION
CONDITION:
OCCUPANCY
PRIORITY CAT
OWNER TYPE



© Historic England



	SITE NAME:	Church of St Mary, Church Street, Baldock	Prominently sited parish church dating from the C13, with C14 and C15 alterations and additions. Some C19
	DESIGNATION:	Listed Place of Worship grade I, CA	restoration. Tower spire C19. Tower, with nave and chancel, north and south aisles and porches. Nave and south aisle roofs are leaking. Some flint facework on south
rae	CONDITION:	Poor	aisle and to south porch is loose. Parish fund raising. Hoping to start work late May 2022.
	PRIORITY CATEGORY:	B (B)	rioping to start work later lay 2022.
	OWNER TYPE:	Religious organisation	
	LIST ENTRY NUMBER:	3476	Contact: Kate Marchant 01223 582773

© Barker & Associates LLF

PRIORITY CATEGORIES

- Immediate risk of further rapid deterioration or loss of fabric; no А
- solution agreed. Immediate risk of further rapid deterioration or loss of fabric; В solution agreed but not yet implemented.
- C Slow decay; no solution agreed.
- Slow decay; solution agreed but F not yet implemented.

D

Е

Under repair or in fair to good repair, but no user identified; or under threat of vacancy with no obvious new user (applicable only to buildings capable of beneficial use)

Repair scheme in progress and (where applicable) end use or user identified; or functionally redundant buildings with new use agreed but not yet implemented.

NOTE Last year's priority category is shown in brackets (otherwise, New Entry is noted).

- CA LB
- LPA
- Conservation Area Listed Building Local Planning Authority National Park NP
- RPG Registered Park and Garden Scheduled Monument
- SM
- UA Unitary Authority WHS World Heritage Site

HERITAGE AT RISK 2022 / EAST OF ENGLAND / NORTH HERTFORDSHIRE

	SITE NAME:	Church of St Mary, Mill Lane, Ashwell	C14 church (completed 1381). C15 north porch and aisle windows. Ashwell stone and flint rubble with red brick.
	DESIGNATION: Listed Place of Wo	Listed Place of Worship grade I, CA	Low pitched slate roofs behind parapets. West tower is of four stages and has deeply projecting, stepped-angle buttresses. Contains nationally important medieval graffiti
1 Carlos	CONDITION:	Very bad	co-eval with tower. Primary issue is the dramatic decay to the clunch on the tower, and the north aisle roof covering
	PRIORITY CATEGORY:	A (A)	is nearing the end of its life. Parish worked up conservation
	OWNER TYPE:	Religious organisation	options using an Historic England Covid-19 grant. Revised bid to be submitted to the National Lottery Heritage Fund.
aland	LIST ENTRY NUMBER:	1102715	Contact: Trudi Hughes 01223 582739

© Historic England

SITE NAME:	Church of St Vincent, Caldecote Road, Newnham	Parish Church, some of nave walling possibly C12. Chancel rebuilt or lengthened early C13; South aisle and west
DESIGNATION:	Listed Place of Worship grade II*, CA	tower c1340 or earlier. 1420-40 repairs by John of Wheathampstead, Abbot of St. Albans, probably including east window, stair turret and south porch. Renovated
CONDITION:	Poor	1881. Clunch rubble masonry with dressed stone on stair turret. Corrugated tin roof and issues with rainwater
PRIORITY CATEGORY:	C (C)	disposal system. Damp affecting interior potentially putting
OWNER TYPE:	Religious organisation	at risk medieval wall paintings.
LIST ENTRY NUMBER:	1347335	Contact: Kate Marchant 01223 582773
	DESIGNATION: CONDITION: PRIORITY CATEGORY: OWNER TYPE:	Caldecote Road, Newnham DESIGNATION: Listed Place of Worship grade II*, CA CONDITION: Poor PRIORITY CATEGORY: C (C) OWNER TYPE: Religious organisation

© Historic England

No. the same	SITE NAME:	Church of St John the Baptist, Melbourn Street, Royston	Originally church of Augustinian Priory, founded second half C12, converted to parish church post-Dissolution. C13
	DESIGNATION:	Listed Place of Worship grade I, CA	nave and aisles, C16 west tower, C19 chancel and east end of south aisle. Nave re-roofed early C16. C15 carved stone figures of St Thomas Becket and Madonna and Child. Richly
	CONDITION:	Very bad	carved CI5 wood pulpit and lectern. CI8 and CI9 wall monuments, including carved monument 1732 and
	PRIORITY CATEGORY:	F (F)	monument of 1834 with marble open book. Major fire in
	OWNER TYPE:	Religious organisation	December 2018. Tower and part of the nave damaged. Tower west parapet requires urgent consolidation. Due to
	LIST ENTRY NUMBER:	1295575	finish late 2022.
land			Contact: Kate Marchant 01223 582773

© Historic Engla

SITE NAME:	Romano-British small town and late Iron Age settlement at Baldock		
DESIGNATION:	Scheduled Monument, part in CA	LIST ENTRY NUMBER:	1016305
CONDITION:	Generally unsatisfactory with major localised problems	TREND:	Declining
PRINCIPAL VULNERABILITY:	Arable ploughing	NEW ENTRY?:	No
	Missa di massi della instrumenta	CONTACT:	David Kenny 01223 582760
OWNER TYPE:	Mixed, multiple owners	CONTACT.	David Kenny 01223 382760
SITE NAME:	Royston Cave, Royston	CONTACT.	
	· · · · · · · · · · · · · · · · · · ·	LIST ENTRY NUMBER:	1015594
SITE NAME:	Royston Cave, Royston		,
SITE NAME: DESIGNATION:	Royston Cave, Royston Scheduled Monument, CA Generally satisfactory but with significant localised	LIST ENTRY NUMBER:	1015594

PRIORITY CATEGORIES

Immediate risk of further rapid deterioration or loss of fabric; no А

- Immediate risk of further rapid deterioration or loss of fabric; solution agreed but not yet В
- implemented. C Slow decay; no solution agreed.

 D Slow decay; solution agreed but F not yet implemented.
 E Under repair or in fair to good repair, but no user lidentified; or under threat of vacancy with no obvious new user (applicable only to buildings capable of beneficial use) use).

Repair scheme in progress and (where applicable) end use or user identified; or functionally redundant buildings with new use agreed but not yet implemented.

NOTE Last year's priority category is shown in brackets (otherwise, New Entry is noted).

- CA Conservation Area LB Listed Building LPA Local Planning Authon NP National Park RPG Registered Park and 0 SM Scheduled Monumen UA Unitary Authority WHS World Heritage Site

 - Conservation Area Listed Building Local Planning Authority National Park Registered Park and Garden Scheduled Monument

HERITAGE AT RISK 2022 / EAST OF ENGLAND / ST ALBANS / STEVENAGE / THREE RIVERS / WATFORD

ST ALBANS

•••••			
	SITE NAME:	The Benedictine Priory of St Mary (Sopwell Priory) and the post-medieval mansions known as Sopwell House or Lee Hall	Remains of post-Dissolution mansion on site of medieval priory. A major programme of repair works to the ruins has been carried out, with only a final phase of consolidation now required in order to take the site off the
	DESIGNATION:	Scheduled Monument, LB grade II, part in CA	register. This last phase has yet to be programmed.
	CONDITION:	Poor	
	OCCUPANCY:	N/A	
© Historic England	PRIORITY CATEGORY:	D (D)	
	OWNER TYPE:	Local authority	
	LIST ENTRY NUMBER:	1019137	Contact: Jess Tipper 01223 582769

STEVENAGE

SITE NAME:	Broadwater, South east of Stevenage area			
DESIGNATION:	Conservation Area	NEW ENTRY?:	No	
CONDITION:	Poor	TREND:	Deteriorating	
VULNERABILITY: Medium		CONTACT:	Caroline Danby (LPA) 01438 242823	
SITE NAME:	Rectory Lane and St Nicholas			
DESIGNATION:	Conservation Area, 9 LBs	NEW ENTRY?:	No	
CONDITION:	Fair	TREND:	Deteriorating	
VULNERABILITY:	High	CONTACT:	Caroline Danby (LPA) 01438 242823	
SITE NAME:	Town Square			
DESIGNATION:	Conservation Area, 2 LBs	NEW ENTRY ?:	No	
CONDITION:	Poor	TREND:	Deteriorating	
VULNERABILITY:	Medium	CONTACT:	Caroline Danby (LPA) 01438 242823	

THREE RIVERS

-	SITE NAME:	Langleybury House, Langleybury, Abbots Langley	Country house c1725. Formerly in use as part of a school, but vacant since 1996. Proposals for the repair of the
200	DESIGNATION:	Listed Building grade II*	house have yet to be implemented, and while use of the buildings for filming helps ensure their protection, the
111 110	CONDITION:	Fair	implementation of a comprehensive scheme remains desirable. In 2022 some urgent repairs have been
ici thi	OCCUPANCY:	Part occupied/part in use	undertaken to arrest the worst areas of decay. Historic
	PRIORITY CATEGORY:	C (C)	England and the Local Authority are in ongoing discussions with the owner in relation to the permanent use of the
20-	OWNER TYPE:	Commercial company	building.
	LIST ENTRY NUMBER:	1173157	Contact: Lynette Fawkes 01223 582751

© Historic England

WATFORD

	SITE NAME:	Little Cassiobury and former stable block, Hempstead Road	Late C17 house built as dower house to Cassiobury. Last occupied as offices, the building has been empty for many
	DESIGNATION:	Listed Building grade II*, CA	years. Various repairs have been carried out over this period. Lease taken from Hertfordshire County Council by
	CONDITION:	Poor	Watford Borough Council, who accepted a Historic England Repair Grants for Heritage at Risk grant in 2016 to
	OCCUPANCY:	Vacant/not in use	prepare a condition survey and Conservation Management
	PRIORITY CATEGORY:	C (C)	Plan, now completed. Discussions ongoing about the future use of the building.
	OWNER TYPE:	Local authority	, i i i i i i i i i i i i i i i i i i i
© Historic England	LIST ENTRY NUMBER:	1175392	Contact: Lynette Fawkes 01223 582751

PRIORITY CATEGORIES

- A Immediate risk of further rapid deterioration or loss of fabric; no
- Immediate risk of further rapid deterioration or loss of fabric; solution agreed but not yet В implemented.
- C Slow decay; no solution agreed.
- D Slow decay; solution agreed but F not yet implemented.
 E Under repair or in fair to good repair, but no user identified; or under threat of vacancy with no obvious new user (applicable only to buildings capable of beneficial use) use).
 - Repair scheme in progress and (where applicable) end use or user identified; or functionally redundant buildings with new use agreed but not yet implemented.
- NOTE Last year's priority category is shown in brackets (otherwise, New Entry is noted).

ABBREVIATIONS

- CA LB
- LB LPA NP RPG SM
- Conservation Area Listed Building Local Planning Authority National Park Registered Park and Garden Scheduled Monument
- UA Unitary Authority WHS World Heritage Site

29

WELWYN HATFIELD

	SITE NAME:	Gates,Lodges and Screen Wall at South-East Entrance to Brocket Hall, Marford Road, Hatfield	Lodges and gates. c1765 by James Paine for Sir Mathew Lamb. 2 lodges either side of entrance. Red brick with stone dressings. Slate roof. 2 storeys. Ground and 1st floor sash windows, the latter with segmental heads and set in
	DESIGNATION:	Listed Building grade II*, RPG grade II	relieving arches. Stone sill bands. Wooden modillioned eaves cornice. Walls of both sides of the lodges have semicircular openings with cast iron screens and single
	CONDITION:	Very bad	gates. Terminal piers to walling have sill bands and pate the centre pair with wrought iron lamp holders. Roof completely collapsed in; significant damage to structure fabric.
	OCCUPANCY:	Vacant/not in use	
© Historic England	PRIORITY CATEGORY:	A (New entry)	
	OWNER TYPE:	Private	
	LIST ENTRY NUMBER:	1101030	Contact: Lynette Fawkes 01223 582751



SITE NAME:	The Temple Brocket Hall, Marford Road, Hatfield	Garden temple. Mid-late C18, presumably by James Pa Painted brick and stucco, slate roofs. Single storey. Squ
DESIGNATION:	Listed Building grade II*, RPG grade II	core, canted N and S projections and square pedimented E entrance with segmental arch opening. Dentilled brick eaves. Elliptical porch has niches either side of C19 half
CONDITION:	Very bad	glazed door. Interior: apsidal ends N and S with half domes over. Niches all round and marble-topped tables below
OCCUPANCY:	Vacant/not in use	these. Adam style plastered ceiling with central skylight
PRIORITY CATEGORY:	A (New entry)	and plaster medallions. Marble basin in rear central niche. Excess damp. Significant damage and loss to interior
OWNER TYPE:	Private	plasterwork and fittings.
LIST ENTRY NUMBER:	1100988	Contact: Lynette Fawkes 01223 582751

© Historic England



SITE NAME:	Paine Bridge at Brocket Hall, Marford Road, Lemsford, Hatfield	Classic 1772. abutm
DESIGNATION:	Listed Building grade II*, RPG grade II	been p mecha ongoin
CONDITION:	Poor	detern undert
OCCUPANCY:	N/A	undert
PRIORITY CATEGORY:	A (C)	
OWNER TYPE:	Commercial company	
LIST ENTRY NUMBER:	1173560	Conta

ical bridge built of stone to designs of James Paine in Stonework facing has failed on all four bridge nents and exposed the brick core. Balustrading has partly dislodged likely due to significant motive anical force. During 2022 discussions have been ng with the owners and the Local Authority to mine a scope of repair works. Repairs have yet to be taken.

act: Lynette Fawkes 01223 582751

© Historic England

LUTON (UA)

SITE NAME:	George Street/Town Centre		
DESIGNATION:	Conservation Area, 25 LBs	NEW ENTRY ?:	Yes
CONDITION:	Poor	TREND:	Deteriorating
VULNERABILITY:	High	CONTACT:	Lilly Smith 07864958598
SITE NAME:	High Town Road		
SITE NAME: DESIGNATION:	High Town Road Conservation Area, 4 LBs	NEW ENTRY?:	No
	Ŭ	NEW ENTRY?: TREND:	No Improving significantly
DESIGNATION:	Conservation Area, 4 LBs		

PRIORITY CATEGORIES

Immediate risk of further rapid deterioration or loss of fabric; no А

- solution agreed. Immediate risk of further rapid deterioration or loss of fabric; В solution agreed but not yet implemented.
- C Slow decay; no solution agreed.

D

Е

Slow decay: solution agreed but F not yet implemented. Under repair or in fair to good repair, but no user identified; or under threat of vacancy with no obvious new user (applicable only to buildings capable of beneficial use) use).

Repair scheme in progress and (where applicable) end use or user identified; or functionally redundant buildings with new use agreed but not yet implemented.

NOTE Last year's priority category is shown in brackets (otherwise, New Entry is noted).

- CA LB LPA
- Conservation Area Listed Building Local Planning Authority National Park
- NP RPG
- Registered Park and Garden Scheduled Monument SM
- UA Unitary Authority WHS World Heritage Site

HERITAGE AT RISK 2022 / EAST OF ENGLAND / LUTON (UA) / BRECKLAND

SITE NAME:	Plaiters Lea, Town Centre		
DESIGNATION:	Conservation Area, 9 LBs	NEW ENTRY?:	No
CONDITION:	Very bad	TREND:	Improving significantly
VULNERABILITY:	Medium	CONTACT:	Lilly Smith 07864958598

NORFOLK

BRECKLAND

©Н

	SITE NAME:	Guntons Farmhouse, Reymerston Road, Garvestone	Timber-framed manor house, late C16. General lack of repairs leading to areas of decay, particularly long-standing
	DESIGNATION:	Listed Building grade II*	decay in rear stair tower. Ongoing discussion with owners about repair strategy but solution still to be agreed and
	CONDITION:	Poor	implemented.
	OCCUPANCY:	Occupied/in use	
	PRIORITY CATEGORY:	C (C)	
	OWNER TYPE:	Private	
Historic England	LIST ENTRY NUMBER:	1342566	Contact: David Eve 01223 582721



© Historic England

	SITE NAME:	Shadwell Court and clock tower, Brettenham	Country house c1720 with substantial C19 additions and large C19 stables attached. The house and stables have
	DESIGNATION:	Listed Building grade I, RPG grade II	been unoccupied for many years. The house was affected by severe dry rot outbreaks set off by leaks in the roof but extensive roof repairs have been undertaken and the main
	CONDITION:	Poor	building is now stabilising. The attached stable yard is in poor condition and in need to urgent repair.
	OCCUPANCY:	Vacant/not in use	poor condition and in need to digent repair.
1) Alexandra (Alexandra)	PRIORITY CATEGORY:	C (C)	
C. C. S.	OWNER TYPE:	Commercial company	
	LIST ENTRY NUMBER:	1076940	Contact: David Eve 01223 582721

	SITE NAME:	Dereham Maltings, Norwich Road, East Dereham, Dereham	Large complex of C19 maltings, disused and vacant. Proposal to build houses on part of land and bring maltings
	DESIGNATION:	Listed Building grade II*	back into use. Initial works carried out to maltings and permission granted for fuller program of repairs and
	CONDITION:	Poor	refurbishment.
	OCCUPANCY:	Vacant/not in use	
	PRIORITY CATEGORY:	E (E)	
	OWNER TYPE:	Private	
rton	LIST ENTRY NUMBER:	1246348	Contact: David Eve 01223 582721



A CI4 church tower, now a ruin. In 1734 the eastern face SITE NAME: Tower of All Saints' Church, of the tower collapsed and the building was abandoned. Garboldisham Only part of the tower survives as a free-standing Scheduled Monument, LB grade monument, with no upstanding remains of the nave or DESIGNATION: II, CA chancel. A vertical crack in the west face of the tower runs the full height of the structure giving rise to concern for its CONDITION: Poor structural stability. OCCUPANCY: Vacant/not in use PRIORITY CATEGORY: B (B) OWNER TYPE: Religious organisation LIST ENTRY NUMBER: 1004007 Contact: David Kenny 01223 582760

© Historic England

© Andrew Gayto

D

Е

PRIORITY CATEGORIES

- Immediate risk of further rapid deterioration or loss of fabric; no А
- solution agreed. Immediate risk of further rapid deterioration or loss of fabric; В solution agreed but not yet implemented.
- C Slow decay; no solution agreed.
- Slow decay; solution agreed but F not yet implemented.

Under repair or in fair to good repair, but no user identified; or under threat of vacancy with no obvious new user (applicable only to buildings capable of beneficial use).

Repair scheme in progress and (where applicable) end use or user identified; or functionally redundant buildings with new use agreed but not yet implemented.

NOTE Last year's priority category is shown in brackets (otherwise, New Entry is noted).

- Conservation Area Listed Building Local Planning Authority National Park CA
- LB LPA
- NP RPG
- Registered Park and Garden Scheduled Monument
- SM
- UA Unitary Authority WHS World Heritage Site

HEF

A A	SITE NAME:	Windmill, Green Lane, Old Buckenham	A brick tower mill of 1818, now with reinstated cap and sails. Described in the Statutory List as being the largest
	DESIGNATION:	Listed Building grade II*, CA	diameter mill in England, driving five pairs of millstones with machinery that includes an unusually large crown wheel.
	CONDITION:	Poor	There is extensive cracking and bulging of the brickwork,
	OCCUPANCY:	Occupied/in use	leakage in the cap and deterioration of timber in the crosstrees, the fantail and its frame. A repair programme
	PRIORITY CATEGORY:	F (B)	has begun with Phase I to repair the brick tower, with a Historic England Repair Grant, now completed. Phase 2
	OWNER TYPE:	Other not for profit group	will involve the cap, winding and running gear and phase 3 new stocks and sails.
D Historic England	LIST ENTRY NUMBER:	1342467	Contact: Sarah Morrison 01223 582723
and an of	SITE NAME:	Ruins of St Andrew's Church, Roudham and Larling	Ruinous C14 church of flint with ashlar dressings; significant architectural details survive throughout. The remains form
	DESIGNATION:	Scheduled Monument, LB grade II	a significant monument in the local landscape but are in a dangerous condition with loose masonry and are cordoned off. Negotiations are ongoing regarding securing grant
	CONDITION:	Very bad	assistance in order to implement urgent repairs.
	OCCUPANCY:	N/A	
	PRIORITY CATEGORY:	A (A)	
	OWNER TYPE:	Religious organisation	
) Historic England	LIST ENTRY NUMBER:	1004012	Contact: David Kenny 01223 582760
	SITE NAME:	Church of All Saints, Stanford	CI2 and later medieval church, now closed. Leased to the
	DESIGNATION:	Listed Building grade I	Ministry of Defence and in battlefield training area. Chance arch in danger of collapse and propped by structural
	CONDITION:	Very bad	scaffold. Masonry is falling from the tower. Diocese of Norwich and the Ministry of Defence are in discussion wit
- ANTRACK	OCCUPANCY:	Vacant/not in use	Historic England about the scope of essential repair work and future management of the building.
	PRIORITY CATEGORY:	A (A)	and future management of the building.
Superior States	OWNER TYPE:	Religious organisation	
) Historic England	LIST ENTRY NUMBER:	1172174	Contact: David Eve 01223 582721
	SITE NAME:	Priory of the Canons of the	The remains of the Priory of the Canons of the Holy
		Holy Sepulchre and part of Saxon town, Thetford	Sepulchre comprise the standing remains of the medieval priory church and an adjoining area of open ground known
· A AND	DESIGNATION:	Scheduled Monument, LB grade I, CA	as School Plain which includes buried archaeological deposits of late Saxon date. A section of the surviving priory precinct boundary wall on the northern side of
	CONDITION:	Poor	School Plain has suffered collapse with loss of historic fabric. Other sections of the precinct wall are in a poor
	OCCUPANCY:	N/A	condition and there is risk of further loss.
	PRIORITY CATEGORY:	A (New entry)	
Historic England	OWNER TYPE:	Local authority, multiple owners	
	LIST ENTRY NUMBER:	1014861	Contact: James Albone 01223 582781
	SITE NAME:	Church of St Mary the Less, Bury Road, Thetford	Former church, CII foundation but mainly late CI4 with the west tower dated to CI5. Closed for worship. Poor
	DESIGNATION:	Listed Building grade II*, CA	condition and has suffered from heritage crime. A scheme for residential conversion was granted consent but was no
	CONDITION:	Poor	implemented. Historic England Repair Grants for Heritage at Risk grant offered towards tower repairs. Work
	OCCUPANCY:	Vacant/not in use	commenced during 2019 but completion delayed by
in the second second	PRIORITY CATEGORY:	E (E)	Covid-19, Tower now repaired and west end of north aisl roof received a temporary roof covering. Truss in nave
	OWNED TYPE	Dist	roof requires urgent repair and roof generally has many

© Historic England

D

Е

OWNER TYPE:

LIST ENTRY NUMBER:

PRIORITY CATEGORIES

- Immediate risk of further rapid deterioration or loss of fabric; no А
- Immediate risk of further rapid deterioration or loss of fabric; solution agreed but not yet В implemented.
- C Slow decay; no solution agreed.
- Slow decay: solution agreed but F not yet implemented. Under repair or in fair to good repair, but no user identified; or under threat of vacancy with no obvious new user (applicable only to buildings capable of beneficial use) use).

Private

1297899

Repair scheme in progress and (where applicable) end use or user identified; or functionally redundant buildings with new use agreed but not yet implemented.

NOTE Last year's priority category is shown in brackets (otherwise, New Entry is noted).

Contact: Trudi Hughes 01223 582739

roof requires urgent repair and roof generally has many missing slates. Owner considering next steps.

- CA LB
- LPA NP RPG SM
- Conservation Area Listed Building Local Planning Authority National Park Registered Park and Garden Scheduled Monument
- UA Unitary Authority WHS World Heritage Site

HERITAGE AT RISK 2022 / EAST OF ENGLAND / BRECKLAND

	SITE NAME:	Church of Peter, Thetford	Former parish church of CI4 origins, now redundant,
	DESIGNATION:	Listed Building grade II*, CA	owned by Thetford Town Council and let for community use. Walls of flint and flushwork with distinctive
	CONDITION:	Poor	chequerwork in the tower buttresses. The north aisle roof is leaking. There is noticeable structural movement in the
	OCCUPANCY:	Occupied/in use	south buttresses of the nave and one of the attached
	PRIORITY CATEGORY:	B (B)	boundary walls is unstable. The project development stage of a Historic England Repair Grants for Heritage at Risk
	OWNER TYPE:	Local authority	grant has been completed, and holding repairs under that grant will be carried out pending fund-raising for the main
	LIST ENTRY NUMBER:	1219326	work.
			Contact: Sarah Morrison 01223 582723

© Historic England

P



SITE NAME:	Ruins of St Lawrence's Church, Wretham	Ruins of medieval parish church comprising tower, which survives to its full height, and nave/chancel. The church
DESIGNATION:	Scheduled Monument and Listed Building grade II	was in use until the 1790s. The ruin is dual designated as a scheduled monument and grade II listed building. There is serious decay to the masonry on the tower, particularly to
CONDITION:	Poor	the octagonal belfry stage and parapet, sections of which are at risk of collapse. Loose and decayed masonry also
OCCUPANCY:	N/A	present on the nave/chancel, but the full condition cannot
PRIORITY CATEGORY:	A (New entry - re-assessed)	be ascertained due to extensive vegetation growth obscuring the walls, including young trees growing within
OWNER TYPE:	Private	the structure.
LIST ENTRY NUMBER:	1004015 and 1342773	Contact: James Albone 01223 582781



	SITE NAME:	Church of St Mary, The Green, Beachamwell	Parish church, medieval and later with late C11 circular western tower. In 2022 the church suffered major fire
	DESIGNATION:	Listed Place of Worship grade I, CA	damage. The congregation are considering the next steps in liaison with their insurers and other stakeholders.
	CONDITION:	Very bad	
	PRIORITY CATEGORY:	A (New entry)	
	OWNER TYPE:	Religious organisation	
	LIST ENTRY NUMBER:	1077301	Contact: Domenico D'Alessandro 01223 582742

© Historic England

	SITE NAME:	Church of St Bartholomew, Elmham Road, Brisley	Parish church, medieval and later. It contains good examples of C13 and C14 wall paintings. The condition of
	DESIGNATION:	Listed Place of Worship grade I, CA	the south aisle roof and surface water drains are a matter for concern. The congregation are researching grants.
	CONDITION:	Fair	
	PRIORITY CATEGORY:	D (New entry)	
	OWNER TYPE:	Religious organisation	
	LIST ENTRY NUMBER:	1077461	Contact: Domenico D'Alessandro 01223 582742

© Historic England



SITE NAME:	Church of St Peter and St Paul, Church Street, Carbrooke	Late CI3 and CI5, on site of Knights Hospitallers settlement. Flint with ashlar quoins. Early CI5 four-stage
DESIGNATION:	Listed Place of Worship grade I	tower with diagonal buttresses. C13 chancel, C15 hammerbeam roof to nave. Cracking at high level on tower
CONDITION:	Poor	and flint losses from parapet. Belfry and silence chamber floors may require extensive repair or replacement.
PRIORITY CATEGORY:	C (F)	Dampness internally, especially on south wall, due to failing
OWNER TYPE:	Religious organisation	rainwater gutters and rainwater disposal arrangements. The congregation are exploring funding options.
LIST ENTRY NUMBER:	1305276	Contact: Domenico D'Alessandro 01223 582742

© Historic England Archive

PRIORITY CATEGORIES

Immediate risk of further rapid deterioration or loss of fabric; no А

- Immediate risk of further rapid deterioration or loss of fabric; solution agreed but not yet В implemented.
- C Slow decay; no solution agreed.
- D Slow decay; solution agreed but F not yet implemented.
 E Under repair or in fair to good repair, but no user lacentified; or under threat of vacancy with no obvious new user (applicable only to buildings capable of beneficial use) use).

Repair scheme in progress and (where applicable) end use or user identified; or functionally redundant buildings with new use agreed but not yet implemented.

NOTE Last year's priority category is shown in brackets (otherwise, New Entry is noted).

- CA Conservation Area LB Listed Building LPA Local Planning Authon NP National Park RPG Registered Park and 0 SM Scheduled Monumen UA Unitary Authority WHS World Heritage Site Conservation Area Listed Building Local Planning Authority National Park Registered Park and Garden Scheduled Monument

HERITAGE AT RISK 2022 / EAST OF ENGLAND / BRECKLAND

	SITE NAME:	Church of St Mary, Church Road, Elsing	Parish church. Built by Sir Hugh Hastings between 1330 and 1347 replacing an earlier church of which a small fragment of walling survives in west wall of nave. West tower, exceptionally wide aisleless nave with north and south porches. High level masonry, roofs and rainwate goods failing. The congregation are exploring funding
	DESIGNATION:	Listed Place of Worship grade I	
	CONDITION:	Poor	
	PRIORITY CATEGORY:	C (C)	options.
	OWNER TYPE:	Religious organisation	
	LIST ENTRY NUMBER:	1342548	Contact: Domenico D'Alessandro 01223 582742

© Historic England

	SITE NAME:	Church of St Andrew, Fairstead Lane, Little Cressingham	Parish church. The C15 tower is partially demolished and the two westernmost bays of the nave and south aisle are roofless. The present entrance is to the west in the brick wall dividing the roofed church in use from the ruin. A
	DESIGNATION:	Listed Place of Worship grade I	
Mesu	CONDITION:	Poor	corrugated roof covers the south aisle, while the nave is roofed in plain tile. Roof is leaking with damp penetration in
MI	PRIORITY CATEGORY:	B (B)	aisles. Vegetation growth on the building is also an issue.
	OWNER TYPE:	Religious organisation	2020 Historic England awarded a Covid-19 Emergency Heritage at Risk grant for project development work. The
	LIST ENTRY NUMBER:	1077227	congregation are exploring funding options.
and the second second			Contact: Domenico D'Alessandro 01223 582742

© Historic England

I. Surviving round
creen; CI5 nave 7. The south aisle
outh nave roof is . The building has
gramme of repairs is
National Lottery
23 582742

© Historic England

© Anastasia Moskvina

	SITE NAME:	Church of St Mary, Holt Road, North Elmham
	DESIGNATION:	Listed Place of Worship grade I, CA
ITTE OLO IN	CONDITION:	Poor
	PRIORITY CATEGORY:	B (B)
and a state of the	OWNER TYPE:	Religious organisation
and the second	LIST ENTRY NUMBER:	1306186

Parish church, medieval and later. Flint with ashlar and some brick dressings. West tower, aisled nave with south porch and chancel with flanking chapels. The south transept roof structure is in poor condition and has been propped up. There is an area of algal growth over most of the north aisle north wall at low level as well as around the base of the nave columns. The nave roof south slope is leaking in a few locations. Historic England offered a grant for urgent repairs to the south transept which have been completed in 2021.

Contact: Domenico D'Alessandro 01223 582742



	SITE NAME:	Church of St Nicholas, The Street, North Lopham	Early C14 nave and chancel; mid C14 south aisle and porch; C19 north vestry and porch. Concrete plain tiles on
	DESIGNATION: Listed PI	Listed Place of Worship grade I, CA	nave and chancel roofs; north vestry roof in slate. Walls are flint with limestone dressings. Loose masonry at top of the tower; structural repairs required to chancel east wall.
0.228	CONDITION:	NDITION: Very bad	Failing rainwater systems causing excessive dampness, some structural movement and progressive deterioration to windows. Historic England Covid-19 grant awarded
12 - F	PRIORITY CATEGORY:		
1000	OWNER TYPE:		2021 to scope repairs.
1	LIST ENTRY NUMBER:	1077430	Contact: Trudi Hughes 01223 582739

© Nicholas Warns Architects

PRIORITY CATEGORIES

- Immediate risk of further rapid deterioration or loss of fabric; no А
- solution agreed. Immediate risk of further rapid deterioration or loss of fabric; в solution agreed but not yet implemented.
- C Slow decay; no solution agreed.
- Slow decay; solution agreed but F not yet implemented.

D

Е

Under repair or in fair to good repair, but no user identified; or under threat of vacancy with no obvious new user (applicable only to buildings capable of beneficial use).

Repair scheme in progress and (where applicable) end use or user identified; or functionally redundant buildings with new use agreed but not yet implemented.

NOTE Last year's priority category is shown in brackets (otherwise, New Entry is noted).

- CA
- LB LPA
- Conservation Area Listed Building Local Planning Authority National Park NP RPG
 - Registered Park and Garden Scheduled Monument
- SM
- UA WHS Unitary Authority World Heritage Site

HERITAGE AT RISK 2022 / EAST OF ENGLAND / BRECKLAND

Landres .	SITE NAME:	Church of St Mary, Mattishall Lane, North Tuddenham	Unusually large parish church, medieval and later, with medieval rood screen with polychrome decoration and painted figures; stained glass (medieval, but salvaged from elsewhere in the C19), and C19 polychrome decoration to the interior generally. Rainwater penetration and poor ground drainage are causing damp conditions which threaten these historic features. Progressive deterioration
A F	DESIGNATION:	Listed Place of Worship grade I	
1	CONDITION:	Very bad	
	PRIORITY CATEGORY:	F (F)	
	OWNER TYPE:	Religious organisation	and cracking are also occurring to the facework and buttresses of the tower. Historic England offered a Repair
And A Hard	LIST ENTRY NUMBER:	1169192	Grant for urgent repairs to the Tower which are due to be completed in 2022.
© Historic England			Contact: Domenico D'Alessandro 01223 582742
			Contact. Domenico D Alessandro 01223 3027 12



	SITE NAME:	Church of St Peter, Church Road, Shropham	Parish church featuring mid C13 nave, north aisle and chancel; remodelled in C15. C15 west tower restored
	DESIGNATION:	Listed Place of Worship grade I	1867. Flint with ashlar dressings and slated roofs. North nave roof heavily tingled (a form of temporary repair) and
	CONDITION:	Poor	may require replacement in near future. Beetle attack in timbers. Slow decline with monitoring ongoing. The
	PRIORITY CATEGORY:	C (C)	congregation are seeking grant funding for the repairs.
	OWNER TYPE:	Religious organisation	
0	LIST ENTRY NUMBER:	1077578	Contact: Domenico D'Alessandro 01223 582742

© Historic England

ないであるので

©

 SITE NAME:	Church of St Mary, Sporle with Palgrave	Parish church, medieval and later. Flint with ashlar and some brick dressings. C13 to C14 west tower with angle
 DESIGNATION:	Listed Place of Worship grade I	buttresses and a rectangular stair projection to south east. Remains of a C15 parclose screen and a late medieval
CONDITION:	Poor	cyclical wall painting in south aisle. The building has been subject to heritage crime. The south aisle has been re-
PRIORITY CATEGORY:	C (C)	roofed but there remain concerns regarding the condition
OWNER TYPE:	Religious organisation	of the walls and the very important wall paintings. The building and wall paintings are being monitored.
LIST ENTRY NUMBER:	1169820	Contact: Sarah Morrison 01223 582723

© Nicholas Warns Architects

	SITE NAME:	Church of St Andrew, Tottington	Parish church dating to 1360, restored 1885-6 by EP Willis. Rendered flint with ashlar quoins and tiled and pantile
	DESIGNATION:	Listed Place of Worship grade II*	roofs. West tower of four stages. The condition of high- level stonework on the tower is of concern and the chancel
	CONDITION:	Fair	ceiling is at risk of collapse. This is one of a number of battlefield churches under review by Historic England, the
	PRIORITY CATEGORY:	C (C)	Diocese of Norwich and the Ministry of Defence.
	OWNER TYPE:	Religious organisation	
	LIST ENTRY NUMBER:	1342814	Contact: David Eve 01223 582721

© Historic England



	SITE NAME:	Church of St Mary, Weeting- with-Broomhill	Medieval; restored and largely refaced in C19. Flint with ashlar dressings. Slate roofs. Circular west tower of 1868,
COND	DESIGNATION:	Listed Place of Worship grade II*	nave with north aisle and south porch; chancel. Masonry on south side of church vulnerable; some areas have been
	CONDITION:	Poor	cordoned off. The building has been the subject of heritage crime.
	PRIORITY CATEGORY:	C (C)	
	OWNER TYPE:	Religious organisation	
	LIST ENTRY NUMBER:	1172178	Contact: Sarah Morrison 01223 582723

© Ely Diocese

PRIORITY CATEGORIES

Immediate risk of further rapid deterioration or loss of fabric; no А

- Immediate risk of further rapid deterioration or loss of fabric; solution agreed but not yet В implemented.
- C Slow decay; no solution agreed.
- D Slow decay; solution agreed but F not yet implemented.
 E Under repair or in fair to good repair, but no user lacentified; or under threat of vacancy with no obvious new user (applicable only to buildings capable of beneficial use) use).

Repair scheme in progress and (where applicable) end use or user identified; or functionally redundant buildings with new use agreed but not yet implemented.

NOTE Last year's priority category is shown in brackets (otherwise, New Entry is noted).

- CA Conservation Area LB Listed Building LPA Local Planning Authon NP National Park RPG Registered Park and 0 SM Scheduled Monumen UA Unitary Authority WHS World Heritage Site
 - Conservation Area Listed Building Local Planning Authority National Park Registered Park and Garden Scheduled Monument

HERITAGE AT RISK 2022 / EAST OF ENGLAND / BRECKLAND / BROADLAND

SITE NAME:	Tumulus west of Leader's Spinney, Banham		
DESIGNATION:	Scheduled Monument	LIST ENTRY NUMBER:	1003161
CONDITION:	Extensive significant problems	TREND:	Declining
PRINCIPAL VULNERABILITY:	Arable ploughing	NEW ENTRY?:	No
OWNER TYPE:	Commercial company	CONTACT:	David Kenny 01223 582760
SITE NAME:	Roman villa west of Woodrising Wood, Cranwort	h	
DESIGNATION:	Scheduled Monument	LIST ENTRY NUMBER:	1003930
CONDITION:	Generally satisfactory but with significant localised problems	TREND:	Declining
PRINCIPAL VULNERABILITY:	Arable ploughing	NEW ENTRY?:	No
OWNER TYPE:	Mixed, multiple owners	CONTACT:	David Kenny 01223 582760
SITE NAME:	Leylands Farm Romano-British site, Hockwold, We	eeting-with-Brooml	hill / Hockwold cum Wilton
DESIGNATION:	Scheduled Monument	LIST ENTRY NUMBER:	1003621
CONDITION:	Generally unsatisfactory with major localised problems	TREND:	Declining
PRINCIPAL VULNERABILITY:	Arable ploughing	NEW ENTRY?:	No
OWNER TYPE:	Mixed, multiple owners	CONTACT:	David Kenny 01223 582760
SITE NAME:	Dereham, Dereham / Scarning		
DESIGNATION:	Conservation Area, 97 LBs	NEW ENTRY?:	No
CONDITION:	Poor	TREND:	Deteriorating
VULNERABILITY:	Medium	CONTACT:	Andrew Gayton (LPA) 01362 656257
SITE NAME:	Thetford		
DESIGNATION:	Conservation Area, 173 LBs, 9 SMs	NEW ENTRY?:	No
CONDITION:	Poor	TREND:	Deteriorating significantly
VULNERABILITY:	Low	CONTACT:	Andrew Gayton (LPA) 01362 656257

BROADLAND

	SITE NAME:	Burgh Mill, The Street, Burgh and Tuttington	Three-storey C18 watermill on the River Bure. Milling has ceased and the vacant building is in disrepair. Internal
	DESIGNATION:	Listed Building grade II*, CA	structural propping in place. Owner completed substantial first phase of repairs to weatherboarding and temporary
	CONDITION:	Very bad	repairs to rainwater disposal arrangements in 2015. Local Planning Authority and Historic England discussing next
	OCCUPANCY:	Vacant/not in use	steps with owner.
A State of the second second	PRIORITY CATEGORY:	A (A)	
	OWNER TYPE:	Private	
pric England	LIST ENTRY NUMBER:	1250712	Contact: Domenico D'Alessandro 01223 582742

© Histor



SITE NAME:	Great Hautbois old church, Coltishall	Great Hautbois Old Church probably originated in the CI I and served as the parish church until superseded by a new
DESIGNATION:	Scheduled Monument, LB grade II*	church in the C19. The round west tower, nave, south aisle and south porch survive as a roofless ruin, with the chancel still roofed. The roof timbers of the chancel are
CONDITION:	Poor	substantially decayed and there are damp problems to the walls. Externally guttering and downpipes are
OCCUPANCY:	N/A	failed/missing, there is damaged and poorly repaired
PRIORITY CATEGORY:	A (New entry)	masonry and considerable vegetation growth on the walls.
OWNER TYPE:	Private	
LIST ENTRY NUMBER:	1003956	Contact: James Albone 01223 582781

© Historic England

PRIORITY CATEGORIES

- Immediate risk of further rapid deterioration or loss of fabric; no А
- Immediate risk of further rapid deterioration or loss of fabric; solution agreed but not yet В implemented.
- C Slow decay; no solution agreed.
- D Slow decay: solution agreed but F not yet implemented.
 E Under repair or in fair to good repair, but no user identified; or under threat of vacancy with no obvious new user (applicable only to buildings capable of beneficial use) use).

Repair scheme in progress and (where applicable) end use or user identified; or functionally redundant buildings with new use agreed but not yet implemented.

NOTE Last year's priority category is shown in brackets (otherwise, New Entry is noted).

- CA LB
- LPA NP RPG SM
- Conservation Area Listed Building Local Planning Authority National Park Registered Park and Garden Scheduled Monument
- UA Unitary Authority WHS World Heritage Site

HERITAGE AT RISK 2022 / EAST OF ENGLAND / BROADLAND / GREAT YARMOUTH

	SITE NAME:	Church of All Saints, Beighton, Church Hill, Beighton	Church dated as C14-C15 but possibly earlier. Medieval scissor-braced and thatched nave roof is in poor condition.
	DESIGNATION:	Listed Place of Worship grade I	Fine internal features including medieval wall paintings, decoration and consecration cross. The National Lottery
	CONDITION:	Fair	Heritage Fund awarded a Grants for Places of Worship in 2016, but the project development failed to gain an offer
	PRIORITY CATEGORY:	F (F)	towards the repair work. Work to the wall painting, funded
	OWNER TYPE:	Religious organisation	by Historic England's Covid 19 emergency grant, are underway.
	LIST ENTRY NUMBER:	1051445	Contact: Trudi Hughes 01223 582739

© Historic England

A al	SITE NAME:	Parish Church of St Agnes, Church Lane, Cawston	Large medieval church built on iron trade wealth, largely C15. Tower funded by the Earl of Suffolk. Hammer beam
	DESIGNATION:	Listed Place of Worship grade I, CA	roof, medieval polychrome decoration on nave and south transept roof structure, and more of the decorative scheme on the rood screen which includes figurative
	CONDITION:	Very bad	painted panels of high quality (by Flemish painters) and of international importance. Widespread ingress of damp due
TEL TEL	PRIORITY CATEGORY:	F (F)	to defective ground and rainwater drainage, leaking roofs
	OWNER TYPE:	Religious organisation	and windows. A programme of repairs in progress assisted with funding from the National Heritage Lottery Fund.
	LIST ENTRY NUMBER:	1263465	Contact: Trudi Hughes 01223 582739

© Historic England

© Histor

© His

GREAT YARMOUTH

AL	SITE NAME:	Great Yarmouth town walls, Great Yarmouth	Medieval town walls, just over a mile long with eleven surviving towers. Work started in 1276 and took more
	DESIGNATION:	Scheduled Monument, LB grade II, 3 CAs	than a century to complete. Some of the masonry is in fair condition; other sections of upstanding town walls owned by the Borough Council, and areas in multiple separate
	CONDITION:	Very bad	ownership, are at risk from loss, particularly at high level. The Borough Council has secured a Historic England
CALL NO.	OCCUPANCY:	JPANCY: Vacant/not in use Repair Grants	Repair Grants for Heritage at Risk to support a phased
1.40 K	PRIORITY CATEGORY:	F (F)	programme of repairs starting in 2018 and finishing in spring 2024. Work is on site.
	OWNER TYPE:	Mixed, multiple owners	
oric England	LIST ENTRY NUMBER:	1003782	Contact: Domenico D'Alessandro 01223 582742

1	SITE NAME:	Medieval vaults under, 50-56, Howard Street South, Great Yarmouth	C12 and C14 vaulted undercroft of possible medieval merchant's house. Water penetration, condensation and the poor condition of existing shoring mean that the
	DESIGNATION:	Scheduled Monument, part in CA	structure is at risk of failure.
	CONDITION:	Poor	
	OCCUPANCY:	N/A	
and the second	PRIORITY CATEGORY:	A (A)	
listoric England	OWNER TYPE:	Private, multiple owners	
	LIST ENTRY NUMBER:	1003935	Contact: James Albone 01223 582781

Cast iron seaside winter gardens, situated on the seafront The Winter Gardens, Marine SITE NAME: within the conservation area. Cruciform plan, with lantern Parade, Great Yarmouth over crossing. Cast iron components corroding due to DESIGNATION: Listed Building grade II*, CA excess moisture leaking into structure. Borough Council exploring proposals for reinstating winter gardens function CONDITION: Poor and possible funding. OCCUPANCY: Vacant/not in use NA STREET, STREET, ST PRIORITY CATEGORY: C (C) OWNER TYPE: Local authority LIST ENTRY NUMBER: Contact: David Eve 01223 582721 1271608

PRIORITY CATEGORIES

© Historic England

- Immediate risk of further rapid deterioration or loss of fabric; no А
- solution agreed. Immediate risk of further rapid deterioration or loss of fabric; В solution agreed but not yet implemented.
- C Slow decay; no solution agreed.
- Slow decay; solution agreed but F not yet implemented.

D

Е

Under repair or in fair to good repair, but no user identified; or under threat of vacancy with no obvious new user (applicable only to buildings capable of beneficial use).

Repair scheme in progress and (where applicable) end use or user identified; or functionally redundant buildings with new use agreed but not yet implemented.

NOTE Last year's priority category is shown in brackets (otherwise, New Entry is noted).

- CA LB
- LPA
- Conservation Area Listed Building Local Planning Authority National Park NP RPG
 - Registered Park and Garden Scheduled Monument
- SM
- UA Unitary Authority WHS World Heritage Site

HERITAGE AT RISK 2022 / EAST OF ENGLAND / GREAT YARMOUTH				
	SITE NAME:	Second World War Heavy Anti-Aircraft (HAA) Battery, 345M East Of Decoy Farm, Mautby, Mautby	Mautby Heavy Anti-Aircraft Battery is a well-preserved example of this type of Second World War defensive installation. It is probably the most complete example in the country of a rare type comprising four square gun	
all all	DESIGNATION:	Scheduled Monument	emplacements and includes the surviving operations block. The site lies within post-war woodland with semi-mature	
	CONDITION:	Very bad	trees growing within the gun emplacements and on their	
	OCCUPANCY:	Part occupied/part in use	surrounding earth banks. The walls of parts of the structure exhibit brickwork decay, loss and partial collapse. The	
	PRIORITY CATEGORY:	A (New entry)	corrugated sheet metal roof of one of the buried shelters has partially collapsed.	
© Historic England	OWNER TYPE:	Local authority		
	LIST ENTRY NUMBER:	1455654	Contact: James Albone 01223 582781	
ATT TO THE T	SITE NAME:	Church of St Nicholas, Church Plain, Great Yarmouth	Parish church founded in 1101 in association with adjacent Benedictine priory. Considered by Pevsner to be the largest parish church in England. Base of tower early C12,	
	DESIGNATION:	Listed Place of Worship grade II*, CA	remainder C13; restored in C19. Extensively fire-damaged in World War II and rebuilt. Urgent repairs completed July	
	CONDITION:	Poor	2013. Further urgent repairs are needed including to the central tower and the north transept buttress stonework;	
	PRIORITY CATEGORY:	A (A)	various other high-level stonework repairs are required. A	
	OWNER TYPE:	Religious organisation	Listed Places of Worship Roof Repairs Grant was awarded in 2016. Further work remains to be done and the parish	
	LIST ENTRY NUMBER:	1096813	are considering next steps.	
© Historic England			Contact: Domenico D'Alessandro 01223 582742	
	SITE NAME:	St Peters Church including presbytery, Lowestoft Road, Great Yarmouth	Roman Catholic church, 1938-9 by Eric Gill. Nave, red brick, pan tile roof. Cruciform plan. Transepts and chancel, all aisled under continuous roofs. Urgent repairs to	
	DESIGNATION:	Listed Place of Worship grade II*	windows and rainwater goods have been completed in 2021 with grant support from the Heritage Stimulus Fund.	
	CONDITION:	Very bad	Additional urgent repairs required; the congregation are considering funding options.	
	PRIORITY CATEGORY:	F (F)		
	OWNER TYPE:	Religious organisation		
	LIST ENTRY NUMBER:	1246581	Contact: Domenico D'Alessandro 01223 582742	
© Historic England				
	SITE NAME:	Church of St Mary including church rooms and surrounding wall, Regent Road, Great Yarmouth	Roman Catholic church, Perpendicular style with late decorated features, built 1848-1850 by JJ Scoles for the Society of Jesus. Built of knapped flint with limestone ashlar dressings. First tranche of work 2011 to stabilise west end	
0	DESIGNATION:	Listed Place of Worship grade II*, CA	and re-roof presbytery link; now complete. Chancel, sacristy; north and south chapels being recovered with Welsh slates; new rainwater downpipes and gutters with	
	CONDITION:	Very bad	contribution from the Historic England Cultural Recovery Capital Works Fund. Painted decoration at east end very	
	PRIORITY CATEGORY:	F (F)	much at risk and requires urgent conservation to prevent	
© Nicholas Warns Architects	OWNER TYPE:	Religious organisation	loss.	
	LIST ENTRY NUMBER:	1245910	Contact: Domenico D'Alessandro 01223 582742	
1/2 . 2	SITE NAME:	Church of St Mary, Black Street, Martham	West tower late C14, nave and aisles mid C15, chancel 1456-69 by Robert Everard. Chancel demolished and rebuilt 1855-61 by Philip Boyce and remainder of church	
	DESIGNATION:	Listed Place of Worship grade I, CA	restored. Chancel, South Aisle and North Aisle stonework and windows require attention; National Lottery Heritage	
ittir-	CONDITION:	Fair	Fund grant awarded and work is in progress.	
	PRIORITY CATEGORY:	F (F)		
	OWNER TYPE:	Religious organisation		
© Historic England	LIST ENTRY NUMBER:	1152351	Contact: Trudi Hughes 01223 582739	

PRIORITY CATEGORIES

- Immediate risk of further rapid deterioration or loss of fabric; no А
- B Immediate risk of further rapid deterioration or loss of fabric; solution agreed.
 C Slow decay; no solution agreed.

 D Slow decay; solution agreed but F not yet implemented.
 E Under repair or in fair to good repair, but no user identified; or under threat of vacancy with no obvious new user (applicable only to buildings capable of beneficial use) use).

Repair scheme in progress and (where applicable) end use or user identified; or functionally redundant buildings with new use agreed but not yet implemented.

NOTE Last year's priority category is shown in brackets (otherwise, New Entry is noted).

- CA Conservation Area LB Listed Building LPA Local Planning Authon NP National Park RPG Registered Park and 0 SM Scheduled Monumen UA Unitary Authority WHS World Heritage Site Conservation Area Listed Building Local Planning Authority National Park Registered Park and Garden Scheduled Monument

HERITAGE AT RISK 2022 / EAST OF ENGLAND / GREAT YARMOUTH

	SITE NAME:	Church of St Mary, Stokesby Road, Mautby	An early C14 parish church, known as Thrigby church. Restored 1896. Flint with ashlar dressings and brick repairs.
	DESIGNATION:	Listed Place of Worship grade II*	Plain tiles to nave and slate to chancel. Structural movement affecting the chancel is a matter for concern.
	CONDITION:	Poor	The base of the Tower has been fenced off amid concerns of stonework falling off the south belfry opening. The
- 14	PRIORITY CATEGORY:	A (A)	mullion is missing and the tracery stonework is precarious.
6 alle	OWNER TYPE:	Religious organisation	The Chancel roof covering is failing, high-level mortar joints are open, flintwork and buttresses are locally poor.
	LIST ENTRY NUMBER:	1152375	Contact: Domenico D'Alessandro 01223 582742

© Historic England

and the	SITE NAME:	Church of St Peter and St Paul, Repps with Bastwick	Parish church. C12 west tower with late C13 belfry; C14 nave; C15 chancel demolished and replaced C18. Whole
	DESIGNATION:	Listed Place of Worship grade II*	church restored C19. Flint with brick and ashlar dressings and brick chancel. Three stage tower, the lower two stages
	CONDITION:	Very bad	circular and pierced by one lancet window to west. Need for urgent repairs to rainwater goods, roofs and tower.
	PRIORITY CATEGORY:	A (A)	High level stonework to tower is failing, presenting safety
	OWNER TYPE:	Religious organisation	issues. The congregation are considering the next steps.
	LIST ENTRY NUMBER:	1051024	Contact: Domenico D'Alessandro 01223 582742
Contraction of the second second second second			

© Historic England

	SITE NAME:	Church of St Peter and St Paul, Church Road, Burgh Castle, Great Yarmouth	Parish church. Late C11 west tower and C13 nave; chancel re-modelled in C15. North aisle 1847. Flint construction with ashlar dressings and some brick. Slate roofs. Urgent
	DESIGNATION:	Listed Place of Worship grade II*	structural work still required to tower, south aisle roof and chancel gable. Some repairs have been completed, but
	CONDITION:	Very bad	further major repairs necessary including work to the tower, south aisle roof, gable and east nave wall.
	PRIORITY CATEGORY:	A (A)	tower, south alse root, gable and east have wall.
	OWNER TYPE:	Religious organisation	
	LIST ENTRY NUMBER:	1051008	Contact: Trudi Hughes 01223 582739

© Nicholas Warns Architects

SITE NAME:	Second World War Heavy Anti-Aircraft (HAA) E	Battery, 345M East O	f Decoy Farm, Mautby, Mautby
DESIGNATION:	Scheduled Monument	LIST ENTRY NUMBER:	1455654
CONDITION:	Generally unsatisfactory with major localised problems	TREND:	Declining
PRINCIPAL VULNERABILITY:	Collapse	NEW ENTRY?:	Yes
OWNER TYPE:	Local authority	CONTACT:	James Albone 01223 582781
SITE NAME:	King Street		
DESIGNATION:	Conservation Area, 43 LBs, part in SM	NEW ENTRY?:	No
CONDITION:	Poor	TREND:	Deteriorating
VULNERABILITY:	High	CONTACT:	Darren Barker 07760166373
site name:	Market Place, Rows and North Quay		
DESIGNATION:	Conservation Area, 44 LBs, part in SM	NEW ENTRY?:	No
CONDITION:	Poor	TREND:	Deteriorating
VULNERABILITY:	Medium	CONTACT:	Darren Barker 07760166373
site name:	Seafront		
DESIGNATION:	Conservation Area, 14 LBs, part in RPG grade II	NEW ENTRY?:	No
CONDITION:	Poor	TREND:	Deteriorating
			0

PRIORITY CATEGORIES

Immediate risk of further rapid deterioration or loss of fabric; no А

- Immediate risk of further rapid deterioration or loss of fabric; solution agreed but not yet В
- implemented. C Slow decay; no solution agreed.

 D Slow decay; solution agreed but F not yet implemented.
 E Under repair or in fair to good repair, but no user identified; or under threat of vacancy with no obvious new user (applicable only to buildings capable of beneficial use) use).

Repair scheme in progress and (where applicable) end use or user identified; or functionally redundant buildings with new use agreed but not yet implemented.

NOTE Last year's priority category is shown in brackets (otherwise, New Entry is noted).

- CA Conservation Area LB Listed Building LPA Local Planning Authon NP National Park RPG Registered Park and 0 SM Scheduled Monumen UA Unitary Authority WHS World Heritage Site
 - Conservation Area Listed Building Local Planning Authority National Park Registered Park and Garden Scheduled Monument

SITE NAME:

DESIGNATION:

CONDITION:

OCCUPANCY:

OWNER TYPE:

PRIORITY CATEGORY:

KING'S LYNN AND WEST NORFOLK

© Historic England	SITE NAME:	Hanse House, St Margaret's Lane, King's Lynn, Hanse House, south Quay, King's Lynn, Hanse House, St Margaret's Place, King's Lynn	Warehouses set around courtyard built for the Hanseatic League c1475 and later extended, with eastern end replaced by elegant C18 townhouse. Formerly County Council offices, disused for a period before permission granted for part conversion to residential use along with
	DESIGNATION:	Listed Building grade I, CA	cafe, bar, indoor market and function rooms, but the scheme has been only partly implemented. The courtyard
	CONDITION:	Poor	roofs are in poor condition with failing tiles, extensive pla growth and signs of water ingress at attic level.
	OCCUPANCY:	Occupied/in use	
	PRIORITY CATEGORY:	C (C)	
	OWNER TYPE:	Commercial company	
	LIST ENTRY NUMBER:	1 1 9 5 3 9 3	Contact: David Eve 01223 582721

×	SITE NAME:	Medieval Merchant's House, 7,9, King Street	Late C14 hall house, altered C15 and C18. L-plan, with hall range in the rear wing to north of courtyard. Yellow brick
Caller and the	DESIGNATION:	Listed Building grade II*, CA	with stone dressings, tiled and slate roofs. The interior of no 9 is very damp except for front range. Slates missing
	CONDITION:	Very bad	from roof and defective rainwater disposal arrangements; axial beam with no end bearing. Local Planning Authority
	OCCUPANCY:	Vacant/not in use	are taking the lead.
	PRIORITY CATEGORY:	A (A)	
	OWNER TYPE:	Private	
ric England	LIST ENTRY NUMBER:	29 3	Contact: Domenico D'Alessandro 01223 582742

Denver Hall, Ely Road, Denver

Listed Building grade II*

Occupied/in use

Poor

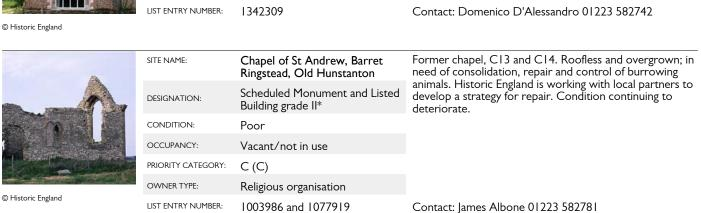
A (A)

Private



© Historic England

© Histori





e England	SITE NAME:	Ruins of Church of St Edmund, Egmere Road, Egmere, Walsingham / South Creake	Ruined church, CI2 and CI4. The church represents the only above-ground remains of the surrounding deserted medieval village. It is in need of consolidation due to loose
	DESIGNATION:	Scheduled Monument and Listed Building grade II*	flints.
	CONDITION:	Poor	
	OCCUPANCY:	N/A	
	PRIORITY CATEGORY:	C (C)	
	OWNER TYPE:	Private	
	LIST ENTRY NUMBER:	1018173 and 1039409	Contact: David Kenny 01223 582760
TY CATEGORIES			ABBREVIATIONS

PRIORITY CATEGORIES

© Historic

- Immediate risk of further rapid deterioration or loss of fabric; no А
- solution agreed. Immediate risk of further rapid deterioration or loss of fabric; В solution agreed but not yet implemented.
- C Slow decay; no solution agreed.
- Slow decay; solution agreed but F not yet implemented. Under repair or in fair to good repair, but no user identified; or under threat of vacancy with no

D

Е

obvious new user (applicable only to buildings capable of beneficial use).

Repair scheme in progress and (where applicable) end use or user identified; or functionally redundant buildings with new use agreed but not yet implemented.

NOTE Last year's priority category is shown in brackets (otherwise, New Entry is noted).

BREVIATIONS

House with original and unusual C16 features; some C18

and C20 alterations. In need of repair and improvement.

Roof is in very poor condition. Historic England Covid-19 grant awarded for further detailed survey work to confirm condition, identify and prioritise repairs. Owner to liaise

with Historic England and Local Authority over next steps.

- Conservation Area Listed Building CA LB
- LPA
- Local Planning Authority National Park NP
- RPG
- Registered Park and Garden Scheduled Monument SM
- UA WHS Unitary Authority World Heritage Site

HERITAGE AT RISK 2022 / EAST OF ENGLAND / KING'S LYNN AND WEST NORFOLK

England	SITE NAME:	Church of St Margaret, Saturday Market Place, King's Lynn	Benedictine priory founded 1095, now parish church known as King's Lynn Minster. Rebuilt during C13, altered
	DESIGNATION:	Listed Place of Worship grade I, CA	continuously since. Limestone construction, featuring twin west towers, nave, aisles, transepts with crossing tower, aisled chancel. West front with central arched door under
	CONDITION:	Poor	crenellated surround. A National Lottery Heritage Fund Grants for Places of Worship grant was accepted in 201 for alterations and repairs to decaying high level masonr
	PRIORITY CATEGORY:	C (C)	
	OWNER TYPE:	Religious organisation	and Roman cement to west end and west towers: however a significant amount of masonry remains at risk. The
	LIST ENTRY NUMBER:	1211336	congregation considering next steps.
			Contact: Domenico D'Alessandro 01223 582742

	SITE NAME:	Church of St Peter, St Peter's Road, King's Lynn	The church has its origins in the Norman period, but was substantially rebuilt during the C13. It features a medieval
	DESIGNATION:	Listed Place of Worship grade II*	Seven Sacraments font. The slate roofs, especially the Chancel roof covering, are in a poor state. The
	CONDITION:	Poor	congregation are considering the next steps.
	PRIORITY CATEGORY:	C (C)	
	OWNER TYPE:	Religious organisation	
	LIST ENTRY NUMBER:	1290105	Contact: Domenico D'Alessandro 01223 582742

© Historic England

© Historic E

	SITE NAME:	Church of St Mary, Bell Street, Feltwell	Medieval church at centre of the village. Altered in 1860 by F Preedy to provide Lady Chapel and large north aisle. Fine
	DESIGNATION:	Listed Place of Worship grade I	French stained glass by Didron & Dudinot added in chancel. C15 century bench ends in nave. The glazing in the
	CONDITION:	Poor	south aisle windows is loose; the masonry to window W5 is loose and may have to be rebuilt. The walling is eroding
	PRIORITY CATEGORY:	B (B)	and buttresses show evidence of moisture ingress, as we
	OWNER TYPE:	Religious organisation	as signs of movement at west end. PCC and Friend's group seeking funding to undertake repairs.
	LIST ENTRY NUMBER:	1077715	Contact: Sarah Morrison 01223 582723

© Historic England

<u></u>	SITE NAME:	Church of St Lawrence, Church Lane, Harpley, Harpley	C13 evident in interior and to south aisle, C14 tower and chancel, C15 rebuilt nave and north aisle, south porch.
	DESIGNATION:	Listed Place of Worship grade I	Rubble flint with knapped and squared flint and freestone dressings. The building has been a victim of heritage crime.
	CONDITION:	Poor	The first phase of repairs has been completed in 2021. The congregation are seeking funding to complete further
	PRIORITY CATEGORY:	B (B)	urgent repairs.
The ship	OWNER TYPE:	Religious organisation	
* 5 ×	LIST ENTRY NUMBER:	1077655	Contact: Domenico D'Alessandro 01223 582742

© Historic England

© Historic England



SITE NAME:	Church of All Saints, Church Road, Hilgay	Brick west ashlar dress
DESIGNATION:	Listed Place of Worship grade II*	Slate roofs. buttresses
CONDITION:	Poor	course. The north and s
PRIORITY CATEGORY:	C (C)	screen. Raii
OWNER TYPE:	Religious organisation	rot in interi Below grou
LIST ENTRY NUMBER:	1077719	instances o

tower of 1794, remainder of carstone with ssings. Late CI4 south aisle, nave and chancel. s. Two-stage tower supported by angle to first stage, where belfry is set back at string ree-light timber west window. Roundels to south. Arched belfry windows with timber trellis in and damp penetration to south vestry roof; rnal timber lintel; movement crack in vestry door. und drainage suspect. Evidence of damp with of salt-affected plaster. The congregation have commenced with vestry repairs.

Contact: Sarah Morrison 01223 582723

PRIORITY CATEGORIES

Immediate risk of further rapid deterioration or loss of fabric; no А

- solution agreed. Immediate risk of further rapid deterioration or loss of fabric; В solution agreed but not yet implemented.
- C Slow decay; no solution agreed.
- Slow decay; solution agreed but F not yet implemented.

D

Е

Under repair or in fair to good repair, but no user identified; or under threat of vacancy with no obvious new user (applicable only to buildings capable of beneficial use).

Repair scheme in progress and (where applicable) end use or user identified; or functionally redundant buildings with new use agreed but not yet implemented.

NOTE Last year's priority category is shown in brackets (otherwise, New Entry is noted).

- CA
- LB LPA
- Conservation Area Listed Building Local Planning Authority National Park NP RPG
 - Registered Park and Garden Scheduled Monument
- SM
- UA Unitary Authority WHS World Heritage Site

H

HERITAGE AT RISK 2022 / EAST O	F ENGLAND / KING'S I	YNN AND WEST NORFOLK	
	SITE NAME:	Church of St Andrew, Church Lane, Little Massingham	Parish church, C14 and C15. Flint rubble, dressings of squared and knapped flint, stone, red brick and red clunch.
	DESIGNATION:	Listed Place of Worship grade I	West tower, south porch, three-bay nave with clerestory, north and south aisles, and chancel. Three-stage tower
	CONDITION:	Very bad	with stone plinth and four offset buttresses on west face only. The building was a victim of heritage crime. Although
	PRIORITY CATEGORY:	F (F)	the Historic England COVID-19 grant allowed a number of
Milli Hothers in the Ar	OWNER TYPE:	Religious organisation	urgent works to be completed, the felt roof coverings remain on the south aisle and chancel and porch where a
	LIST ENTRY NUMBER:	1171638	number of the abutment details are suspect. Some cracks require monitoring.
© Ruth & Peter Blackman			Contact: Trudi Hughes 01223 582739
. 1.	SITE NAME:	Church of All Saints, The Green, North Runcton	Rebuilt in 1713, after collapse of the medieval church, by Henry Bell, architect of the Customs House King's Lynn.
a	DESIGNATION:	Listed Place of Worship grade I	Baroque style exterior and interior, the latter with distinctive plasterwork, panelling, and large-scale paintings
	CONDITION:	Very bad	of Christ and the Apostles by Giotto Lamponi of Florence. Failing C19 external cementitious render, defective roof
19/AL	PRIORITY CATEGORY:	B (A)	coverings and drainage causing internal damage. In 2020
	OWNER TYPE:	Religious organisation	Historic England awarded a Covid-19 Emergency Heritage at Risk grant for project development work. A Repair
	LIST ENTRY NUMBER:	1342408	Grant from Historic England grant will address urgent works.
© Historic England			Contact: Domenico D'Alessandro 01223 582742
	SITE NAME:	Church of St Clement, Wisbech Road, Outwell	Parish church. C13 west tower: Nave and S aisles remodelled C15. Chancel C15; rebuilt in 1853. North
	DESIGNATION:	Listed Place of Worship grade I	transept chapel 1527; church restored 1887. Of Barnack and Ragstone with brick north transept. Nave roof of
	CONDITION:	Very bad	alternating hammer beams and tie beams, the former with carved angels. Tie beams drop onto wall posts with carved
	PRIORITY CATEGORY:	A (A)	braces. Roof is at imminent risk of loss due to extensive
	OWNER TYPE:	Religious organisation	action by wood-boring insects and this puts at risk the interior as well as a late medieval roof of high quality
	LIST ENTRY NUMBER:	1171520	known provenance. Funding required for major repairs.
© Historic England			Contact: Sarah Morrison 01223 582723
	SITE NAME:	Church of St John, Church Road, Terrington St. John	Large parish church, medieval and later. Between the tower and the aisle is a unique four-storey construction
	DESIGNATION:	Listed Place of Worship grade I	known as the priest's house. The rainwater goods and drainage are in a very poor condition and the church is
A STATE OF THE	CONDITION:	Very bad	extremely damp. The congregation are considering the
	PRIORITY CATEGORY:	C (New entry)	next steps.
and in Tarris at	OWNER TYPE:	Religious organisation	
A Loza	LIST ENTRY NUMBER:	1264266	Contact: Sarah Morrison 01223 582723
© Historic England			



SITE NAME:	Church of All Saints, Church Road, Tilney All Saints	Parish church. Late C12 nave and chancel, late C13 and C14 west tower, spire 1428. Nave and chancel aisles
DESIGNATION:	Listed Place of Worship grade I	remodelled C15. Battlements added 1523-1525. Barnack stone, partly rendered. 4-stage tower. Angle buttresses
CONDITION:	Poor	develop out of polygonal corner turrets which terminate above crenellated parapet in crocketed pinnacles. South
PRIORITY CATEGORY:	A (B)	aisle parapets loose and partly unstable; walls extremely deformed due to historic structural movement. The
OWNER TYPE:	Religious organisation	deformed due to historic structural movement. The building has been the subject of heritage crime.
LIST ENTRY NUMBER:	1264202	Contact: Sarah Morrison 01223 582723

© Historic England

C

©

©

Ô

PRIORITY CATEGORIES

Immediate risk of further rapid deterioration or loss of fabric; no А

- B Immediate risk of further rapid deterioration or loss of fabric; solution agreed.
 C Slow decay; no solution agreed.

- D Slow decay; solution agreed but F not yet implemented.
 E Under repair or in fair to good repair, but no user identified; or under threat of vacancy with no obvious new user (applicable only to buildings capable of beneficial use) use).

Repair scheme in progress and (where applicable) end use or user identified; or functionally redundant buildings with new use agreed but not yet implemented.

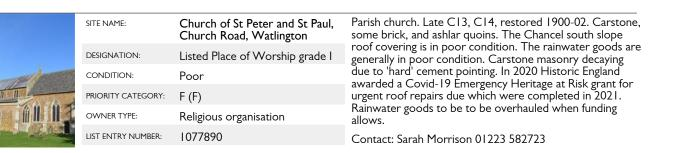
NOTE Last year's priority category is shown in brackets (otherwise, New Entry is noted).

- CA Conservation Area LB Listed Building LPA Local Planning Authon NP National Park RPG Registered Park and 0 SM Scheduled Monumen UA Unitary Authority WHS World Heritage Site
 - Conservation Area Listed Building Local Planning Authority National Park Registered Park and Garden Scheduled Monument

HERITAGE AT RISK 2022 / EAST OF ENGLAND / KING'S LYNN AND WEST NORFOLK

	SITE NAME:	Church of All Saints, Church Road, Walsoken	Parish church featuring possibly the largest Norman church nave in East Anglia. The Nave roof is made of hammer
	DESIGNATION:	Listed Place of Worship grade I	beams on arched braces which drop on wall post to corbels. The wall posts have canopied niches containing
	CONDITION:	Poor	painted figures of Kings and Prophets. Painted angels terminate the hammer beams. Overall, the nave roof
	PRIORITY CATEGORY:	B (B)	covering is leaking in several locations; there are extensive
	OWNER TYPE:	Religious organisation	areas of water staining and the C15 roof is in danger. Funding required for major repairs. Project currently on
	LIST ENTRY NUMBER:	1171765	Funding required for major repairs. Project currently on hold with PCC in discussion with National Lottery Heritage Fund.
			i una.

© Historic England



Contact: Sarah Morrison 01223 582723

© Historic England

	SITE NAME:	Church of All Saints, Church Green, West Acre	Parish church, medieval and later. Formerly a dependency of West Acre Priory, it was restored in c1638 by Sir
	DESIGNATION:	Listed Place of Worship grade I	Edward Barkham; it is an example of early Gothic Revival restoration. Rainwater penetration and poor ground
	CONDITION:	Poor	drainage are causing damp conditions which threaten this outstandingly important building. Progressive deterioration
	PRIORITY CATEGORY:	A (A)	in the Vestry, which is extremely damp. The congregation
	OWNER TYPE:	Religious organisation	are seeking grant funding for urgent repairs.
	LIST ENTRY NUMBER:	1342409	Contact: Domenico D'Alessandro 01223 582742

© Historic England

	SITE NAME:	Church of St Mary, School Road, West Walton	Large parish church, early C13 with a separate bell tower of the same date, Interior has a C15 hammerbeam roof
	DESIGNATION:	Listed Place of Worship grade I	with carved figures, and medieval polychrome decoration on the walls of the clerestory and the arcade piers.
	CONDITION:	Very bad	Extensive ground settlement and active structural movement, with leaning piers, distortion in the arcades,
	PRIORITY CATEGORY:	B (B)	and masonry detachment from the walls.Historic England
	OWNER TYPE:	Religious organisation	offered a Repair Grant for emergency repairs in June 2019. Holding work to close the cracks and monitor movement
	LIST ENTRY NUMBER:	1077676	and ground condition investigation underway. However gable remains mobile and the church remains at risk.
			Suble Fernand mobile and the end effernand at the

© Historic England



SITE NAME:	Church of St Germans, Wiggenhall St. Germans	Church built between C13 and C16. Carved pew ends c1500 are of great historical importance. The church
DESIGNATION:	Listed Place of Worship grade I	contains a font donated in 1851 and also the font from the nearby ruined Wiggenhall St Peter's church. Stonework,
CONDITION:	Very bad	render, roofs and rainwater goods are in very poor condition. The building has been a victim of heritage crime.
PRIORITY CATEGORY:	A (A)	Some temporary repairs completed. Major repair scheme
OWNER TYPE:	Religious organisation	being worked up with Architect and Historic Church Buildings Fabric Support Officer.
LIST ENTRY NUMBER:	1077892	Contact: Sarah Morrison 01223 582723

© Historic England

PRIORITY CATEGORIES

Immediate risk of further rapid deterioration or loss of fabric; no А

- solution agreed. Immediate risk of further rapid deterioration or loss of fabric; В solution agreed but not yet implemented.
- C Slow decay; no solution agreed.
- Slow decay; solution agreed but F not yet implemented.

D

Е

Under repair or in fair to good repair, but no user identified; or under threat of vacancy with no obvious new user (applicable only to buildings capable of beneficial use).

Repair scheme in progress and (where applicable) end use or user identified; or functionally redundant buildings with new use agreed but not yet implemented.

NOTE Last year's priority category is shown in brackets (otherwise, New Entry is noted).

Contact: Sarah Morrison 01223 582723

- CA
- LB LPA
- Conservation Area Listed Building Local Planning Authority National Park NP RPG
- Registered Park and Garden Scheduled Monument
- SM
- UA Unitary Authority WHS World Heritage Site

HERITAGE AT RISK 2022 / EAST OF ENGLAND / KING'S LYNN AND WEST NORFOLK / NORFOLK BROADS (NP)

	SITE NAME:	Church of St Mary Magdalen, Church Road, Wiggenhall St. Mary Magdalen	C13 west tower of carstone and limestone ashlar; early C14 belfry. Nave and aisles early C15; Chancel with C15 alterations. Predominantly brick with some rubble stone
	DESIGNATION:	Listed Place of Worship grade I	and lead roofs. Tower walls deteriorating largely due to previous cementitious pointing and render repairs causing
	CONDITION:	Poor	mortar to fall away leaving deeply recessed and eroded joints or pockets of eroded stonework that undercut the
	PRIORITY CATEGORY:	C (C)	adjacent masonry particularly on the south side of the
	OWNER TYPE:	Religious organisation	silence chamber and on the adjacent buttress. Similar erosion elsewhere. Extensive cracking. Beetle attack. Some
	LIST ENTRY NUMBER:	1077896	windows in need of repair.
© Historic England			Contact: Sarah Morrison 01223 582723

SITE NAME:	Moated site and associated earthwork enclosures 1	90m south east of	Denver Hall, Denver
DESIGNATION:	Scheduled Monument	LIST ENTRY NUMBER:	1016486
CONDITION:	Generally unsatisfactory with major localised problems	TREND:	Declining
PRINCIPAL VULNERABILITY:	Development requiring planning permission	NEW ENTRY?:	No
OWNER TYPE:	Private	CONTACT:	David Kenny 01223 582760
SITE NAME:	Remains of St Andrew's Church, East Walton		
DESIGNATION:	Scheduled Monument, LB grade II	LIST ENTRY NUMBER:	1019836
CONDITION:	Generally unsatisfactory with major localised problems	TREND:	Declining
PRINCIPAL VULNERABILITY:	Collapse	NEW ENTRY?:	No
OWNER TYPE:	Private	CONTACT:	David Kenny 01223 582760
SITE NAME:	Romano-British villa 400m west of White House, Fr	ring	
DESIGNATION:	Scheduled Monument	LIST ENTRY NUMBER:	1020861
CONDITION:	Extensive significant problems	TREND:	Declining
PRINCIPAL VULNERABILITY:	Arable ploughing	NEW ENTRY?:	No
OWNER TYPE:	Private	CONTACT:	David Kenny 01223 582760
SITE NAME:	King's Lynn		
DESIGNATION:	Conservation Area, 281 LBs, part in RPG grade II, 9 SMs	NEW ENTRY?:	No
CONDITION:	Poor	TREND:	Deteriorating
VULNERABILITY:	High	CONTACT:	Steven King (LPA) 01553 616235

NORFOLK BROADS (NP)



	SITE NAME:	Wisemans Mill (also known as Oby Mill), Ashby with Oby, Great Yarmouth	Drainage windpump dating from 1753 and its associated but later engine house. Now disused and vacant but containing original equipment. Previous owner gained	
	DESIGNATION:	Listed Building grade II*	planning permission for wider use of the site and listed building consent for the repair of the mill but these	
	CONDITION:	Poor	permissions expired in spring 2021. The temporary roof covering on the mill is not properly fixed and windows are	
	OCCUPANCY:	Vacant/not in use	missing. The building needs to be made wind and water-	
	PRIORITY CATEGORY:	A (A)	tight to prevent further deterioration.	
	OWNER TYPE:	Unknown		
	LIST ENTRY NUMBER:	1051014	Contact: David Eve 01223 582721	

© Broads Authority

PRIORITY CATEGORIES

- Immediate risk of further rapid deterioration or loss of fabric; no А
- Immediate risk of further rapid deterioration or loss of fabric; solution agreed but not yet В implemented.
- C Slow decay; no solution agreed.

 D Slow decay; solution agreed but F not yet implemented.
 E Under repair or in fair to good repair, but no user identified; or under threat of vacancy with no obvious new user (applicable only to buildings capable of beneficial use) use).

Repair scheme in progress and (where applicable) end use or user identified; or functionally redundant buildings with new use agreed but not yet implemented.

NOTE Last year's priority category is shown in brackets (otherwise, New Entry is noted).

- CA LB LPA NP RPG SM
- Conservation Area Listed Building Local Planning Authority National Park Registered Park and Garden Scheduled Monument
- UA Unitary Authority WHS World Heritage Site

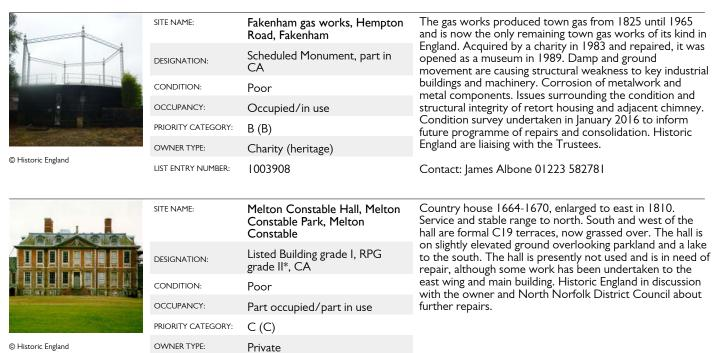
HERITAGE AT RISK 2022 / EAST OF ENGLAND / NORFOLK BROADS (NP) / NORTH NORFOLK

SITE NAME:	Halvergate Marshes, Halvergate, Halvergate / Mautby / Norton Subcourse / Reedham / Stokesby with Herringby / Thurlton / West Caister / Acle / Belton with Browston / Burgh Castle / Fleggburgh / Freethorpe / Fritton and St. Olaves / Haddiscoe, Broadland		
DESIGNATION:	Conservation Area, 28 LBs, SM	NEW ENTRY ?:	No
CONDITION:	Very bad	TREND:	Improving
VULNERABILITY:	Low	CONTACT:	Ben Hogg (LPA) 01603 756074

NORTH NORFOLK

© Historia

	SITE NAME:	Ruins of Broomholm Priory, Abbey Street, Bacton	Broomholm Priory was founded in 1113 as a Cluniac community. The priory rose from a provincial monastery
	DESIGNATION:	Scheduled Monument and Listed Buildings - I grade I; I grade II*, LB grade II, part in CA	to a national pilgrimage site due to its acquisition of what was claimed to be a fragment of the True Cross. Works underway, started in 2018, with funding from Historic England to conserve the gatehouse, north transept and
	CONDITION:	Poor	parts of the chapterhouse and dormitory.
	OCCUPANCY:	Part occupied/part in use	
	PRIORITY CATEGORY:	E (E)	
ric England	OWNER TYPE:	Private	
	LIST ENTRY NUMBER:	1003974 and 1373815; 1049146	Contact: James Albone 01223 582781



© Historic England



	SITE NAME:	Site of Manorial Complex, Hall Farm, Waxham, Sea Palling	C16 gatehouse and precinct wall. Major structural repair to the gatehouse necessary due to lack of maintenance. Some
	DESIGNATION:	Scheduled Monument, 4 LBs	flint facing falling away. Destructive ivy growth. Several damaged copings. Repairs to the precinct wall also
	CONDITION:	Very bad	necessary. A Historic England Repair Grants for Heritage at Risk grant was awarded in 2017. Further work needed.
	OCCUPANCY:	N/A	
	PRIORITY CATEGORY:	F (F)	
	OWNER TYPE:	Private	
	LIST ENTRY NUMBER:	1013418	Contact: James Albone 01223 582781

© Norfolk County Council

1013418

1153044

LIST ENTRY NUMBER:

ontact: James Albone 01223 582/81

Contact: David Eve 01223 582721

PRIORITY CATEGORIES

- Immediate risk of further rapid deterioration or loss of fabric; no
- solution agreed. Immediate risk of further rapid В deterioration or loss of fabric; solution agreed but not yet implemented.
- C Slow decay; no solution agreed.
- Slow decay; solution agreed but $\ \ F$ not yet implemented. Under repair or in fair to good

D

Е

repair, but no user identified; or under threat of vacancy with no obvious new user (applicable only to buildings capable of beneficial use)

Repair scheme in progress and (where applicable) end use or user identified; or functionally redundant buildings with new use agreed but not yet implemented.

NOTE Last year's priority category is shown in brackets (otherwise. New Entry is noted).

- Conservation Area Listed Building
- LB I PA
- Local Planning Authority National Park NP
- RPG Registered Park and Garden Scheduled Monument
- SM
- ÍΙΑ Unitary Authority World Heritage Site WHS

HERITAGE AT RISK 2022 / EAST OF ENGLAND / NORTH NORFOLK

/	SITE NAME:	Sutton Mill, New Road, Sutton	Tower mill of 1789. Restored in 1976-85 and formerly part	
	DESIGNATION:	Listed Building grade II*	of a museum. The mill's cap became unstable and has been removed for repair. Owner currently undertaking repairs	
	CONDITION:	Poor	prior to reinstating the cap and conversion of mill granar for residential use.	
	OCCUPANCY:	Vacant/not in use	ioi residentiai use.	
	PRIORITY CATEGORY:	D (D)		
STAR.	OWNER TYPE:	Private		
ECT TOWN	LIST ENTRY NUMBER:	1049326	Contact: David Eve 01223 582721	

© Historic England



	SITE NAME:	Church of St Martin, The Street, Hindringham	Parish church. C14 with some later Perpendicular details. Flint with stone dressings and slated roofs. West tower,
	DESIGNATION:	Listed Place of Worship grade I, CA	nave with north and south aisles and clerestory, south porch, chancel with north chapel. Overall, the cracks to the tower south east stair turret and east wall are considered
-	CONDITION:	Fair	to be of structural significance. Lack of positive drainage to the north side of the church. The congregation are
1	PRIORITY CATEGORY:	B (B)	exploring funding options.
	OWNER TYPE:	Religious organisation	
	LIST ENTRY NUMBER:	1049373	Contact: Domenico D'Alessandro 01223 582742

© Historic England

-	SITE NAME:	Church of All Saints, Honing	Remotely located CI4 church with exceptionally complete
	DESIGNATION:	Listed Place of Worship grade I	coeval scheme of wall paintings with some evidence of detachment. Conservator has advised that urgent
	CONDITION:	Very bad	consolidation is required prior to any works being undertaken. The congregation are working with their
	PRIORITY CATEGORY:	A (A)	Architect and Wall Paintings Conservator on a scheme to
	OWNER TYPE:	Religious organisation	conserve wall paintings and bring about a benign set of equilibrium conditions for the wall paintings. An Historic
	LIST ENTRY NUMBER:	1169968	England Covid 19 grant has enabled repairs to the porch roof. Parish planning a further project.
			rool. I ansi planning a uruler project.

© Historic England

SITE NAME:	Church of All Saints, The Street, Kettlestone	The church dates from the CI4 to CI5 with a distinctive west tower of that period (a compressed octagon on
DESIGNATION:	Listed Place of Worship grade II*	plan). The roof, roof structure, and walls of the tower at high level are in poor condition, as are the rainwater goods
CONDITION:	Very bad	and ground drainage to the rest of the church, resulting in widespread leakage and damp conditions internally. A
PRIORITY CATEGORY:	B (B)	National Lottery Heritage Fund Grants for Places of
OWNER TYPE:	Religious organisation	Worship grant was awarded in 2017. The project completed the development stage but was unsuccessful in
LIST ENTRY NUMBER:	1049261	gaining a grant for the repairs. The parish are working on phasing the project.
		phasing the project.

© Historic England



		Contact: Trudi Hughes 01223 582739
SITE NAME:	Church of St Giles, Church Road, Swafield	Known as Bradfield church. Parish church C14, with west tower of late C15. Flint with ashlar quoins and slate roofs.
DESIGNATION:	Listed Place of Worship grade II*	Nave and chancel. Nave aisles removed and church partly rebuilt 1786. Four-stage tower with string courses between
CONDITION:	Very bad	floors. Chancel arch has unusual wall painting of Christ displaying his wounds, Repairs required to roofs, walls and
PRIORITY CATEGORY:	A (A)	south nave floor. Improvements required to surface water
OWNER TYPE:	Religious organisation	drainage system. The congregation are considering the next steps.
LIST ENTRY NUMBER:	1306217	Contact: Domenico D'Alessandro 01223 582742

© Diocese of Norwich

PRIORITY CATEGORIES

- Immediate risk of further rapid deterioration or loss of fabric; no А
- solution agreed. Immediate risk of further rapid deterioration or loss of fabric; В solution agreed but not yet implemented.
- C Slow decay; no solution agreed.
- Slow decay; solution agreed but F not yet implemented.

D

Е

Under repair or in fair to good repair, but no user identified; or under threat of vacancy with no obvious new user (applicable only to buildings capable of beneficial use).

Repair scheme in progress and (where applicable) end use or user identified; or functionally redundant buildings with new use agreed but not yet implemented.

NOTE Last year's priority category is shown in brackets (otherwise, New Entry is noted).

Contact: Trudi Hughes 01223 582739

- CA
- Conservation Area Listed Building Local Planning Authority National Park LB LPA
- NP RPG
- Registered Park and Garden Scheduled Monument
- SM
- UA Unitary Authority WHS World Heritage Site

HERITAGE AT RISK 2022 / EAST OF ENGLAND / NORTH NORFOLK

	SITE NAME:	Church of St Mary, Church Lane, Tunstead	Parish church. C14 and later. Flint and stone; lead and copper roofs. West tower, nave, south porch, north and
	DESIGNATION:	Listed Place of Worship grade I	south aisle, chancel. Embattled C14 4- stage tower; Church was largely complete prior to Black Death and work
1	CONDITION:	Poor	recommenced in 1371 in Perpendicular style. Complete with fifteenth century rood screen. The church is suffering
MATATALA	PRIORITY CATEGORY:	C (C)	from excess dampness caused by faulty drainage systems;
	OWNER TYPE:	Religious organisation	there are structural cracks in west face of tower at high level. Detaching plaster internally and medieval rood screen
	LIST ENTRY NUMBER:	1152357	potentially at risk due to excess dampness.
			Contact: Domenico D'Alessandro 01223 582742

© Diocese of Norwich

4	SITE NAME:	Church of St Nicholas, Church Plain, Wells-Next-the-Sea	Large parish church located within the town. Originally of C15 date but burnt down in 1879 and rebuilt. The building
	DESIGNATION:	Listed Place of Worship grade II*, CA	is well maintained and used for both worship and community activities. A detailed inspection of the tower revealed that the parapet is loose and suffering from the
TILL AN	CONDITION:	Poor	effects of decaying and expanding iron cramps. There are also loose areas of face work and cracks which require
	PRIORITY CATEGORY:	F (B)	attention. The turret stair is cracking. South aisle roof is in
	OWNER TYPE:	Religious organisation	poor condition. National Lottery Heritage Fund delivery grant received in 2021. Work underway.
utic England	LIST ENTRY NUMBER:	1230479	Contact: Trudi Hughes 01223 582739

© Historic England

SITE NAME:	Gatehouse at manor house, East Barsham, Barsh	am		
DESIGNATION:	Scheduled Monument, LB grade I, CA	LIST ENTRY NUMBER:	1003997	
CONDITION: Generally unsatisfactory with major localis problems		TREND:	Declining	
PRINCIPAL VULNERABILITY:	Deterioration - in need of management	NEW ENTRY?:	No	
OWNER TYPE:	Private	CONTACT:	David Kenny 01223 582760	
SITE NAME:	RAF Neatishead Type 84 radar modulator building and four radar plinths, Neatishead			
DESIGNATION:	Scheduled Monument	LIST ENTRY NUMBER:	1021408	
CONDITION:	Generally unsatisfactory with major localised problems	TREND:	Declining	
PRINCIPAL VULNERABILITY:	Deterioration - in need of management	NEW ENTRY ?:	No	
OWNER TYPE:	Mixed, multiple owners	CONTACT:	David Kenny 01223 582760	
SITE NAME: SITE NAME: Remains of a medieval ringwork castle known as Crabb's Castle, 680m north east of Crabb's Castle, Wighton		n north east of Crabb's Castle Farm,		

OWNER TYPE:	Commercial company	CONTACT:	David Kenny 01223 582760
PRINCIPAL VULNERABILITY:	Arable ploughing	NEW ENTRY?:	No
CONDITION:	Extensive significant problems	TREND:	Declining
DESIGNATION:	Scheduled Monument	LIST ENTRY NUMBER:	1018175



Wolterton Hall, Wickmere / Early C18 park and woodland designed as collaboration SITE NAME: between Thomas Ripley, Charles Bridgeman and Horatio Erpingham / Itteringham Walpole, surrounding an early C18 Palladian mansion with mid-C19 gardens laid out by William Sawrey Gilpin. Some Registered Park and Garden DESIGNATION: grade II*, 13 LBs, SM, CA parts of the park are in arable use and other parts are in pasture. There has been loss of definition of lake margins. Some built structures are in very poor condition, with the Generally unsatisfactory with CONDITION: major localised problems Peach House in the kitchen garden in a particularly VULNERABILITY: High vulnerable state. The site is in single private ownership and a Parkland Management Plan is now informing ongoing Improving maintenance and restoration. NEW ENTRY ?: No OWNER TYPE: Private LIST ENTRY NUMBER: 1001022 Contact: Christopher Laine 020 7973 3473

PRIORITY CATEGORIES

- Immediate risk of further rapid deterioration or loss of fabric; no А
- solution agreed. Immediate risk of further rapid deterioration or loss of fabric; В solution agreed but not yet implemented.
- C Slow decay; no solution agreed.
- Slow decay; solution agreed but F not yet implemented. Under repair or in fair to good repair, but no user identified; or under threat of vacancy with no obvious new user (applicable only to buildings capable of beneficial

D

Е

use).

- Repair scheme in progress and (where applicable) end use or user identified; or functionally redundant buildings with new use agreed but not yet implemented.
- NOTE Last year's priority category is shown in brackets (otherwise, New Entry is noted).

ABBREVIATIONS

- Conservation Area Listed Building CA LB
- LPA
- Local Planning Authority National Park NP
- RPG Registered Park and Garden Scheduled Monument
- SM ŬA

Unitary Authority World Heritage Site WHS

HERITAGE AT RISK 2022 / EAST OF ENGLAND / NORTH NORFOLK / NORWICH

SITE NAME:	Happisburgh	Happisburgh		
DESIGNATION:	GNATION: Conservation Area, 9 LBs, RPG grade I		No	
CONDITION:	Fair	TREND:	Deteriorating	
VULNERABILITY:	High	CONTACT:	Alannah Hogarth (LPA)	
SITE NAME:	Melton Constable Park, Melton Constable / Swant	on Novers / Hind	lolveston	
DESIGNATION:	Conservation Area, 19 LBs, part in RPG grade II*	NEW ENTRY?:	No	
CONDITION: Very bad		TREND:	Deteriorating	
VULNERABILITY:	Medium	CONTACT:	Alannah Hogarth (LPA)	

6, 9 and 10, Ninham's Court,

Listed Building grade II*, CA

Vacant/not in use

Local authority 1051924

Norwich

Poor

C (C)

LIST ENTRY NUMBER:

NORWICH



A substantial C17 house constructed of painted flint rubble with brick dressings. A medieval undercroft is beneath part of it. Proposals for repair and refurbishment as a residence are under discussion. Some holding repairs to the roof have been carried out.

Contact: David Eve 01223 582721

© Historic England

	SITE NAME:	28 and 30, Elm Hill	A mainly CI7 building with handsome early-CI9 brick-
the second	DESIGNATION:	Listed Building grade II*, CA	effect tile cladding. The cellars beneath include C17 range leading to an extensive late-medieval vaulted undercroft.
	CONDITION:	Poor	The building is partly in use as shops, offices and accommodation but structural movement in the C17 rear
	OCCUPANCY:	Part occupied/part in use	wall and decay of floor structure above the cellars has left
	PRIORITY CATEGORY:	D (D)	part disused. Discussions are ongoing with the City Council and a local building preservation trust concerning repairs
- Contraction of the second	OWNER TYPE:	Local authority	and adaptation to bring it back into use.
The states	LIST ENTRY NUMBER:	1206720	Contact: David Eve 01223 582721
construction Excellence of			

© Historic England

	SITE NAME:	65, Pottergate, Norwich	A small CI7 house altered and partly rebuilt with a modern
	DESIGNATION:	Listed Building grade II*, CA	gable wall. The cellar giving access to a large C15 vaulted undercroft, partly under the house and partly under the
	CONDITION:	Very bad	adjacent driveway. Extensive water ingress to the undercroft has caused severe decay of the historic
	OCCUPANCY:	Part occupied/part in use	masonry. Improvements to drainage have not resolved the
	PRIORITY CATEGORY:	C (C)	issue and a temporary supporting system has been installed. Periodic monitoring and discussions with the
	OWNER TYPE:	Commercial company	owners are ongoing.
Shaw -	LIST ENTRY NUMBER:	1051938	Contact: David Eve 01223 582721

© Historic England



SITE NAME:	Church of St Martin at Oak, Oak Street	Former C15 parish church now redundant and used as music Academy. Flint with stone and brick dressings.
DESIGNATION:	Listed Building grade I, CA	Pantiles on nave, slate on chancel. West tower, nave and chancel. South aisle and porch. Truncated unbuttressed
CONDITION:	Poor	tower. Defects include parapets in poor condition, localised areas of loose masonry, poor rainwater goods,
OCCUPANCY:	Occupied/in use	active leaks to south aisle and north porch roofs. Norwich
PRIORITY CATEGORY:	D (D)	Historic Churches Trust are seeking grant funding for project development phase.
OWNER TYPE:	Charity (heritage)	
LIST ENTRY NUMBER:	1051925	Contact: Domenico D'Alessandro 01223 582742

- Immediate risk of further rapid deterioration or loss of fabric; no А
- solution agreed. Immediate risk of further rapid deterioration or loss of fabric; В solution agreed but not yet implemented.
- C Slow decay; no solution agreed.
- Slow decay; solution agreed but F not yet implemented.

D

Е

Under repair or in fair to good repair, but no user identified; or under threat of vacancy with no obvious new user (applicable only to buildings capable of beneficial use).

Repair scheme in progress and (where applicable) end use or user identified; or functionally redundant buildings with new use agreed but not yet implemented.

NOTE Last year's priority category is shown in brackets (otherwise, New Entry is noted).

ABBREVIATIONS

- CA
- LB LPA
- Conservation Area Listed Building Local Planning Authority National Park NP RPG
- Registered Park and Garden Scheduled Monument SM

UA Unitary Authority WHS World Heritage Site

HERITAGE AT RISK 2022 / EAST OF ENGLAND / NORWICH

MR S	SITE NAME:	St Margaret's Church, St Benedict's Street	Former parish church, now a well-used public space hosting art exhibitions throughout the year. C14 and C15.
	DESIGNATION:	Listed Building grade I, CA	Flint with stone and brick dressings. Extensive urgent repair and conservation works required to protect the fabric
	CONDITION:	Very bad	including roof repairs, masonry repairs and improvements to rainwater management system. In early 2022 Historic
	OCCUPANCY:	Part occupied/part in use	England awarded a Heritage at Risk grant for repair works;
	PRIORITY CATEGORY:	F (B)	these have started on site in Spring 2022 and would be completed by 2023.
	OWNER TYPE:	Charity (heritage)	
© Historic England	LIST ENTRY NUMBER:	1051898	Contact: Domenico D'Alessandro 01223 582742



SITE NAME:	Bishop Salmon's Porch, Norwich	Early C14 porch to former Hall of Old Bishop's Palace. Two storeys, of Caen stone. Facing stonework, window
DESIGNATION:	Scheduled Monument and Listed Building grade II*, CA	reveals and buttresses all decaying with periodic losses of stone. The roof covering comprises rubble set on cement and allows excess moisture to enter the medieval vaults
CONDITION:	Very bad	below. The owners have implemented a scheme of gutter clearance and minor maintenance but the roof requires a
OCCUPANCY:	N/A	more comprehensive solution to limit the rate of erosion
PRIORITY CATEGORY:	A (A)	of important medieval stonework/deterioration of the fabric.
OWNER TYPE:	Religious organisation	
LIST ENTRY NUMBER:	1004030 and 1051329	Contact: James Albone 01223 582781



© Norwich City Council

De ©

© Historic England

	LIST ENTRY NUMBER:	1004030 and 1051329	Contact: James Albone 01223 582781
SI	SITE NAME:	Bethel Hospital, Bethel Street, Norwich	Former hospital of the early C18, partly converted to residential use with new use agreed for other parts but
-	DESIGNATION:	Listed Building grade II*, CA	not fully implemented. The C19 wing is in poor condition and needing substantial repairs, parts of the earlier core are
	CONDITION:	Poor	unoccupied and one area also in need of repair. A Conservation Management Plan and full condition survey
	OCCUPANCY:	Part occupied/part in use	have been prepared. Consent granted for residential
100	PRIORITY CATEGORY:	A (A)	conversion of the C19 wing but not implemented.
NULL S	OWNER TYPE:	Commercial company, multiple owners	
	LIST ENTRY NUMBER:	1051362	Contact: David Eve 01223 582721

	SITE NAME:	St Mary the Less, Queen Street, Norwich	Former parish church with C13 origins, currently used as an historical studies centre but not easily accessible. The
	DESIGNATION:	Listed Building grade I, CA	building is thought to be in need of repair, especially the roof. Norwich City Council staff are liaising with owner.
	CONDITION:	Poor	
	OCCUPANCY:	Part occupied/part in use	
	PRIORITY CATEGORY:	C (C)	
	OWNER TYPE:	Private	
© Norwich City Council	LIST ENTRY NUMBER:	1051918	Contact: David Eve 01223 582721

SITE NAME:	Bishop Salmon's porch		
DESIGNATION:	Scheduled Monument and Listed Building grade II*, CA	LIST ENTRY NUMBER:	1004030 and 1051329
CONDITION:	Generally unsatisfactory with major localised problems	TREND:	Declining
PRINCIPAL VULNERABILITY:	Natural erosion - moderate	NEW ENTRY?:	No
OWNER TYPE:	Religious organisation	CONTACT:	James Albone 01223 582781

PRIORITY CATEGORIES

Immediate risk of further rapid deterioration or loss of fabric; no А

- Immediate risk of further rapid deterioration or loss of fabric; solution agreed but not yet В implemented.
- C Slow decay; no solution agreed.

 D Slow decay; solution agreed but F not yet implemented.
 E Under repair or in fair to good repair, but no user identified; or under threat of vacancy with no obvious new user (applicable only to buildings capable of beneficial use) use).

Repair scheme in progress and (where applicable) end use or user identified; or functionally redundant buildings with new use agreed but not yet implemented.

NOTE Last year's priority category is shown in brackets (otherwise, New Entry is noted).

ABBREVIATIONS

- CA Conservation Area LB Listed Building LPA Local Planning Authon NP National Park RPG Registered Park and 0 SM Scheduled Monumen UA Unitary Authority WHS World Heritage Site

 - Conservation Area Listed Building Local Planning Authority National Park Registered Park and Garden Scheduled Monument

49

HERITAGE AT RISK 2022 / EAST OF ENGLAND / NORWICH / SOUTH NORFOLK

SITE NAME:	Mile Cross		
DESIGNATION:	Conservation Area, 2 LBs, part in RPG grade II	NEW ENTRY?:	No
CONDITION:	Poor	TREND:	Deteriorating
VULNERABILITY:	Low	CONTACT:	Ben Webster (LPA) 01603 212518

SOUTH NORFOLK

	SITE NAME:	Church of St Wandregelius	Parish church no longer in use. Early C14 tower, remainder
	DESIGNATION:	Listed Building grade II*	of the building dates from 1868. The church was badly damaged by a fire in 2004 which destroyed the roof and
	CONDITION:	Very bad	interior. A C16 memorial in the chancel was removed for safe storage. A scheme for repair and reuse as a house has
	OCCUPANCY:	Vacant/not in use	been approved but not implemented.
	PRIORITY CATEGORY:	B (B)	
	OWNER TYPE:	Religious organisation	
	LIST ENTRY NUMBER:	1050487	Contact: David Eve 01223 582721

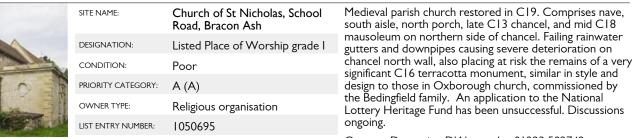
© Historic England

© Histori

A CARLES

	SITE NAME:	County Library, Church Street, Wymondham	Chapel founded 1174; re-fenestrated late C14 and re- roofed in the late C15. Used as a school post-Reformation.
	DESIGNATION:	Listed Building grade I, CA	Restored in 1873 and opened as public hall, latterly a county branch library but now disused. Architectural
	CONDITION:	Poor	Heritage Fund are grant aiding detailed project development. Ongoing discussions with Historic England
	OCCUPANCY:	Vacant/not in use	over repair and use as community arts venue.
	PRIORITY CATEGORY:	C (C)	
	OWNER TYPE:	Charity (non-heritage)	
ric England	LIST ENTRY NUMBER:	1297495	Contact: David Eve 01223 582721
	SITE NAME:	Church of All Saints, Church Road, Runhall	Medieval Parish church with round western tower, ais nave and south porch. Cracks in the tower, nave and
	DESIGNATION:	Listed Place of Worship grade II*	walls are a matter for concern. The congregation are seeking grant funding for urgent repairs.
	CONDITION:	Poor	
	PRIORITY CATEGORY:	B (New entry)	
	OWNER TYPE:	Religious organisation	

© Historic England



© Historic England

D

Е

LIST ENTRY NUMBER:

1152154

Contact: Domenico D'Alessandro 01223 582742

Contact: Domenico D'Alessandro 01223 582742

PRIORITY CATEGORIES

- Immediate risk of further rapid deterioration or loss of fabric; no А
- solution agreed. Immediate risk of further rapid в deterioration or loss of fabric; solution agreed but not yet implemented.
- C Slow decay; no solution agreed.
- Slow decay; solution agreed but F not yet implemented.
- Under repair or in fair to good repair, but no user identified; or under threat of vacancy with no obvious new user (applicable only to buildings capable of beneficial use).

Repair scheme in progress and (where applicable) end use or user identified; or functionally redundant buildings with new use agreed but not yet implemented.

NOTE Last year's priority category is shown in brackets (otherwise, New Entry is noted).

- CA
- LB LPA
- Conservation Area Listed Building Local Planning Authority National Park
- NP RPG
- Registered Park and Garden Scheduled Monument SM
- UA WHS Unitary Authority World Heritage Site
- 50

HERITAGE AT RISK 2022 / EAST OF ENGLAND / SOUTH NORFOLK

Sec.	SITE NAME:	Church of St Andrew, Church Road, Deopham	Parish church built in imitation of St. Andrew's Hingham. Late C14 completed at west in early C16. South porch
Se	DESIGNATION:	Listed Place of Worship grade I	roof leaking; all buttresses in south aisle bulging; loose flint facework; south aisle east window: mullions are in poor
1	CONDITION:	Very bad	condition. The congregation are working on a National Lottery Heritage Fund grant bid.
Langer In a state	PRIORITY CATEGORY:	A (A)	
TANK .	OWNER TYPE:	Religious organisation	
	LIST ENTRY NUMBER:	1373039	Contact: Domenico D'Alessandro 01223 582742

© Historic England

© Historic England

	SITE NAME:	Church of St Peter, Church Road, Forncett, Forncett	Parish church. C11, C14 and C15. Saxon round west tower with circular openings halfway up and near top. Tall
	DESIGNATION:	Listed Place of Worship grade I, CA	nave with clerestory and north and south aisles, with Perpendicular windows. Nave and Chancel roofs are in urgent need of re-slating. The rainwater goods appear to
	CONDITION:	Poor	be undersized and gullies are in a poor state. There is an area of subsided floor tiles towards the east end of the
W Sector	PRIORITY CATEGORY:	B (B)	north aisle, adjacent to a C15 alabaster monument
	OWNER TYPE:	Religious organisation	requiring conservation. In 2020 Historic England award Covid-19 Emergency Heritage at Risk grant for project development work.
	LIST ENTRY NUMBER:	1152619	
l			Contact: Domenico D'Alessandro 01223 582742
	SITE NAME:	Church of St Mary, Church Lane, Haddiscoe	Parish church. C11 with C13 and C15 re-modelling. Round west tower, probably late C11, divided into stages by three
	DESIGNATION:	Listed Place of Worship grade I	stone bands. Widespread damage from damp caused by inadequate disposal of rainwater is leading to deterioration
10-1-1-	CONDITION:	Poor	of internal fabric and structural problems in external walls.

ALCON ST		Lane, Haddiscoe	west tower, probably late CII, divided into stages by three
	DESIGNATION:	Listed Place of Worship grade I	stone bands. Widespread damage from damp caused by inadequate disposal of rainwater is leading to deterioration
	CONDITION:	Poor	of internal fabric and structural problems in external walls. In 2020 Historic England awarded a Covid-19 Emergency
	PRIORITY CATEGORY:	C (C)	Heritage at Risk grant for small urgent repairs completed in
	OWNER TYPE:	Religious organisation	2021.
· salar	LIST ENTRY NUMBER:	1169126	Contact: Domenico D'Alessandro 01223 582742

© Historic England

	SITE NAME:	Church of St Mary, Ipswich Road, Long Stratton	Parish church. Medieval and later comprising C12 round tower with C15 top. Walls are flint with limestone
	DESIGNATION:	Listed Place of Worship grade I, CA	dressings. Most of the roofs, rainwater disposal system and some of the walls and windows are in poor condition and in need of urgent repairs. Metal roof covering stolen from
	CONDITION:	Poor	extension on North aisle November 2021.The congregation are exploring funding options.
- Briefeld	PRIORITY CATEGORY:	A (A)	
and a	OWNER TYPE:	Religious organisation	
	LIST ENTRY NUMBER:	1304232	Contact: Trudi Hughes 01223 582739

© Diocese of Norwich



SITE NAME:	Church of St Botolph, Chapel Lane, Morley	Parish church dating to the C15, restored and re-roofed in the 1960s. Constructed from flint with ashlar and brick
DESIGNATION:	Listed Place of Worship grade II*	dressings. Pantile roof. Although re-roofed in the 1960s, there are a number of slipped tiles on the south slope and
CONDITION:	Poor	heavy moss to the north, alongside blocked gutters. The rainwater goods are in a poor condition throughout.
PRIORITY CATEGORY:	C (C)	Pigeons in the tower may also be causing damage.
OWNER TYPE:	Religious organisation	
LIST ENTRY NUMBER:	1373064	Contact: Domenico D'Alessandro 01223 582742

© Historic England

PRIORITY CATEGORIES

- Immediate risk of further rapid deterioration or loss of fabric; no А
- Immediate risk of further rapid deterioration or loss of fabric; solution agreed but not yet В implemented.
- C Slow decay; no solution agreed.
- D Slow decay: solution agreed but F not yet implemented.
 E Under repair or in fair to good repair, but no user identified; or under threat of vacancy with no obvious new user (applicable only to buildings capable of beneficial use) use).

Repair scheme in progress and (where applicable) end use or user identified; or functionally redundant buildings with new use agreed but not yet implemented.

NOTE Last year's priority category is shown in brackets (otherwise, New Entry is noted).

- CA Conservation Area LB Listed Building LPA Local Planning Authon NP National Park RPG Registered Park and 0 SM Scheduled Monumen UA Unitary Authority WHS World Heritage Site
 - Conservation Area Listed Building Local Planning Authority National Park Registered Park and Garden Scheduled Monument

HERITAGE AT RISK 2022 / EAST OF ENGLAND / SOUTH NORFOLK

	SITE NAME:	Church of All Saints, Church Road, Wacton	Medieval church with round tower dating back to C12 with an additional storey and bell tower added when the original
	DESIGNATION:	Listed Place of Worship grade I, CA	tower was incorporated into the church. Tall decorated nave and chancel mainly C14 with 5 large north and south2-light windows. The East window was increased in size in the C19. Doorways north and south; large door with good ironwork. Interior has timber board lining the steeply pitched roof and a tall decorated screen. The
	CONDITION:	Poor	
	PRIORITY CATEGORY:	C (New entry)	
	OWNER TYPE:	Religious organisation	church is at risk of further decay and loss of fabric with visible structural defects in the sagging roof and in external
	LIST ENTRY NUMBER:	1372999	walls, which appear to lean.
© Historic England			Contact: Sarah Morrison 01223 582723



	SITE NAME:	Church of All Saints, Church Lane, Wicklewood	Parish church, largely medieval. Structural movement affecting the whole church is a matter for concern. The
	DESIGNATION:	Listed Place of Worship grade I	congregation are considering the next steps.
	CONDITION:	Poor	
	PRIORITY CATEGORY:	A (A)	
	OWNER TYPE:	Religious organisation	
	LIST ENTRY NUMBER:	1152202	Contact: Domenico D'Alessandro 01223 582742

© Historic England

SITE NAME:	Sites discovered by air photography at Markshall		
DESIGNATION:	Scheduled Monument	LIST ENTRY NUMBER:	1002887
CONDITION:	Generally unsatisfactory with major localised problems	TREND:	Declining
PRINCIPAL VULNERABILITY:	Arable ploughing	NEW ENTRY?:	No
OWNER TYPE:	Mixed, multiple owners	CONTACT:	David Kenny 01223 582760
SITE NAME:	Long barrow and round barrows on Broome Heat	h, Ditchingham / Br	oome
DESIGNATION:	Scheduled Monument	LIST ENTRY NUMBER:	1004002
CONDITION:	Generally satisfactory but with significant localised problems	TREND:	Declining
PRINCIPAL VULNERABILITY:	Levelling	NEW ENTRY?:	No
OWNER TYPE:	Mixed, multiple owners	CONTACT:	David Kenny 01223 582760
SITE NAME:	Arminghall, sites discovered by air photographs, Tr	rowse with Newtor	1
DESIGNATION:	Scheduled Monument	LIST ENTRY NUMBER:	1003620
CONDITION:	Extensive significant problems	TREND:	Declining
PRINCIPAL VULNERABILITY:	Arable ploughing	NEW ENTRY?:	No
OWNER TYPE:	Mixed, multiple owners	CONTACT:	David Kenny 01223 582760
SITE NAME:	Romano-Celtic temple 590m south east of St Jame	s's Church, Wickle	wood
DESIGNATION:	Scheduled Monument	LIST ENTRY NUMBER:	1020862
CONDITION:	Extensive significant problems	TREND:	Declining
PRINCIPAL VULNERABILITY:	Arable ploughing	NEW ENTRY?:	No
OWNER TYPE:	Commercial company	CONTACT:	David Kenny 01223 582760
SITE NAME:	Moot Hill, Wymondham		
DESIGNATION:	Scheduled Monument	LIST ENTRY NUMBER:	1003993
CONDITION:	Extensive significant problems	TREND:	Declining
PRINCIPAL VULNERABILITY:	Other	NEW ENTRY?:	No
OWNER TYPE:	Private	CONTACT:	James Albone 01223 582781

PRIORITY CATEGORIES

Immediate risk of further rapid deterioration or loss of fabric; no А

Immediate risk of further rapid deterioration or loss of fabric; solution agreed but not yet В implemented.

C Slow decay; no solution agreed.

 D Slow decay; solution agreed but F not yet implemented.
 E Under repair or in fair to good repair, but no user identified; or under threat of vacancy with no obvious new user (applicable only to buildings capable of beneficial use) use).

Repair scheme in progress and (where applicable) end use or user identified; or functionally redundant buildings with new use agreed but not yet implemented.

NOTE Last year's priority category is shown in brackets (otherwise, New Entry is noted).

ABBREVIATIONS

CA LB

- LPA NP RPG SM
- Conservation Area Listed Building Local Planning Authority National Park Registered Park and Garden Scheduled Monument

UA Unitary Authority WHS World Heritage Site

PET

PETERBOROUGH, CITY	OF (UA)		
	SITE NAME:	Peterborough Cathedral precinct wall, Peterborough	Parts of the medieval precinct wall of the Cathedral are vulnerable to water penetration and stone decay, and in
	DESIGNATION:	Scheduled Monument and Listed Buildings - 10 grade I, 4 LBs, part in RPG grade II, CA	some places have suffered from later stone and brick re- facings. Repair to those parts of the precinct wall within the control of the Dean and Chapter are being progressed well but other parts still remain in poor condition.
ST LEASE	CONDITION:	Poor	
	OCCUPANCY:	N/A	
	PRIORITY CATEGORY:	A (A)	
© Historic England	OWNER TYPE:	Religious organisation	
	LIST ENTRY NUMBER:	1003264 and 1126932; 1331514; 1126930; 1126937; 1161429; 1161668; 1331517; 1331494; 1126939; 1161737	Contact: James Albone 01223 582781
and the second second	SITE NAME:	Laurel Court, 22, Precincts, Peterborough	An early C18 house adjacent to the remains of the cloister at Peterborough Cathedral. The building is suffering from
	DESIGNATION:	Listed Building grade I, RPG grade II, CA	structural problems and failure of its modern flat roof covering. The building is occupied and maintained, but in need of comprehensive structural and other repairs. Roof
	CONDITION:	Poor	repairs carried out during winter 2018-9. Discussions continue.
	OCCUPANCY:	Part occupied/part in use	
	PRIORITY CATEGORY:	C (C)	
The subscription of the local data and	OWNER TYPE:	Religious organisation	
© Historic England	LIST ENTRY NUMBER:	1310019	Contact: Sheila Stones 01223 582716
1	SITE NAME:	Barn at Wothorpe Farmhouse near Wothorpe Towers, Wothorpe	C17 stables. Repairs have been ongoing for some time. The adjoining barn and granary have been repaired and are occupied.
	DESIGNATION:	Listed Building grade II*	
the second state of the	CONDITION:	Fair	
	OCCUPANCY:	Occupied/in use	
Constant Nin	PRIORITY CATEGORY:	F (F)	
	OWNER TYPE:	Charity (heritage)	
© Historic England	LIST ENTRY NUMBER:	2745	Contact: Sheila Stones 01223 582716
	SITE NAME:	Wothorpe Farmhouse near Wothorpe Towers, Wothorpe	C17 farmhouse. Repairs have been ongoing.
	DESIGNATION:	Listed Building grade II*	
	CONDITION:	Fair	
	OCCUPANCY:	Vacant/not in use	

© Historic England

PANCY: Vacant/not in use PRIORITY CATEGORY: F (F) OWNER TYPE: Private LIST ENTRY NUMBER: 1265974 Contact: James Albone 01223 582781

PRIORITY CATEGORIES

- Immediate risk of further rapid deterioration or loss of fabric; no А
- Immediate risk of further rapid deterioration or loss of fabric; solution agreed but not yet В implemented.
- C Slow decay; no solution agreed.

 D Slow decay: solution agreed but F not yet implemented.
 E Under repair or in fair to good repair, but no user identified; or under threat of vacancy with no obvious new user (applicable only to buildings capable of beneficial use) use).

Repair scheme in progress and (where applicable) end use or user identified; or functionally redundant buildings with new use agreed but not yet implemented.

NOTE Last year's priority category is shown in brackets (otherwise, New Entry is noted).

- CA LB LB LPA NP RPG SM
- Conservation Area Listed Building Local Planning Authority National Park Registered Park and Garden Scheduled Monument
- UA Unitary Authority WHS World Heritage Site

HERITAGE AT RISK 2022 / EAST OF ENGLAND / PETERBOROUGH, CITY OF (UA)

	SITE NAME:	Church of St Peter and All Souls, Geneva Street, Peterborough	Parish church with attached presbytery of the late 1890s, designed by Leonard Stokes in a free decorated Gothic style. Nave and chancel, North and South aisles, North
	DESIGNATION:	Listed Place of Worship grade II, CA	transept, North West porch and a bellcote on the East gable. St Peter and All Saints is suffering from severe structural movement. Temporary external buttresses have
	CONDITION:	Poor	been installed to stabilise the fabric. Permanent repair works required. In 2020 Historic England awarded a Covid-19 Emergency Heritage at Risk grant for project development work. The congregation are fundraising.
	PRIORITY CATEGORY:	B (B)	
	OWNER TYPE:	Religious organisation	
) Historic England	LIST ENTRY NUMBER:	1331490	Contact: Domenico D'Alessandro 01223 582742

	SITE NAME:	Church of St Augustine, Oundle Road, Peterborough	Parish church, the oldest part of which features Anglo- Saxon masonry on the west side of the Tower, with a small
	DESIGNATION:	Listed Place of Worship grade I	double-splayed window. Rest of tower and church restored in 1844, 1884 and 1896. Three-light window of
	CONDITION:	Poor	c1300 in the South transept. C14 South arcade with octagonal piers. C13 font. Most of the roofs are in a poor
	PRIORITY CATEGORY:	A (A)	condition with water penetrating inside the building.
	OWNER TYPE:	Religious organisation	Structural movement affecting the east of the church is a matter for concern. Funding required for major repairs.
	LIST ENTRY NUMBER:	1126964	Contact: Sarah Morrison 01223 582723

© Historic England

©⊦



	SITE NAME:	Church of St Stephen, Main Road, Etton	Located at the end of Etton village to the north of Peterborough on the edge of the Fen, Etton church is of
	DESIGNATION:	Listed Place of Worship grade I, CA	limestone with a fine broach spire. Largely dating from the C13 the building has been the subject of heritage crime. North aisle roof repaired as it was leaking badly. Grant
	CONDITION:	Poor	fundraising ongoing for the other roofs.
	PRIORITY CATEGORY:	A (A)	
	OWNER TYPE:	Religious organisation	
	LIST ENTRY NUMBER:	1126818	Contact: Sarah Morrison 01223 582723

© Peter Rogan Associates Ltd

	SITE NAME:	Church of St Peter, High Street, Maxey	Set on slightly rising ground to one end of the village, the church is constructed of coursed stone and ashlar. C12
and the second	DESIGNATION:	Listed Place of Worship grade I	tower with early CI5 top; CI2 nave with CI5 clerestory. CI3 aisles and CI2 tower arch. Significant moisture ingress
A B Martines	CONDITION:	Very bad	around the tower arch doubtless due to defective roof coverings and flashings above. Rafter feet in very poor
	PRIORITY CATEGORY:	A (A)	condition. Ongoing dampness in the north aisle including salt-affected plaster at west end of nave. South aisle roof
	OWNER TYPE:	Religious organisation	leaking in places. More significant rainwater penetration
	LIST ENTRY NUMBER:	1331592	seen recently. Part of the interior is roped off.
			Contact: Sarah Morrison 01223 582723

© Historic England

	SITE NAME:	Church of St Bartholomew, Guntons Road, Newborough	A small fenland church completed in 1830, on land drained from the C17 onwards. Gothic yellow brick with slate
	DESIGNATION:	Listed Place of Worship grade II	roofs. Nave, short chancel tower and south porch. The building has suffered from structural movement, possibly
10	CONDITION:	Poor	due to ground shrinkage over time. The floor structure is deflecting and inadequate drainage is likely contributing.
That as	PRIORITY CATEGORY:	C (C)	Historic England have visited and provided strategic advice.
	OWNER TYPE:	Religious organisation	
	LIST ENTRY NUMBER:	1317315	Contact: Sarah Morrison 01223 582723

© Email 27th of May 2021

PRIORITY CATEGORIES

Immediate risk of further rapid deterioration or loss of fabric; no А

- Immediate risk of further rapid deterioration or loss of fabric; solution agreed but not yet В implemented.
- C Slow decay; no solution agreed.
- D Slow decay; solution agreed but F not yet implemented.
 E Under repair or in fair to good repair, but no user lidentified; or under threat of vacancy with no obvious new user (applicable only to buildings capable of beneficial use) use).

Repair scheme in progress and (where applicable) end use or user identified; or functionally redundant buildings with new use agreed but not yet implemented.

NOTE Last year's priority category is shown in brackets (otherwise, New Entry is noted).

- CA LB
- LB LPA NP RPG SM
- Conservation Area Listed Building Local Planning Authority National Park Registered Park and Garden Scheduled Monument
- UA Unitary Authority WHS World Heritage Site

HERITAGE AT RISK 2022 / EAST OF ENGLAND / PETERBOROUGH, CITY OF (UA)

Second Pro-	SITE NAME:	Church of St Andrew, Church Street, Northborough	Late C12 nave; west end with four thin buttresses with gabled bellcote. Parapet with dog tooth frieze and moulded
-	DESIGNATION:	Listed Place of Worship grade I, CA	coping. C13 aisles. Chancel contains two windows with reticulated tracery. Very large south chantry chapel commissioned by Geoffrey or Henry Delamore. Mrs Oliver
TAL FA	CONDITION:	Very bad	Cromwell reputed to be buried beneath. Splendid C16 funerary monument. Chancel roof covering leaking; south
	PRIORITY CATEGORY:	A (A)	chapel floor and elsewhere: much algal growth indicative of
	OWNER TYPE:	Religious organisation	excessively high moisture retention. External drainage probably faulty. Historic England currently in discussion
	LIST ENTRY NUMBER:	1126693	with Parish to discuss options.
listoric England			Contact: Sarah Morrison 01223 582723

© Hist

SITE NAME:	Fletton churchyard cross		
DESIGNATION:	Scheduled Monument, LB grade II	LIST ENTRY NUMBER:	1006839
CONDITION:	Generally unsatisfactory with major localised problems	TREND:	Declining
PRINCIPAL VULNERABILITY:	Natural erosion - moderate	NEW ENTRY?:	No
OWNER TYPE:	Religious organisation	CONTACT:	David Kenny 01223 582760
SITE NAME:	Four bowl barrows 690m and 550m ESE of The	Willows, Borough Fe	n
DESIGNATION:	Scheduled Monument	LIST ENTRY NUMBER:	1021314
CONDITION:	Extensive significant problems	TREND:	Declining
PRINCIPAL VULNERABILITY:	Arable ploughing	NEW ENTRY?:	No
OWNER TYPE:	Local authority, multiple owners	CONTACT:	David Kenny 01223 582760
SITE NAME:	Bowl barrow 550m south east of Hill Farm, Eye		
DESIGNATION:	Scheduled Monument	LIST ENTRY NUMBER:	1021304
CONDITION:	Extensive significant problems	TREND:	Declining
PRINCIPAL VULNERABILITY:	Arable ploughing	NEW ENTRY?:	No
OWNER TYPE:	Private	CONTACT:	David Kenny 01223 582760
SITE NAME:	Bowl barrow 570m north east of Slipe Farm, Eye	2	
DESIGNATION:	Scheduled Monument	LIST ENTRY NUMBER:	1021303
CONDITION:	Extensive significant problems	TREND:	Declining
PRINCIPAL VULNERABILITY:	Arable ploughing	NEW ENTRY ?:	No
OWNER TYPE:	Private	CONTACT:	David Kenny 01223 582760
SITE NAME:	Site revealed by aerial photography east of Lolha	m Hall, Maxey	
DESIGNATION:	Scheduled Monument	LIST ENTRY NUMBER:	1006827
CONDITION:	Extensive significant problems	TREND:	Declining
PRINCIPAL VULNERABILITY:	Arable ploughing	NEW ENTRY?:	No
OWNER TYPE:	Mixed, multiple owners	CONTACT:	David Kenny 01223 582760
SITE NAME:	Three bowl barrows 390m north west of The Fi	rs, Newborough	
DESIGNATION:	Scheduled Monument	LIST ENTRY NUMBER:	1021317
CONDITION:	Extensive significant problems	TREND:	Declining
PRINCIPAL VULNERABILITY:	Arable ploughing	NEW ENTRY ?:	No
OWNER TYPE:	Private	CONTACT:	David Kenny 01223 582760

PRIORITY CATEGORIES

- Immediate risk of further rapid deterioration or loss of fabric; no А
- Immediate risk of further rapid deterioration or loss of fabric; solution agreed but not yet В implemented.
- C Slow decay; no solution agreed.

 D Slow decay; solution agreed but F not yet implemented.
 E Under repair or in fair to good repair, but no user identified; or under threat of vacancy with no obvious new user (applicable only to buildings capable of beneficial use) use).

Repair scheme in progress and (where applicable) end use or user identified; or functionally redundant buildings with new use agreed but not yet implemented.

NOTE Last year's priority category is shown in brackets (otherwise, New Entry is noted).

- CA Conservation Area LB Listed Building LPA Local Planning Authon NP National Park RPG Registered Park and 0 SM Scheduled Monumen UA Unitary Authority WHS World Heritage Site Conservation Area Listed Building Local Planning Authority National Park Registered Park and Garden Scheduled Monument

HERITAGE AT RISK 2022 / EAST OF ENGLAND / PETERBOROUGH, CITY OF (UA)

SITE NAME:	Three bowl barrows and a ring ditch 590m and	500m north west of T	he Four Winds, Newborough		
DESIGNATION:	Scheduled Monument	LIST ENTRY NUMBER:	1021318		
CONDITION:	Extensive significant problems	TREND:	Declining		
PRINCIPAL VULNERABILITY:	Arable ploughing	NEW ENTRY ?:	No		
OWNER TYPE:	Private	CONTACT:	David Kenny 01223 582760		
SITE NAME:		A Bronze Age post alignment and timber platform at Flag Fen and associated Bronze Age and later field systems and settlement to either side of the Northey Road., Thorney			
DESIGNATION:	Scheduled Monument	LIST ENTRY NUMBER:	1406460		
CONDITION:	Generally unsatisfactory with major localised problems	TREND:	Declining		
PRINCIPAL VULNERABILITY:	Drainage/dewatering	NEW ENTRY?:	No		
OWNER TYPE:	Local authority, multiple owners	CONTACT:	James Albone 01223 582781		
SITE NAME:	Bowl barrow 225m north east of Prior's Fen Far	m, Thorney			
DESIGNATION:	Scheduled Monument	LIST ENTRY NUMBER:	1021311		
CONDITION:	Extensive significant problems	TREND:	Declining		
PRINCIPAL VULNERABILITY:	Arable ploughing	NEW ENTRY?:	No		
OWNER TYPE:	Commercial company	CONTACT:	David Kenny 01223 582760		
SITE NAME:	Bowl barrow 430m north east of Prior's Fen Far	m, Thorney			
DESIGNATION:	Scheduled Monument	LIST ENTRY NUMBER:	1021310		
CONDITION:	Extensive significant problems	TREND:	Declining		
PRINCIPAL VULNERABILITY:	Arable ploughing	NEW ENTRY ?:	No		
OWNER TYPE:	Commercial company CONTACT: David Kenny 012		David Kenny 01223 582760		
SITE NAME:	Bowl barrow 490m west of Gores Farm, Thorne	ey			
DESIGNATION:	Scheduled Monument	LIST ENTRY NUMBER:	1021307		
CONDITION:	Extensive significant problems	TREND:	Declining		
PRINCIPAL VULNERABILITY:	Arable ploughing	NEW ENTRY?:	No		
OWNER TYPE:	Commercial company	CONTACT:	David Kenny 01223 582760		
SITE NAME:	Bowl barrow 730m WSW of Gores Farm, Thor	ney			
DESIGNATION:	Scheduled Monument	LIST ENTRY NUMBER:	1021308		
CONDITION:	Extensive significant problems	TREND:	Declining		
PRINCIPAL VULNERABILITY:	Arable ploughing	NEW ENTRY?:	No		
OWNER TYPE:	Commercial company	CONTACT:	David Kenny 01223 582760		
SITE NAME:	Bowl barrow 780m east of Bar Pasture Farm, Th	orney			
DESIGNATION:	Scheduled Monument	LIST ENTRY NUMBER:	1021309		
CONDITION:	Extensive significant problems	TREND:	Declining		
PRINCIPAL VULNERABILITY:	Arable ploughing	NEW ENTRY?:	No		
OWNER TYPE:	Commercial company	CONTACT:	David Kenny 01223 582760		
SITE NAME:	Bowl barrow 880m south west of Singlecote Co	ttage, Thorney			
DESIGNATION:	Scheduled Monument	LIST ENTRY NUMBER:	1021312		
CONDITION:	Extensive significant problems	TREND:	Declining		
PRINCIPAL VULNERABILITY:	Arable ploughing	NEW ENTRY ?:	No		

PRIORITY CATEGORIES

Immediate risk of further rapid deterioration or loss of fabric; no А

Immediate risk of further rapid deterioration or loss of fabric; solution agreed but not yet В

implemented. C Slow decay; no solution agreed.

 D Slow decay; solution agreed but F not yet implemented.
 E Under repair or in fair to good repair, but no user identified; or under threat of vacancy with no obvious new user (applicable only to buildings capable of beneficial use) use).

Repair scheme in progress and (where applicable) end use or user identified; or functionally redundant buildings with new use agreed but not yet implemented.

NOTE Last year's priority category is shown in brackets (otherwise, New Entry is noted).

ABBREVIATIONS

CA Conservation Area LB Listed Building LPA Local Planning Authon NP National Park RPG Registered Park and 0 SM Scheduled Monumen UA Unitary Authority WHS World Heritage Site

- Conservation Area Listed Building Local Planning Authority National Park Registered Park and Garden Scheduled Monument

HERITAGE AT RISK 2022 / EAST OF ENGLAND / PETERBOROUGH, CITY OF (UA) / SOUTHEND-ON-SEA (UA) / BABERGH

SITE NAME:	Two bowl barrows 940m south east of Bar Pasture Farm, Thorney		
DESIGNATION:	Scheduled Monument	LIST ENTRY NUMBER:	1021313
CONDITION:	Extensive significant problems	TREND:	Declining
PRINCIPAL VULNERABILITY:	Arable ploughing	NEW ENTRY?:	No
OWNER TYPE:	Private	CONTACT:	David Kenny 01223 582760

LINCOLNSHIRE

PETERBOROUGH, CITY OF (UA) / SOUTH KESTEVEN

SITE NAME:	Settlement site east of Uffington and Barnack Station, Barnack / Uffington / Bainton		
DESIGNATION:	Scheduled Monument	LIST ENTRY NUMBER:	1006792
CONDITION:	Extensive significant problems	TREND:	Declining
PRINCIPAL VULNERABILITY:	Arable ploughing	NEW ENTRY ?:	No
OWNER TYPE:	Mixed, multiple owners	CONTACT:	David Kenny 01223 582760

SOUTHEND-ON-SEA (UA)

	SITE NAME:	Manor House, Suttons Road, South Shoebury	House, 1681. Currently vacant, last used as residential quarters. Re-use of the building is complicated by its
	DESIGNATION:	Listed Building grade II*	location within a military site. A serious dry rot problem was treated 1998 to 2003 but has caused considerable
	CONDITION:	Poor	damage to the interior. The building has been vacant for many years. Rigid application of three-year break clause in
	OCCUPANCY:	Vacant/not in use	all long leases granted by Ministry of Defence has seriously
	PRIORITY CATEGORY:	A (A)	worsened potential for reuse by charitable trusts. Defective rainwater goods were repaired in 2018 to address serious
	OWNER TYPE:	Government or agency	water ingress. The overall condition of the building continues to decline.
© Historic England	LIST ENTRY NUMBER:	1306855	Contact: Sheila Stones 01223 582716

SITE NAME:	Crowstone, Westcliff-on-sea		
DESIGNATION:	Conservation Area	NEW ENTRY ?:	No
CONDITION:	Very bad	TREND:	Deteriorating significantly
VULNERABILITY:	Low	CONTACT:	Abbie Greenwood (LPA) 01702 215004

SUFFOLK

BABERGH

-			
	SITE NAME:	Barn north east of Bentley Hall, Bentley Hall Road, Bentley	Barn built C15, timber-framed and brick nogging. It is redundant and is only suitable for a very low-key use. It is
and the standard	DESIGNATION:	Listed Building grade I	structurally unstable and water is penetrating the walls in places, accelerating decay of its structure. Urgent Works
A second second	CONDITION:	Very bad	Notice served and some repairs implemented. Fully detailed and costed schedule of repairs has been prepared.
Service and the service of the servi	OCCUPANCY:	Vacant/not in use	Historic England and the Local Planning Authority are
ALL - MARK	PRIORITY CATEGORY:	D (D)	currently engaged in pre-application discussions with the owner to secure a long term use for the barn.
A CONTRACTOR	OWNER TYPE:	Private	
© Historic England	LIST ENTRY NUMBER:	1351965	Contact: Lynette Fawkes 01223 582751

SITE NAME:	Roman villa north east of Rodbridge House, Long Melford		
DESIGNATION:	Scheduled Monument	LIST ENTRY NUMBER:	1005969
CONDITION:	Extensive significant problems	TREND:	Declining
PRINCIPAL VULNERABILITY:	Arable ploughing	NEW ENTRY?:	No
OWNER TYPE:	Commercial company	CONTACT:	David Kenny 01223 582760

PRIORITY CATEGORIES

- Immediate risk of further rapid deterioration or loss of fabric; no А
- solution agreed. Immediate risk of further rapid deterioration or loss of fabric; В solution agreed but not yet implemented.
- C Slow decay; no solution agreed.

 D Slow decay; solution agreed but F not yet implemented.
 E Under repair or in fair to good repair, but no user identified; or under threat of vacancy with no obvious new user (applicable only to buildings capable of beneficial use) use).

Repair scheme in progress and (where applicable) end use or user identified; or functionally redundant buildings with new use agreed but not yet implemented.

NOTE Last year's priority category is shown in brackets (otherwise, New Entry is noted).

- CA LB
- LPA NP RPG SM
- Conservation Area Listed Building Local Planning Authority National Park Registered Park and Garden Scheduled Monument
- UA Unitary Authority WHS World Heritage Site

HERITAGE AT RISK 2022 / EAST OF ENGLAND / BABERGH / WEST SUFFOLK

SITE NAME:

SITE NAME:	Wissington ring ditch cluster, Nayland-with-Wissing	gton	
DESIGNATION:	Scheduled Monument	LIST ENTRY NUMBER:	1003758
CONDITION:	Extensive significant problems	TREND:	Declining
PRINCIPAL VULNERABILITY:	Arable ploughing	NEW ENTRY?:	No
OWNER TYPE:	Commercial company	CONTACT:	David Kenny 01223 582760
SITE NAME:	Wood Hall moated site, Sudbury		
DESIGNATION:	Scheduled Monument	LIST ENTRY NUMBER:	1005997
CONDITION:	Generally unsatisfactory with major localised problems	TREND:	Improving
PRINCIPAL VULNERABILITY:	Scrub/tree growth	NEW ENTRY?:	No
OWNER TYPE:	Local authority	CONTACT:	David Kenny 01223 582760

WEST SUFFOLK

	SITE NAME:	Moreton Hall, Bury St. Edmunds	Robert Adam house of 1773. High-level repairs and
	DESIGNATION:	Listed Building grade II*	repairs to the decorative external features are needed. Historic England is in discussion with the school and the
	CONDITION:	Poor	Local Planning Authority about how the repair works might be achieved. In 2022 Historic England is working alongside
	OCCUPANCY:	Occupied/in use	the owner and the Local Authority to consider options for
	PRIORITY CATEGORY:	C (C)	the long term future of this building. Discussions are ongoing.
	OWNER TYPE:	Educational (independent)	
	LIST ENTRY NUMBER:	1022597	Contact: Clare Campbell 01223 582738

Pakenham Windmill, Thieves

© Historic England



© Historic England



finial, 4 patent sails and fantail. 2 pairs of stones on 2nd Lane, Pakenham floor. The cap is displaced and the tar is trapping water DESIGNATION: Listed Building grade II* inside the wall. Water ingress to south side and timber decay. Condition survey completed in 2021; owner CONDITION: Very bad considering the next steps. OCCUPANCY: Vacant/not in use PRIORITY CATEGORY: A (New entry) OWNER TYPE: Private LIST ENTRY NUMBER: 1376861 Contact: Domenico D'Alessandro 01223 582742

SITE NAME: Originally a Benedictine convent, converted to a college Stoke College, Stoke-by-Clare and then a mansion after the Dissolution. Repairs required DESIGNATION: Listed Building grade II*, CA to the roof and other areas of the building. Discussions ongoing. CONDITION: Fair OCCUPANCY: Occupied/in use PRIORITY CATEGORY: C (C) OWNER TYPE: Private LIST ENTRY NUMBER: 1265211 Contact: Lynette Fawkes 01223 582751

© Historic England

	SITE NAME:	The Umbrello, Great Saxham Hall, Chevington Road, Great Saxham, The Saxhams	Early C19 Coade stone folly. Very poor condition with roof and water ingress rusting iron core. Following discussions with Historic England and the Local Planning
	DESIGNATION:	Listed Building grade II*	Authority, consent has been granted for the repair of the structure and its relocation on a new site on the estate.
Historic England	CONDITION:	Very bad	The consent sets out a timeframe in which the works must be undertaken.
	OCCUPANCY:	N/A	
	PRIORITY CATEGORY:	B (B)	
	OWNER TYPE:	Private	
	LIST ENTRY NUMBER:	1031410	Contact: Lynette Fawkes 01223 582751

PRIORITY CATEGORIES

© His

- Immediate risk of further rapid deterioration or loss of fabric; no А
- solution agreed. Immediate risk of further rapid deterioration or loss of fabric; в solution agreed but not yet implemented.
- C Slow decay; no solution agreed.
- Slow decay; solution agreed but F not yet implemented. Under repair or in fair to good repair, but no user identified; or under threat of vacancy with no

D

Е

obvious new user (applicable only to buildings capable of beneficial use).

Repair scheme in progress and (where applicable) end use or user identified; or functionally redundant buildings with new use agreed but not yet implemented.

NOTE Last year's priority category is shown in brackets (otherwise, New Entry is noted).

Tower mill, c.1820, featuring a dome-shaped cap with

eviations
Conservation Area Listed Building
Local Planning Authority
National Park
Registered Park and Garden
Scheduled Monument
Unitary Authority
World Heritage Site

HERITAGE AT RISK 2022 / EAST OF ENGLAND / WEST SUFFOLK



Parish church dated to 1841, by William Ranger (c1800-1863); east end remodelled 1875 by J Drayton Wyatt. Church of St John, St Johns Street, Bury St. Edmunds White brick with red brick to the interior of the high Listed Place of Worship grade entrance porch within the base of the tower. Early English II*, CA style nave and chancel, north and south aisles, west tower with spire and entry. Water penetration from nave roof Poor and gutters. Major repairs part funded by the National C (C) Lottery Heritage Fund Grants for Places of Worship were completed in 2020. Additional repair works are still Religious organisation required. 1135148 Contact: Domenico D'Alessandro 01223 582742

Contact: Trudi Hughes 01223 582739

© Historic England



	SITE NAME:	Church of St Mary, Church Road, Market Weston	Largely C14, restored 1846-7 by Cottingham and again in 1888-9. Nave, chancel, south porch and west tower
	DESIGNATION:	Listed Place of Worship grade II*	constructed mainly in flint rubble with plain freestone dressings. Hammerbeam nave roof structure, possibly C17.
	CONDITION:	Very bad	Roof coverings of plain tiles, with parapets. C15 south porch and five-stage tower. Nave roof truss has failed;
	PRIORITY CATEGORY:	A (A)	tie bars do not appear to have arrested movement. Major
	OWNER TYPE:	Religious organisation	roof repairs required. Window in chancel has been supported and blocked to stop the stained glass from
	LIST ENTRY NUMBER:	1283638	blowing out and structural collapse. Architect investigating sources of grants with the congregation.
			8 8 8

© Nicholas Warns Architects

SITE NAME:	Mildenhall Roman site		
DESIGNATION:	Scheduled Monument	LIST ENTRY NUMBER:	1006037
CONDITION:	Extensive significant problems	TREND:	Declining
PRINCIPAL VULNERABILITY:	Arable ploughing	NEW ENTRY ?:	No
OWNER TYPE:	Mixed, multiple owners	CONTACT:	David Kenny 01223 582760
SITE NAME:	Round barrows, Risby Poor's Heath East, Flemp	ton / Lackford / Risby	
DESIGNATION:	Scheduled Monument	LIST ENTRY NUMBER:	1006038
CONDITION:	Generally unsatisfactory with major localised problems	TREND:	Declining
PRINCIPAL VULNERABILITY:	Arable ploughing	NEW ENTRY?:	No
OWNER TYPE:	Mixed, multiple owners	CONTACT:	David Kenny 01223 582760
SITE NAME:	Sites north west and south east of Fornham All	Saints, Fornham All Sa	ints / Hengrave
DESIGNATION:	Scheduled Monument, 2 CAs	LIST ENTRY NUMBER:	1006018
CONDITION:	Generally unsatisfactory with major localised problems	TREND:	Declining
PRINCIPAL VULNERABILITY:	Arable ploughing	NEW ENTRY?:	No
OWNER TYPE:	Mixed, multiple owners	CONTACT:	David Kenny 01223 582760
SITE NAME:	Three bowl barrows 750m south west of Pin Fa	rm, Gazeley	
DESIGNATION:	Scheduled Monument	LIST ENTRY NUMBER:	1018103
CONDITION:	Extensive significant problems	TREND:	Declining
PRINCIPAL VULNERABILITY:	Arable ploughing	NEW ENTRY?:	No
OWNER TYPE:	Commercial company	CONTACT:	David Kenny 01223 582760
SITE NAME:	Two bowl barrows 150m south east of Warren	nill Farm, Herringswel	I
DESIGNATION:	Scheduled Monument	LIST ENTRY NUMBER:	1018674
CONDITION:	Extensive significant problems	TREND:	Declining
PRINCIPAL VULNERABILITY:	Arable ploughing	NEW ENTRY?:	No
OWNER TYPE:	Commercial company	CONTACT:	David Kenny 01223 582760

PRIORITY CATEGORIES

Immediate risk of further rapid deterioration or loss of fabric; no А

D

Е

solution agreed. Immediate risk of further rapid deterioration or loss of fabric; В solution agreed but not yet implemented.

C Slow decay; no solution agreed.

Slow decay; solution agreed but F not yet implemented.

Under repair or in fair to good repair, but no user identified; or under threat of vacancy with no obvious new user (applicable only to buildings capable of beneficial use).

Repair scheme in progress and (where applicable) end use or user identified; or functionally redundant buildings with new use agreed but not yet implemented.

NOTE Last year's priority category is shown in brackets (otherwise, New Entry is noted).

ABBREVIATIONS

CA

LB LPA

- Conservation Area Listed Building Local Planning Authority National Park NP RPG
- Registered Park and Garden Scheduled Monument SM

UA WHS Unitary Authority World Heritage Site

HERITAGE AT RISK 2022 / EAST OF ENGLAND / WEST SUFFOLK / MID SUFFOLK

SITE NAME:	East Low Hill tumulus, Rushbrooke with Roughar	m	
DESIGNATION:	Scheduled Monument	LIST ENTRY NUMBER:	1002974
CONDITION:	Generally unsatisfactory with major localised problems	TREND:	Declining
PRINCIPAL VULNERABILITY:	Subsidence	NEW ENTRY?:	No
OWNER TYPE:	Private	CONTACT:	David Kenny 01223 582760
SITE NAME:	Haverhill Hamlet Road, Haverhill		
DESIGNATION:	Conservation Area, 12 LBs	NEW ENTRY?:	No
CONDITION:	Poor	TREND:	Deteriorating
VULNERABILITY:	Medium	CONTACT:	Claire Johnson (LPA) 01284 757339
SITE NAME:	Haverhill Queen Street, Haverhill		
DESIGNATION:	Conservation Area, 9 LBs	NEW ENTRY?:	No
CONDITION:	Fair	TREND:	Deteriorating
VULNERABILITY:	Medium	CONTACT:	Claire Johnson (LPA) 01284 757339
SITE NAME:	Newmarket, Newmarket / Snailwell		
DESIGNATION:	Conservation Area, 109 LBs	NEW ENTRY?:	No
CONDITION:	Very bad	TREND:	Deteriorating significantly
VULNERABILITY:	Medium	CONTACT:	Claire Johnson (LPA) 01284 757339

MID SUFFOLK

Day Martin	SITE NAME:	Badley Hall barn 100 metres south east of Badley Hall, Badley	A very well built and unusually complete C15 or early C16 timber-framed barn on a flint rubble plinth. Timber frame
	DESIGNATION:	Listed Building grade II*, SM, CA	in need of repair. Historic England are currently reviewing the condition prior to further discussion with the owner
	CONDITION:	Poor	and Local Authority about options for the building.
	OCCUPANCY:	Vacant/not in use	
	PRIORITY CATEGORY:	C (C)	
18 × 19	OWNER TYPE:	Private	
	LIST ENTRY NUMBER:	1231085	Contact: Trudi Hughes 01223 582739

© Historic England



	SITE NAME:	Badley Hall dovecote 60 metres east of Badley Hall, Badley	A rare example of a near-complete C16 timber-framed dovecote. Some nesting boxes remain. First phase of a
	DESIGNATION:	Listed Building grade II*, CA	repair programme carried out in 2013 but further work needed. Historic England are currently reviewing the
	CONDITION:	Poor	condition of the building, discussing sources of funding for further repairs with the owner and a strategy for a repair
	OCCUPANCY:	Vacant/not in use	project.
	PRIORITY CATEGORY:	D (D)	
and	OWNER TYPE:	Private	
	LIST ENTRY NUMBER:	1231084	Contact: Trudi Hughes 01223 582739

© Historic England

PRIORITY CATEGORIES

- Immediate risk of further rapid deterioration or loss of fabric; no А
- Immediate risk of further rapid deterioration or loss of fabric; solution agreed but not yet В implemented.
- C Slow decay; no solution agreed.
- D Slow decay; solution agreed but F not yet implemented.
 E Under repair or in fair to good repair, but no user identified; or under threat of vacancy with no obvious new user (applicable only to buildings capable of beneficial use) use).

Repair scheme in progress and (where applicable) end use or user identified; or functionally redundant buildings with new use agreed but not yet implemented.

NOTE Last year's priority category is shown in brackets (otherwise, New Entry is noted).

- CA Conservation Area LB Listed Building LPA Local Planning Authon NP National Park RPG Registered Park and 0 SM Scheduled Monumen UA Unitary Authority WHS World Heritage Site Conservation Area Listed Building Local Planning Authority National Park Registered Park and Garden Scheduled Monument

HERITAGE AT RISK 2022 / EAST OF ENGLAND / MID SUFFOLK

HERITAGE AT RISK 2022 / EAST C)F ENGLAND / MID SUF	FOLK	
	SITE NAME:	Grand Stairs and Grotto, 50 metres west of Shrubland Hall, Barham	Part of the extensive gardens at Shrubland Hall, the staircase leads from the Balcony Garden to the Lower Panel Garden. Modelled on the gardens at Villa D'Este,
	DESIGNATION:	Listed Building grade II*, RPG grade I	Tivoli, Italy. They are known colloquially as 'The 100 Steps' At the bottom of the fourth flight, they divide into two geometric flights under which a grotto has been formed. Vegetation is overtaking the steps and the ornate detail and the grotto is damaged. Condition is deteriorating. Historic
	CONDITION:	Poor	
	OCCUPANCY:	N/A	England is actively working with the owner and the Local
The second second second	PRIORITY CATEGORY:	A (A)	Authority to devise a scheme of repair and discussions are ongoing.
© Historic England	OWNER TYPE:	Private	0 0
	LIST ENTRY NUMBER:	1279509	Contact: Lynette Fawkes 01223 582751
	SITE NAME:	Shrubland Hall, including attached Screen Walling on east Side, and Terraces and Balustrading on south and west Sides, Barham	Country House built in three phases; 1770 by Paine, 183 by Gandy Deering and 1830 by Charles Barry who adde the Italianate elements of the design. The building is suffering from water ingress, internal and external damag to decorative plasterwork and stonework and rampant black mould as well as fungal growth. Ceilings have large areas of lathe and plaster damage. Stonework on the balustrades has been severely eroded. The condition of building and decorative elements is deteriorating. Histor England and the Local Authority are actively working wit
	DESIGNATION:	Listed Building grade II*, RPG grade I	
/ and h	CONDITION:	Very bad	
and the second second second	OCCUPANCY:	Part occupied/part in use	the owner and discussions are ongoing
© Historic England	PRIORITY CATEGORY:	A (A)	
	OWNER TYPE:	Private	
	LIST ENTRY NUMBER:	1033252	Contact: Lynette Fawkes 01223 582751
	SITE NAME:	Terrace Known as the Balcony Garden, including Balustrading and Pavilion, Barham	Part of the extensive gardens at Shrubland Hall designed by Sir Charles Barry. Balustrading, seating recesses and pavilion atop retaining wall, enclosing three sides of the
12	DESIGNATION:	Listed Building grade II*, RPG grade I	rectangular terrace extending below the west front of Shrubland Hall. The pavilion is positioned on the Hall's central axis and provides visual and physical access to the
	CONDITION:	Poor	Grand Stairs. Decorative stonework has been severely eroded and the overall condition of the structures is
	OCCUPANCY:	N/A	deteriorating. Historic England is actively working with the
A CONTRACTOR OF			asymptotic and the Level Authentity and discussions and

© Historic England



© Historic England

SITE NAME:	west of Shrubland Hall, Barham Sir Charles Barry. The terrace exter	Part of the extensive gardens at Shrubland Hall designed by Sir Charles Barry. The terrace extends almost across the
designation:	Listed Building grade II*, RPG grade I	whole width of the west front of Shrubland Hall. Contains a cannon captured in 1855. Gravel paths overrun with vegetation and decorative urns in a poor condition - some
CONDITION:	Poor missing. Roots of vegetation are	missing. Roots of vegetation are wedded between the
OCCUPANCY:	N/A	masonry to the southern end of the terrace. Condition is declining. Historic England is actively working with the
PRIORITY CATEGORY:	A (A)	owner and the Local Authority and discussions are ongoing.
OWNER TYPE:	6.5	
LIST ENTRY NUMBER:	1207906	Contact: Lynette Fawkes 01223 582751

ongoing.

PRIORITY CATEGORIES

- Immediate risk of further rapid deterioration or loss of fabric; no А
- Immediate risk of further rapid deterioration or loss of fabric; solution agreed but not yet В implemented.
- C Slow decay; no solution agreed.

D

Е

PRIORITY CATEGORY:

LIST ENTRY NUMBER:

OWNER TYPE:

A (New entry)

Private

1352051

Slow decay: solution agreed but F not yet implemented. Under repair or in fair to good repair, but no user identified; or under threat of vacancy with no obvious new user (applicable only to buildings capable of beneficial use) use).

Repair scheme in progress and (where applicable) end use or user identified; or functionally redundant buildings with new use agreed but not yet implemented.

NOTE Last year's priority category is shown in brackets (otherwise, New Entry is noted).

owner and the Local Authority and discussions are

Contact: Lynette Fawkes 01223 582751

- CA LB
- LPA NP RPG SM
- Conservation Area Listed Building Local Planning Authority National Park Registered Park and Garden Scheduled Monument

- UA Unitary Authority WHS World Heritage Site

HERITAGE AT RISK 2022 / EAST OF ENGLAND / MID SUFFOLK

	SITE NAME:	Poplar Farmhouse, Brome and Oakley	Two-storey farmhouse, timber framed and plastered with a thatched roof. Main range built c1400 with late C16 cross-
	DESIGNATION:	Listed Building grade II*	wing, forming T-shape plan. Rare single-ended Wealden form, and very rare combination of queen posts and king
	CONDITION:	Very bad	posts to roof. Part of roof structure, some walls and parts of the interior destroyed by accidental fire in April 2016.
	OCCUPANCY:	Vacant/not in use	Consent for a programme of repair, with demolition of some less historically significant and badly damaged parts
	PRIORITY CATEGORY:	D (D)	some less historically significant and badly damaged parts of the building has been granted but this has not yet been
	OWNER TYPE:	Private	implemented.
ngland	LIST ENTRY NUMBER:	1284932	Contact: David Eve 01223 582721

© Historic Eng



	SITE NAME:	Grand Stairs and Grotto 50 metres west of Shrubland Hall, Coddenham	Part of the extensive gardens at Shrubland Hall, the staircase leads from the Balcony Garden to the Lower Panel Garden. Modelled on the gardens at Villa D'Este,
	DESIGNATION:	Listed Building grade II*, RPG grade I	Tivoli, Italy. They are known colloquially as 'The 100 Steps'. At the bottom of the fourth flight, they divide into two geometric flights under which a grotto has been formed.
	CONDITION:	Poor	Vegetation is overtaking the steps and the ornate detail and the grotto is damaged. Condition is deteriorating. Historic
In the	OCCUPANCY:	N/A	England is actively working with the owner and the Local
	PRIORITY CATEGORY:	A (C)	Authority to devise a scheme of repair and discussions are ongoing.
	OWNER TYPE:	Private	
	LIST ENTRY NUMBER:	1033241	Contact: Lynette Fawkes 01223 582751

© Historic England Archive



Loggia, balustrading and steps c1850; part of the SITE NAME: Lower Loggia and attached landscaping works by Sir Charles Barry for Sir WF Middleton. White limestone. The loggia is in the form of a Roman temple. Condition of decorative stonework is Balustrading and Steps 150 metres west of Shrubland Hall, Coddenham declining and suffering from vandalism. Historic England is actively working with the owner and the Local Authority Listed Building grade II*, RPG DESIGNATION: grade l and discussions are ongoing. CONDITION: Poor OCCUPANCY: Vacant/not in use PRIORITY CATEGORY: C (C) OWNER TYPE: Private LIST ENTRY NUMBER: 1284720 Contact: Lynette Fawkes 01223 582751

	SITE NAME:	Barn at Rook Hall, Eye	Late medieval timber framed barn with significant structural
	DESIGNATION:	Scheduled Monument	issues, requiring intervention to protect the special interest of the site. A Historic England Repair Grants for Heritage
	CONDITION:	Very bad	at Risk was awarded towards the cost of temporary works needed to stabilise the structure and implemented in June
	OCCUPANCY:	Vacant/not in use	2018. Site inspection April 2022 revealed that the east wa
	PRIORITY CATEGORY:	A (C)	of the barn is in very poor condition even though it is propped; there is a hole in the North elevation and some
	OWNER TYPE:	Private	of the associated structures are in poor condition. Owner considering next steps.
	LIST ENTRY NUMBER:	1005957	Contact: Slawek Utrata 01223 582725

© Historic England

© Historic England



	SITE NAME:	Barn 200 metres west of Hall's Farmhouse, Halls Lane, Norton	Timber-framed and weatherboarded barn, dated to c1489 by dendrochronology. High quality timber frame with some
Contra I	DESIGNATION:	Listed Building grade II*	rare features. Soleplates rotted and whole barn leaning sideways. Roof now beginning to show signs of cracking
	CONDITION:	Poor	and movement at plate level. Working with the owner, a Historic England Repair Grants for Heritage at Risk grant
	OCCUPANCY:	N/A	was awarded to assist with emergency propping and the commissioning of a structural survey. Further internal propping installed to prevent partial collapse. Consent
	PRIORITY CATEGORY:	B (B)	
	OWNER TYPE:	Private	granted for conversion to a private residence, but scheme not yet implemented.
	LIST ENTRY NUMBER:	1352406	Contact: David Eve 01223 582721

© Historic England

PRIORITY CATEGORIES

- Immediate risk of further rapid deterioration or loss of fabric; no А
- solution agreed. Immediate risk of further rapid deterioration or loss of fabric; В solution agreed but not yet implemented.
- C Slow decay; no solution agreed.
- Slow decay; solution agreed but F not yet implemented.

D

Е

Under repair or in fair to good repair, but no user identified; or under threat of vacancy with no obvious new user (applicable only to buildings capable of beneficial use).

Repair scheme in progress and (where applicable) end use or user identified; or functionally redundant buildings with new use agreed but not yet implemented.

NOTE Last year's priority category is shown in brackets (otherwise, New Entry is noted).

- CA LB
- LPA
- Conservation Area Listed Building Local Planning Authority National Park NP RPG
- Registered Park and Garden Scheduled Monument SM
- UA Unitary Authority WHS World Heritage Site

H

HERITAGE AT RISK 2022 / EAST C	F ENGLAND / MID SUF	FOLK	
	SITE NAME:	Church of St Mary, Hall Lane, Nettlestead	Church of C12 origins including nave walls and windows, one with distinctive Saxon-style carving. Similar reused
	DESIGNATION:	Listed Place of Worship grade I	fragments built into tower. Unrestored interior (except for chancel) with important medieval details including font,
	CONDITION:	Poor	piscina and pew bench ends with elaborate carvings.
III class	PRIORITY CATEGORY:	A (A)	Progressive corrosion of roof fixings is resulting in loss and slippage of roof tiles, recently on a large scale, posing risk
	OWNER TYPE:	Religious organisation	to the interior. Damp conditions reported, caused by cementitious render and ineffective drainage arrangements.
	LIST ENTRY NUMBER:	1263028	A grant from the Taylor Review Pilot was received in 2019 for holding repairs.
© Historic England			Contact: Trudi Hughes 01223 582739
1	SITE NAME:	Church of All Saints, Church Street, Stradbroke	Medieval parish church, considerably restored 1871-2 and 1879. Nave, chancel, north and south aisles both with
	DESIGNATION:	Listed Place of Worship grade II*, CA	chancel chapels; west tower, north and south porches, north vestry. Flint rubble, mostly faced in knapped flint. Slated roof to nave and chancel; aisle and chapel roofs
The all an applied	CONDITION:	Very bad	leaded. Fine C15 tower in four stages with crenellated parapet. Urgent repairs required to chapel and aisle roofs,
	PRIORITY CATEGORY:	A (A)	parapets, walls (including plaster), floors, rainwater goods,
	OWNER TYPE:	Religious organisation	drains and two windows. A Minor Repair Grant from the Taylor Review Pilot was received in 2019 to help with the
	LIST ENTRY NUMBER:	1032854	repair of rainwater goods.
© Historic England			Contact: Trudi Hughes 01223 582739
- Cont	SITE NAME:	Church of St Margaret, Little Green, Thrandeston	Medieval parish church dating from C15 apart from the C13 chancel, which was re-fenestrated in C15. The church
	DESIGNATION:	Listed Place of Worship grade I, CA	was fully restored c1870-80. Short gabled north porch has a C19 outer arch. There is damp throughout the interior of the church, which is particularly bad around the pews at
	CONDITION:	Poor	low level. A Minor Repair Grant from the Taylor Review Pilot was received in 2019 to help with repairs to the roof
	PRIORITY CATEGORY:	F (B)	and rainwater goods. In 2020 Historic England awarded a
	OWNER TYPE:	Religious organisation	Covid-19 Emergency Heritage at Risk grant for small urgent repairs.
	LIST ENTRY NUMBER:	1032763	Contact: Domenico D'Alessandro 01223 582742
D Historic England			
	SITE NAME:	Church of St Andrew, Church Road, Wingfield	Largely mid-14th century to early 15th century. Patronal church of the De La Poles, Dukes of Suffolk. Cracks and
A STATEMENT	DESIGNATION:	Listed Place of Worship grade I, CA	voiding on either side of the tower west and north faces; cracking at west end of north aisle. the voiding in the tower is of particular concern. Shingled roofs to nave and chancel
	CONDITION:	Poor	over internationally important funerary monuments. John
	PRIORITY CATEGORY:	A (New entry)	Wingfield monument [d. 1361] the cracking is a cause for concern. Katherine and Michael de la Pole monument: the
A PROPERTY AND A PROPERTY	OWNER TYPE:	Religious organisation	death watch beetle outbreak gives rise to significant concern. Parish have received advice from a Conservator
	LIST ENTRY NUMBER:	1032889	and to consider next steps
© Historic England			Contact: Trudi Hughes 01223 582739



		Contact: Trudi Hughes 01223 582739
SITE NAME:	Church of St Mary, Church Lane, Yaxley	Parish Church, C14 and located at the centre of the village. Significant restoration carried out in C19 by EL Blackburne
DESIGNATION:	Listed Place of Worship grade I	under the aegis of the Incumbent. There appears to be significant issues relating to structural movement at the east
CONDITION:	Very bad	end. Cracking evident on all three sides of the Chancel; some lintels dislocating; glazing pulling out of glazing
PRIORITY CATEGORY:	A (A)	grooves. There is a small flying buttress on the south side
OWNER TYPE:	Religious organisation	which is near to collapse. Poor rainwater goods. South aisle roof temporarily covered. A Minor Repair Grant from the
LIST ENTRY NUMBER:	1033114	Taylor Review Pilot was received in 2019 to help with repair to windows

© email | |-05-2022

Contact: Domenico D'Alessandro 01223 582742

PRIORITY CATEGORIES

- Immediate risk of further rapid deterioration or loss of fabric; no А
- Immediate risk of further rapid deterioration or loss of fabric; solution agreed but not yet В
- implemented. C Slow decay; no solution agreed.
- D Slow decay; solution agreed but F not yet implemented.
 E Under repair or in fair to good repair, but no user lidentified; or under threat of vacancy with no obvious new user (applicable only to buildings capable of beneficial use) use).

Repair scheme in progress and (where applicable) end use or user identified; or functionally redundant buildings with new use agreed but not yet implemented.

NOTE Last year's priority category is shown in brackets (otherwise, New Entry is noted).

- Conservation Area Listed Building Local Planning Authority National Park Registered Park and Garden Scheduled Monument
- CA Conservation Area LB Listed Building LPA Local Planning Authon NP National Park RPG Registered Park and 0 SM Scheduled Monumen UA Unitary Authority WHS World Heritage Site

HERITAGE AT RISK 2022 / EAST OF ENGLAND / MID SUFFOLK / EAST SUFFOLK

DESIGNATION:

CONDITION:

VULNERABILITY: TREND: NEW ENTRY ?:

OWNER TYPE:

LIST ENTRY NUMBER:

1000155

SITE NAME:	Baylham Roman site, Coddenham		
DESIGNATION:	Scheduled Monument	LIST ENTRY NUMBER:	1006033
CONDITION:	Extensive significant problems	TREND:	Declining
PRINCIPAL VULNERABILITY:	Metal detecting - unlicensed	NEW ENTRY?:	No
OWNER TYPE:	Private, multiple owners	CONTACT:	David Kenny 01223 582760
A	SITE NAME: Shrubland Hall, Coddenham / Hemingstone / Barham	Extensive mid-C C17 park, for wl	19 Italianate garden by Charles Barry set in nich Humphry Repton prepared a Red



© Historic England

Shrubland Hall, Coddenham / Hemingstone / Barham	Extensive mid-C19 Italianate garden by Charles Barry set C17 park, for which Humphry Repton prepared a Red
Registered Park and Garden grade I, 29 LBs, part in CA	Book in 1789 and William Wood's advised in 1808. The site is in divided ownership following sale in 2009, with subsequent erection of internal boundary fences.
Generally unsatisfactory with major localised problems	Management of the Old Hall landscape is relatively stable but the built garden features and planting around the
High	mansion have deteriorated significantly. Historic England is working with the owners and the Local Authority to
Declining	develop strategies to repair key features, improve management of the site, and safeguard its future.
No	
Private, multiple owners	

Contact: Christopher Laine 020 7973 3473

EAST SUFFOLK

© Historic England

© Historic England

	SITE NAME:	Martello Tower "Z", south east of Buckanay Farm, Alderton	Martello Tower Z forms part of a chain of Martello towers along the south and east coast of England dating from the
	DESIGNATION:	Scheduled Monument and Listed Building grade II	early C19. The tower has been unused since the Second World War. Whilst generally robust and structurally sound, a 2014 condition survey undertaken as part of the
	CONDITION:	Poor	National Lottery Heritage Fund 'Touching the Tide' Project has indicated the need for repairs to prevent water ingress.
	OCCUPANCY:	N/A	Further discussions with the owner are needed to cons
	PRIORITY CATEGORY:	A (A)	any urgent conservation works to the tower.
	OWNER TYPE:	Private	
1	LIST ENTRY NUMBER:	1006014 and 1030773	Contact: Slawek Utrata 01223 582725

	SITE NAME:	Whaley's, St James' Road, All Saints and St. Nicholas, South Elmham	Former farmhouse, mid to late C16. Two storeys and attics. Timber framed and rendered, with thatched roof, internal chimney stack and cross-entry. The thatched roof
	DESIGNATION:	Listed Building grade II*	is in a very poor condition and partially covered by tarpaulin. Several rafters and a purlin have failed. The
	CONDITION:	Poor	external render is deteriorating and damp is becoming an issue. Highly decorative plaster ceilings and fireplaces could
	OCCUPANCY:	Occupied/in use	be at risk from damp and water ingress.
ALCONT.	PRIORITY CATEGORY:	A (A)	
	OWNER TYPE:	Private	
	LIST ENTRY NUMBER:	1032000	Contact: Lynette Fawkes 01223 582751

Medieval castle built by Roger Bigod. Problems with the en ussions work to the and bailey urvey

A A A A A A A A A A A A A A A A A A A			
	小是		
	A COL	TRA	
Contraction of the second			The ALLEY
	4		AX
Constanting of the second		nana (iii	建建制

SITE NAME:	Bungay Castle, Bungay	Medieval castle built by Roger Bigod. Problems
DESIGNATION:	Scheduled Monument and Listed Building grade I, CA	southern C13 tower to the gatehouse have be addressed and urgent repairs completed. Disc ongoing over further repairs and conservation
CONDITION:	Fair	keep, northern gatehouse tower, and curtain ar walls. Conservation statement and condition su
OCCUPANCY:	N/A	currently being prepared to inform next steps.
PRIORITY CATEGORY:	B (B)	
OWNER TYPE:	Charity (heritage)	
LIST ENTRY NUMBER:	1006060 and 1034404	Contact: Slawek Utrata 01223 582725

© Historic England

PRIORITY CATEGORIES

- Immediate risk of further rapid deterioration or loss of fabric; no А
- Immediate risk of further rapid deterioration or loss of fabric; solution agreed but not yet В implemented.
- C Slow decay; no solution agreed.

 D Slow decay: solution agreed but F not yet implemented.
 E Under repair or in fair to good repair, but no user identified; or under threat of vacancy with no obvious new user (applicable only to buildings capable of beneficial use) use).

Repair scheme in progress and (where applicable) end use or user identified; or functionally redundant buildings with new use agreed but not yet implemented.

NOTE Last year's priority category is shown in brackets (otherwise, New Entry is noted).

- CA LB
- LPA NP RPG SM
- Conservation Area Listed Building Local Planning Authority National Park
 - Registered Park and Garden Scheduled Monument
- UA Unitary Authority WHS World Heritage Site

HERITAGE AT RISK 2022 / EAST O	f England / east su	FFOLK	
	SITE NAME:	Martello tower on golf course adjoining Woodbridge Haven, Felixstowe	Martello Tower T on Felixstowe Golf Course forms part of a chain of Martello towers along the south and east coast of England dating from the early C19 as part of the
U R	DESIGNATION:	Scheduled Monument, LB grade II	defences against possible Napoleonic invasion. Roof and walls in very poor condition with water penetration. Historic England in discussion with the owner over repairs
	CONDITION:	Poor	and interpretation.
All and a second second	OCCUPANCY:	Part occupied/part in use	
	PRIORITY CATEGORY:	D (D)	
© Historic England	OWNER TYPE:	Commercial company	
	LIST ENTRY NUMBER:	1006036	Contact: Trudi Hughes 01223 582739
	SITE NAME:	Friston Post Mill, Mill Road, Friston	One of the tallest post mills in the country. Built 1812 and operational until 1956. Restored in 1976; temporary
Mar Th	DESIGNATION:	Listed Building grade II*	supports added 2004; post out of alignment, trestle fractured and now in need of comprehensive and
	CONDITION:	Very bad	permanent repair. Historic England awaiting condition survey and reports believed to have been commissioned by
	OCCUPANCY:	N/A	the owner in order to progress a discussion on repairs.
	PRIORITY CATEGORY:	A (A)	The associated Mill House is also in a very poor condition; the roof is only partially intact and has been temporarily
	OWNER TYPE:	Private	repaired, but allows water penetration. Discussions to be resumed with the Local Planning Authority.
© Historic England	LIST ENTRY NUMBER:	1215741	Contact: Trudi Hughes 01223 582739
	SITE NAME:	Glevering Hall Orangery, Easton Road, Hacheston	Orangery built in classical style c1835. Architect Decimus Burton. Glass missing, especially from the dome, and
	DESIGNATION:	Listed Building grade II*	rusting iron cramps are forcing apart the stonework.
	CONDITION:	Very bad	Discussions regarding repair works ongoing.
	OCCUPANCY:	N/A	
	PRIORITY CATEGORY:	A (A)	
And and the Area and	OWNER TYPE:	Private	
All literation Franchised	LIST ENTRY NUMBER:	1377281	Contact: Lynette Fawkes 01223 582751
© Historic England			
	SITE NAME:	The Long Shop, Main Street, Leiston	The Long Shop, built in 1853 for the manufacture of portable steam engines, is now the centrepiece of this
EUN A A	DESIGNATION:	Listed Building grade II*, CA	museum of industrial heritage. Red brick with yellow brick dressings; pan tiled roof with three louvered ventilators at
	CONDITION:	Very bad	ridge level. Two storeys, nine bays long and three bays wide. Pan tiled roof in need of re-covering; 1970s glazed
	OCCUPANCY:	Occupied/in use	roof lights leak and require replacing; external window
	PRIORITY CATEGORY:	A (C)	joinery in dangerous condition; rainwater disposal arrangements require redesign. Second stage Heritage
	OWNER TYPE:	Charity (heritage)	Fund application failed in 2018; MEND application failed in 2022. Museum considering options.
© Historic England	LIST ENTRY NUMBER:	1287610	Contact: Trudi Hughes 01223 582739
	SITE NAME:	Mettingham Castle, Mettingham	Substantial remains of a medieval castle and college of
		Scheduled Monument, LB grade	canons. The site is in various ownerships. Repairs completed with grants from Historic England in 2009 to the
PERIO /	DESIGNATION:		keep and part of curtain wall, and in 2018 to a freestanding
61 . 18	CONDITION:	Poor	structure within the walls. However, further repairs to the gatehouse and the rest of the curtain wall are still urgently
	OCCUPANCY:	N/A	needed.
	PRIORITY CATEGORY:	A (B)	
	OWNER TYPE:	Private	
© Historic England	LIST ENTRY NUMBER:	1006055	Contact: Slawek Utrata 01223 582725

PRIORITY CATEGORIES

- Immediate risk of further rapid deterioration or loss of fabric; no А
- B Immediate risk of further rapid deterioration or loss of fabric; solution agreed.
 C Slow decay; no solution agreed.

 D Slow decay; solution agreed but F not yet implemented.
 E Under repair or in fair to good repair, but no user identified; or under threat of vacancy with no obvious new user (applicable only to buildings capable of beneficial use) use).

Repair scheme in progress and (where applicable) end use or user identified; or functionally redundant buildings with new use agreed but not yet implemented.

NOTE Last year's priority category is shown in brackets (otherwise, New Entry is noted).

- CA Conservation Area LB Listed Building LPA Local Planning Authon NP National Park RPG Registered Park and 0 SM Scheduled Monumen UA Unitary Authority WHS World Heritage Site Conservation Area Listed Building Local Planning Authority National Park Registered Park and Garden Scheduled Monument

HERITAGE AT RISK 2022 / EAST OF ENGLAND / EAST SUFFOLK

	SITE NAME:	Moat Farmhouse, Shadingfield, Shadingfield	C16 farmhouse with C19 alterations and brick wing to rear. Good quality timber frame, finely moulded beams and
	DESIGNATION:	Listed Building grade II*, SM	internal joists. Scheduled moated site. Under tarpaulin and scaffolded.
	CONDITION:	Poor	
	OCCUPANCY:	Part occupied/part in use	
	PRIORITY CATEGORY:	C (C)	
	OWNER TYPE:	Private	
ict Council	LIST ENTRY NUMBER:	1032132	Contact: Lynette Fawkes 01223 582751



© Waveney Distric

© Historic England

A REAL	SITE NAME:	Remains of Sibton Abbey, Sibton	Remains of a Cistercian abbey built in 1150. A Countryside Stewardship agreement enabled the abbey meadow to be
	DESIGNATION:	Scheduled Monument and Listed Building grade II	brought into appropriate management and part funded repair and consolidation of the bridge in 2018/19. A first phase of work focussed on the monks' refectory was
	CONDITION:	Poor	completed in June 2019 with further support from the owners and Historic England through a Repair Grants for
	OCCUPANCY:	N/A	Heritage at Risk grant. A second phase of work focussing
	PRIORITY CATEGORY:	F (F)	on remaining structures of the south range of the cloister is anticipated.
he.	OWNER TYPE:	Private	
	LIST ENTRY NUMBER:	1018327 and 1377160	Contact: David Kenny 01223 582760

Congregational Chapel, Halesworth Road, Walpole Congregational chapel, the core built originally as a dwelling SITE NAME: mid C16. First used as a chapel in 1647 and extended to the rear c.1700. Timber framed and plastered, some red DESIGNATION: Listed Building grade II* brick casing to the left hand gable end; double-span roof, mainly plaintiled. There is a tiered gallery on three sides CONDITION Poor supported on square columns and on one side by two OCCUPANCY: Part occupied/part in use barley sugar wrought iron posts. Brick floor. Eleven box nu un pews on the ground floor, the remaining seating comprising PRIORITY CATEGORY: D (New entry) simple benches. Historic England awarded a Repair Grant in 2022 for specialist investigations and reports to inform OWNER TYPE: Charity (heritage) urgent repair work. LIST ENTRY NUMBER: 1030448 © Historic England Contact: Sarah Morrison 01223 582723

	SITE NAME:	Church of St Andrew, The Street, Alderton	Parish church with ruinous west tower. Chancel rebuilt in 1862 and the nave restored in 1864. The condition of the
	DESIGNATION:	Listed Place of Worship grade II	drainage and guttering is unclear; however, there is significant evidence of damp within the church interior. The
	CONDITION:	Poor	ruinous tower is blocked off from the nave and is overgrown by trees and shrubs. Slow decay continues; r
	PRIORITY CATEGORY:	C (C)	solution yet agreed for either the church or the ruinous
	OWNER TYPE:	Religious organisation	tower. Ivy growth partially killed off; some work appears to have been completed. Review required.
	LIST ENTRY NUMBER:	1377186	Contact: Trudi Hughes 01223 582739

© Historic England

1 44

	SITE NAME:	Church of St John the Baptist, Low Street, Badingham	Parish church, medieval and later. It contains a very fine late C15 carved octagonal font, the faces of the bowl depicting
	DESIGNATION:	Listed Place of Worship grade I	the Seven Sacraments and the Baptism of Christ. Nave hammerbean roof is in very poor condition. The
1 23	CONDITION:	Very bad	congregation are seeking grant funding for the repairs.
Level A The	PRIORITY CATEGORY:	A (A)	
The Party	OWNER TYPE:	Religious organisation	
	LIST ENTRY NUMBER:	1030808	Contact: Domenico D'Alessandro 01223 582742

© Birdsall, Swash & Blackman Ltd

PRIORITY CATEGORIES

- Immediate risk of further rapid deterioration or loss of fabric; no А
- solution agreed. Immediate risk of further rapid deterioration or loss of fabric; В solution agreed but not yet implemented.
- C Slow decay; no solution agreed.
- Slow decay; solution agreed but F not yet implemented.

D

Е

Under repair or in fair to good repair, but no user identified; or under threat of vacancy with no obvious new user (applicable only to buildings capable of beneficial use).

Repair scheme in progress and (where applicable) end use or user identified; or functionally redundant buildings with new use agreed but not yet implemented.

NOTE Last year's priority category is shown in brackets (otherwise, New Entry is noted).

- CA
- LB LPA
- Conservation Area Listed Building Local Planning Authority National Park NP
- RPG Registered Park and Garden Scheduled Monument
- SM
- UA Unitary Authority WHS World Heritage Site

HERITAGE AT RISK 2022 / EAST OF ENGLAND / EAST SUFFOLK

	SITE NAME:	Church of St Margaret, Stoven, Brampton with Stoven	Parish church. C12 doorways. The lower portion of the tower is possibly medieval; remainder entirely rebuilt 1849-
	DESIGNATION:	Listed Place of Worship grade II*	50 in neo-Norman style. The tower is of flint rubble, the bell-chamber stage faced with knapped flint; the nave and
	CONDITION:	Poor	chancel are plastered; stone dressings. Slated roofs with courses of fish-scale slates. Poor construction in C19 has
	PRIORITY CATEGORY:	A (A)	resulted in serious structural failures in masonry,
	OWNER TYPE:	Religious organisation	particularly the south nave wall, and water penetration. Roof poor; interior fair; rainwater goods satisfactory.
	LIST ENTRY NUMBER:	1032100	Contact: Trudi Hughes 01223 582739

© Historic England

		Church built c1929-31 and is an interpretation of a late C15 East Anglian church constructed using concrete. The	
	DESIGNATION:	Listed Place of Worship grade II*	
	CONDITION:	Poor	
	PRIORITY CATEGORY:	A (A)	
	OWNER TYPE:	Religious organisation	
E	LIST ENTRY NUMBER:	1377388	Contact: Lynette Fawkes 01223 582751

© Historic England

- All	SITE NAME:	Church of St Edmund, Church Road, Kessingland	Large church with 30m high C15 tower, one of the biggest on the east coast. The thatched nave roof is in poor
c P	DESIGNATION:	Listed Place of Worship grade I	condition allowing water inside the church; rainwater management is poor. Congregation and local community
	CONDITION:	Poor	are actively fundraising.
	PRIORITY CATEGORY:	B (New entry)	
	OWNER TYPE:	Religious organisation	
THE REAL	LIST ENTRY NUMBER:	1 1 8 2 8 5 8	Contact: Domenico D'Alessandro 01223 582742

© Historic England

	SITE NAME:	Church of St Andrew, Church Road, Mutford	St Andrew's Mutford consists of a nave, rebuilt in the Late Medieval period but still evidently incorporating some
	DESIGNATION:	Listed Place of Worship grade I	Norman fabric in the lower portion of the wall. C14 chancel and south aisle, the 1891 south porch, the possibly
FAN	CONDITION:	Poor	CI4 galilee porch and the Saxo-Norman round tower, altered in the CI3 and then CI4y, when the octagonal bell
	PRIORITY CATEGORY:	C (C)	stage was added - the tallest round tower in Suffolk. It is
	OWNER TYPE:	Religious organisation	also thought to be a unique combination of a round tower and a galilee porch. Tower masonry in urgent need of
	LIST ENTRY NUMBER:	1032081	consolidation; roof to Galilee porch leaking; drainage issues.
ngland			Contact: Trudi Hughes 01223 582739
-			Contact. Trudi Flughes 01223 302/37

© Historic England



SITE NAME:	Church of St Peter, Yoxford Road, Sibton	Medieval, restored 1872. Nave, Chancel, North Aisle, West Tower, South Porch, North Vestry. Random flint a
DESIGNATION:	Listed Place of Worship grade I	stone rubble, knapped flint to lower part of Chancel; stone dressings; plain tiled roofs. Very good C15 seven-bay
CONDITION:	Poor	hammerbeam roof to Nave which has a significant deat watch beetle infestation and movement of joints. Urger
PRIORITY CATEGORY:	C (C)	investigation required. Minor Repair Grant from the Taylor
OWNER TYPE:	Religious organisation	Review Pilot was received in 2019 to help with the repair and replacement of rainwater goods. Church far drier due
LIST ENTRY NUMBER:	1283976	to these improvements. Recent work to tower.

Contact: Trudi Hughes 01223 582739

© Nicholas Warns Architects

PRIORITY CATEGORIES

Immediate risk of further rapid deterioration or loss of fabric; no А

- Immediate risk of further rapid deterioration or loss of fabric; solution agreed but not yet В implemented.
- C Slow decay; no solution agreed.
- D Slow decay; solution agreed but F not yet implemented.
 E Under repair or in fair to good repair, but no user identified; or under threat of vacancy with no obvious new user (applicable only to buildings capable of beneficial use) use).

Repair scheme in progress and (where applicable) end use or user identified; or functionally redundant buildings with new use agreed but not yet implemented.

NOTE Last year's priority category is shown in brackets (otherwise, New Entry is noted).

- CA LB LPA NP RPG SM
- Conservation Area Listed Building Local Planning Authority National Park Registered Park and Garden Scheduled Monument
- UA Unitary Authority WHS World Heritage Site

HERITAGE AT RISK 2022 / EAST OF ENGLAND / EAST SUFFOLK

SITE NAME:	Settlement site east of the Cedars, Alderton		
DESIGNATION:	Scheduled Monument	LIST ENTRY NUMBER:	1005977
CONDITION:	Extensive significant problems	TREND:	Declining
PRINCIPAL VULNERABILITY:	Arable ploughing	NEW ENTRY?:	No
OWNER TYPE:	Commercial company	CONTACT:	David Kenny 01223 582760
SITE NAME:	Two moated sites adjoining All Saints' Church, All	Saints and St. Nicho	olas, South Elmham
DESIGNATION:	Scheduled Monument, 2 LBs	LIST ENTRY NUMBER:	1017633
CONDITION:	Generally unsatisfactory with major localised problems	TREND:	Declining
PRINCIPAL VULNERABILITY:	Arable ploughing	NEW ENTRY?:	No
OWNER TYPE:	Mixed, multiple owners	CONTACT:	David Kenny 01223 582760
SITE NAME:	Martello tower at Rose Cottage, Bawdsey		
DESIGNATION:	Scheduled Monument, LB grade II	LIST ENTRY NUMBER:	1002969
CONDITION:	Generally satisfactory but with significant localised problems	TREND:	Declining
PRINCIPAL VULNERABILITY:	Coastal erosion	NEW ENTRY?:	No
OWNER TYPE:	Private	CONTACT:	Slawek Utrata 01223 582725
SITE NAME:	Settlement sites 330yds (300m) north west of Wal	nut Tree Farm, Ho	llesley
DESIGNATION:	Scheduled Monument	LIST ENTRY NUMBER:	1006002
CONDITION:	Extensive significant problems	TREND:	Declining
PRINCIPAL VULNERABILITY:	Arable ploughing	NEW ENTRY?:	No
OWNER TYPE:	Commercial company	CONTACT:	David Kenny 01223 582760
SITE NAME:	Rectilinear enclosures 1 km south west of Boyton H	Hall Farm, Hollesley	/ Boyton
DESIGNATION:	Scheduled Monument	LIST ENTRY NUMBER:	1006005
CONDITION:	Extensive significant problems	TREND:	Declining
PRINCIPAL VULNERABILITY:	Arable ploughing	NEW ENTRY?:	No
OWNER TYPE:	Commercial company	CONTACT:	David Kenny 01223 582760
SITE NAME:	Henge and associated barrow cemetery south of H	Iome Whin Farm, S	hottisham / Sutton
DESIGNATION:	Scheduled Monument	LIST ENTRY NUMBER:	1017632
CONDITION:	Extensive significant problems	TREND:	Declining
PRINCIPAL VULNERABILITY:	Arable ploughing	NEW ENTRY?:	No
OWNER TYPE:	Commercial company	CONTACT:	David Kenny 01223 582760
SITE NAME:	Bowl barrow on Waldringfield Heath, 150m south	of Heath Farm, Wa	aldringfield
DESIGNATION:	Scheduled Monument	LIST ENTRY NUMBER:	1008506
CONDITION:	Extensive significant problems	TREND:	Declining
PRINCIPAL VULNERABILITY:	Arable ploughing	NEW ENTRY?:	No
OWNER TYPE:	Private	CONTACT:	David Kenny 01223 582760

PRIORITY CATEGORIES

Immediate risk of further rapid deterioration or loss of fabric; no А

- B Immediate risk of further rapid deterioration or loss of fabric; solution agreed.
 C Slow decay; no solution agreed.

 D Slow decay; solution agreed but F not yet implemented.
 E Under repair or in fair to good repair, but no user identified; or under threat of vacancy with no obvious new user (applicable only to buildings capable of beneficial use) use).

Repair scheme in progress and (where applicable) end use or user identified; or functionally redundant buildings with new use agreed but not yet implemented.

NOTE Last year's priority category is shown in brackets (otherwise, New Entry is noted).

- CA Conservation Area LB Listed Building LPA Local Planning Authon NP National Park RPG Registered Park and 0 SM Scheduled Monumen UA Unitary Authority WHS World Heritage Site Conservation Area Listed Building Local Planning Authority National Park Registered Park and Garden Scheduled Monument

HERITAGE AT RISK 2022 / EAST OF ENGLAND / EAST SUFFOLK / THURROCK (UA)

		HOLK (UA)	
	SITE NAME:	Bawdsey Manor, Bawdsey	Elaborate gardens laid out between 1885 and 1909 for Sir
and the	DESIGNATION:	Registered Park and Garden grade II, 9 LBs	Cuthbert and Lady Quilter on advice from Alfred Parsons. The site contains numerous garden features built by James Pulham and Son in the 1890s, including an extensive
	CONDITION:	Generally satisfactory but with significant localised problems	artificial cliff garden complete with seats and alcoves. The Pulhamite features require conservation, and both gardens and park are in need of strategic management. Coastal
	VULNERABILITY:	High	erosion remains a major concern, with planned works to
	TREND:	Stable	repair sea defences. Restoration of some features will continue to come forward alongside redevelopment of the
	NEW ENTRY?:	No	site as an outdoor education centre.
) Historic England	OWNER TYPE:	Mixed, multiple owners	
	LIST ENTRY NUMBER:	1001465	Contact: Christopher Laine 020 7973 3473

SITE NAME:	Lowestoft North		
DESIGNATION:	Conservation Area, 53 LBs, RPG grade II	NEW ENTRY?:	No
CONDITION:	Very bad	TREND:	Improving
VULNERABILITY:	Medium	CONTACT:	Robert Scrimgeour (LPA) 01394 444616

```
THURROCK (UA)
```

©٢

MATE	SITE NAME:	State Cinema, George Street, Grays	The State Cinema is one of the best preserved of the 'super cinemas' of the late 1930s.constructed in 1938 by
	DESIGNATION:	Listed Building grade II*	FGM Chancellor for Frederick's Electric Theatres. The building has suffered from heritage crime and the roof,
	CONDITION:	Very bad	rainwater goods and interior are in poor condition. The reuse of the vast cinema poses complex problems. Planning
	OCCUPANCY:	Vacant/not in use	approvals were granted in 2018 for conversion to public
	PRIORITY CATEGORY:	F (F)	house. Works commenced in 2019, then stalled in 2020. Works have now recommenced and the conversion of the
P. P. Course	OWNER TYPE:	Commercial company	building is now expected to be completed by mid-2023.
1	LIST ENTRY NUMBER:	543	Contact: Sheila Stones 01223 582716

	SITE NAME:	Coalhouse Fort, Tilbury	Ruined C19 armoured casemate fort on site of earlier
	DESIGNATION:	Scheduled Monument	battery; refortified for both World Wars. Severe water ingress to casemates; barrack blocks in severe disrepair.
a collection and	CONDITION:	Very bad	The generator house has now been repaired and converted to a café. Repairs of the gatehouse barrack
	OCCUPANCY:	Part occupied/part in use	block completed in 2011 with Historic England Repair
OWNE	PRIORITY CATEGORY:	F (F)	Grants for Heritage at Risk. Subsequent site surveys, in part funded by Historic England, were completed in early 2017,
	OWNER TYPE:	Local authority	with major repairs to make the site watertight continuing in 2020 with further Historic England grant assistance.
	LIST ENTRY NUMBER:	1013943	Contact: Jess Tipper 01223 582769
istoric England			2011-10-10-10-10-10-10-10-10-10-10-10-10-

[©] Historic England

© Historic England

SITE NAME:	Crop mark complex, Orsett		
DESIGNATION:	Scheduled Monument	LIST ENTRY NUMBER:	1002134
CONDITION:	Generally unsatisfactory with major localised problems	TREND:	Declining
PRINCIPAL VULNERABILITY:	Arable ploughing	NEW ENTRY?:	No
OWNER TYPE:	Mixed, multiple owners	CONTACT:	David Kenny 01223 582760

PRIORITY CATEGORIES

Immediate risk of further rapid deterioration or loss of fabric; no А

- Immediate risk of further rapid deterioration or loss of fabric; solution agreed but not yet В implemented.
- C Slow decay; no solution agreed.

 D Slow decay; solution agreed but F not yet implemented.
 E Under repair or in fair to good repair, but no user identified; or under threat of vacancy with no obvious new user (applicable only to buildings capable of beneficial use) use).

Repair scheme in progress and (where applicable) end use or user identified; or functionally redundant buildings with new use agreed but not yet implemented.

NOTE Last year's priority category is shown in brackets (otherwise, New Entry is noted).

- CA Conservation Area LB Listed Building LPA Local Planning Authon NP National Park RPG Registered Park and 0 SM Scheduled Monumen UA Unitary Authority WHS World Heritage Site

 - Conservation Area Listed Building Local Planning Authority National Park Registered Park and Garden Scheduled Monument

HERITAGE AT RISK 2022 / EAST OF ENGLAND / THURROCK (UA)

	SITE NAME:	Belhus Park	C18 landscape park laid out for Lord Dacre by Lancelot
	DESIGNATION:	Registered Park and Garden grade II, 2 LBs	Brown between 1753 and 1763, incorporating C17 and early C18 elements with later additions by Richard Woods in 1770. The house was demolished in 1957 and the M25
	CONDITION:	Generally unsatisfactory with major localised problems	motorway cuts through the eastern park. Surviving feature including Brown's shrubbery and Woods' Long Pond are ir very poor condition. Divided amongst multiple public and
	VULNERABILITY:	High	private owners, the site supports a golf course and other
	TREND:	Declining	formal and informal recreational uses. A new Conservation Management Plan identifies priorities for restoration and
	NEW ENTRY ?:	No	will inform coordinated stewardship.
Historic England	OWNER TYPE:	Mixed, multiple owners	
	LIST ENTRY NUMBER:	1000738	Contact: Christopher Laine 020 7973 3473

SITE NAME:	East Tilbury		
DESIGNATION:	Conservation Area, 11 LBs	NEW ENTRY?:	No
CONDITION:	Very bad	TREND:	Deteriorating
VULNERABILITY:	Medium	CONTACT:	Planning Dept (LPA) 01375 652275

PRIORITY CATEGORIES

Immediate risk of further rapid deterioration or loss of fabric; no А

- Immediate risk of further rapid deterioration or loss of fabric; solution agreed but not yet В
- implemented. C Slow decay; no solution agreed.

 D Slow decay; solution agreed but F not yet implemented.
 E Under repair or in fair to good repair, but no user lidentified; or under threat of vacancy with no obvious new user (applicable only to buildings capable of beneficial use) use).

Repair scheme in progress and (where applicable) end use or user identified; or functionally redundant buildings with new use agreed but not yet implemented.

NOTE Last year's priority category is shown in brackets (otherwise, New Entry is noted).

- CA Conservation Area LB Listed Building LPA Local Planning Authon NP National Park RPG Registered Park and 0 SM Scheduled Monumen UA Unitary Authority WHS World Heritage Site Conservation Area Listed Building Local Planning Authority National Park Registered Park and Garden Scheduled Monument

This document is one in a series of regional registers produced as part of Historic England's national Heritage at Risk programme. The registers for other regions and previous Heritage at Risk publications can be found at historicengland.org.uk/advice/heritage-at-risk/ registers-and-publications/ More information about Historic England's Heritage at Risk programme can be found at historicengland.org.uk/advice/heritage-at-risk/

Heritage at Risk Published November 2022 4th Floor, Cannon Bridge House 25 Dowgate Hill London EC4R 2YA © Copyright Historic England 2022 Product code: HE0071



East of England Register 2022